

# SUBSEQUENT INITIAL STUDY/ MITIGATED NEGATIVE DECLARATION

# CITY OF ROSEVILLE

ROSEVILLE REGIONAL SPORTS COMPLEX PROJECT WRSP SCH. NO.2002082057

# JULY 2022

PREPARED FOR: City of Roseville Parks & Recreation Department 311 Vernon St. Roseville, CA 95678

PREPARED BY:

Montrose Environmental Solutions 1801 7th Street, Suite 100 Sacramento, CA 95811 (916) 447-3479 www.montrose-env.com





# SUBSEQUENT INITIAL STUDY/ MITIGATED NEGATIVE DECLARATION

# CITY OF ROSEVILLE

ROSEVILLE REGIONAL SPORTS COMPLEX PROJECT WRSP SCH. NO.2002082057

# JULY 2022

PREPARED FOR: City of Roseville Parks & Recreation Department 311 Vernon St. Roseville, CA 95678

PREPARED BY:

Montrose Environmental Solutions 1801 7th Street, Suite 100 Sacramento, CA 95811 (916) 447-3479 www.montrose-env.com





# TABLE OF CONTENTS ROSEVILLE REGIONAL SPORTS COMPLEX PROJECT

1	INTROD	DUCTION	1-1
	1.1	Project Summary/Environmental Checklist Form	1-1
	1.2	Purpose of Subsequent Initial Study	1-2
	1.3	Documents Incorporated By Reference	1-2
	1.4	Organization of the Initial Study	
	1.5	Environmental Factors Potentially Affected	1-3
	1.6	CEQA Environmental Determination (To be completed by the lead agency)	1-4
2		CT DESCRIPTION	
	2.1	Project History	
	2.2	Project Location and Setting	
	2.3	Project Description	2-6
		2.3.1 Regional Sports Complex Master Plan	
		2.3.2 Transportation and Pedestrian Improvements	
		2.3.3 Phasing and Construction	
		2.3.4 Utilities	
	2.4	Required Agency Approvals	
	2.5	City of Roseville Mitigation Ordinances, Guidelines, and Standards	2-11
3		NMENTAL ANALYSIS (CHECKLIST)	
	3.1	Evaluation of Environmental Impacts	
		3.1.1 Evaluation Terminology	
		3.1.2 Cumulative Impact Analysis	
	3.2	Aesthetics	
		3.2.1 Environmental Checklist	
		3.2.2 Setting	
		3.2.3 Discussion of Impacts	
		3.2.4 Mitigation Measures	
	3.3	Agriculture/Forestry Resources	
		3.3.1 Environmental Checklist	
		3.3.2 Setting	
		3.3.3 Discussion of Impacts	
		3.3.4 Mitigation Measures	
	3.4	Air Quality	
		3.4.1 Environmental Checklist	
		3.4.2 Setting	
		3.4.3 Discussion of Impacts	
		3.4.4 Mitigation Measures	
	3.5	Biological Resources	
		3.5.1 Environmental Checklist	
		3.5.2 Setting	
		3.5.3 Discussion of Impacts	
		3.5.4 Mitigation Measures	

3.6		Resources	
	3.6.1	Environmental Checklist	3-35
	3.6.2	Setting	3-35
	3.6.3	Discussion of Impacts	3-39
	3.6.4	Mitigation Measures	3-40
3.7	Energy.		
	3.7.1	Environmental Checklist	3-41
	3.7.2	Setting	3-41
	3.7.3	Discussion of Impacts	3-43
	3.7.4	Mitigation Measures	3-45
3.8	Geology	//Soils	
	3.8.1	Environmental Checklist	3-46
	3.8.2	Setting	3-47
	3.8.3	Discussion of Impacts	3-49
	3.8.4	Mitigation Measures	3-53
3.9	Greenho	ouse Gas Emissions	3-54
	3.9.1	Environmental Checklist	3-54
	3.9.2	Setting	3-54
	3.9.3	Discussion of Impacts	3-59
	3.9.4	Mitigation Measures	3-61
3.10	Hazards	and Hazardous Materials	3-62
	3.10.1	Environmental Checklist	3-62
	3.10.2	Setting	3-63
	3.10.3	Discussion of Impacts	3-64
	3.10.4	0	
3.11	Hydrolo	gy/Water quality	
	3.11.1	Environmental Checklist	3-68
	3.11.2	Setting	3-69
	3.11.3	Discussion of Impacts	3-72
	3.11.4	Mitigation Measures	3-74
3.12	Land Us	se/Planning	
	3.12.1	Environmental Checklist	3-75
	3.12.2	Setting	3-75
	3.12.3	Discussion of Impacts	3-76
	3.12.4	Mitigation Measures	3-77
3.13	Mineral	Resources	3-78
	3.13.1	Environmental Checklist	3-78
	3.13.2	6	
	3.13.3	Discussion of Impacts	3-78
	3.13.4		
3.14	Noise		
	3.14.1	Environmental Checklist	3-80
	3.14.2		
	3.14.3	Discussion of Impacts	3-88
	3.14.4	8	
3.15	-	on and Housing	
	3.15.1		
	3.15.2	8	
	3.15.3	1	
	3.15.4		
3.16	Public S	ervices	3-94

	3.16.1	Environmental Checklist	
	3.16.2	Setting	
	3.16.3	Discussion of Impacts	
	3.16.4	Mitigation Measures	
3.17	Recreatio	n	
	3.17.1	Environmental Checklist	
	3.17.2	Setting	
	3.17.3	Discussion of Impacts	
	3.17.4	Mitigation Measures	
3.18	Transport	tation	
	3.18.1	Environmental Checklist	
	3.18.2	Setting	
	3.18.3	Discussion of Impacts	
	3.18.4	Mitigation Measures	
3.19	Tribal Cu	ıltural Resources	
	3.19.1	Environmental Checklist	
	3.19.2	Setting	
	3.19.3	Discussion of Impacts	
	3.19.4	Mitigation Measures	
3.20	Utilities/S	Service Systems	
	3.20.1	Environmental Checklist	
	3.20.2	Setting	
	3.20.3	Discussion of Impacts	
	3.20.4	Mitigation Measures	
3.21			
	3.21.1	Environmental Checklist	
	3.21.2	Setting	
	3.21.3	Discussion of Impacts	
	3.21.4	Mitigation Measures	
3.22	Mandator	ry Finding of Significance	
LIST OF		ERS	4-1
		le – Lead Agency	
		conmental Solutions – Consultant	
		tics – Noise Consultant	
		Traffic Engineer	
		ighting – Light Engineer	
REFERE	NCES		5-1

4

5

#### LIST OF TABLES

Table 2-1. Permits and Approvals Needed for the Proposed Project	2-10
Table 3-1. National and California Ambient Air Quality Standards and Violation Criteria	3-15
Table 3-2. PCAPCD Attainment Status	3-16
Table 3-3. PCAPCD Recommended Thresholds of Significance	3-18
Table 3-4. Construction Emissions	3-19
Table 3-5. Operational Emissions	3-20
Table 3-6. PCAPCD CEQA GHG Thresholds of Significance	3-58
Table 3-7. Construction GHG Emissions	3-60
Table 3-8. Operational GHG Emissions	3-60
Table 3-9. Typical Noise Levels	3-82
Table 3-10. Summary of Existing Background Noise Measurement Data	3-83
Table 3-11. Sound Level Standards (for non-tranpsortation or fixed sound sources)	3-86
Table 3-12. Effects of Vibration on People and Buildings	3-88
Table 3-13. Construction Equipment Noise	3-89
Table 3-14. Vibration Levels for Various Construction Equipment	3-91
Table 3-15. Vehicle Trip Generation	3-104
Table 3-16. Weekday Vehicle Miles Traveled Comparison	3-114

#### LIST OF FIGURES

Figure 2-1. Regional Location	2-2
Figure 2-2. Site and Vicinity	2-3
Figure 2-3. Site Plans Over Aerial Image	2-4
Figure 2-4. Site Plan	2-5
Figure 3-1. Proposed Views of the Project Site	3-5
Figure 3-2. Habitat Types	3-29
Figure 3-3. Soil Types	3-50

#### LIST OF ATTACHMENTS

Attachment A. Concept Plans

- Attachment B: Design Plans
- Attachment C: Visual Simulations and Graphics
- Attachment D: Light Analysis

Attachment E: Air Quality and GHG Model Runs

- Attachment F: Biological Technical Memorandum
- Attachment G: Cultural Resources Letter Report (Confidential)
- Attachment H: Transportation Impact Study
- Attachment I: Environmental Noise Assessment

# **1** INTRODUCTION

# 1.1 PROJECT SUMMARY/ENVIRONMENTAL CHECKLIST FORM

Project Title:	Roseville Regional Sports Complex Project		
Lead Agency Name and Address:	City of Roseville (City) – Parks, Recreation & Libraries		
	Department		
	311 Vernon St.		
	Roseville, CA 95678		
Contact Person and Phone Number:	Terri Shirhall, Environmental Coordinator		
	(916) 774-5536, tshirhall@roseville.ca.us		
Project Location:	The Project Site is located in the northwestern portion of the		
	City of Roseville in Placer County (County). The Project Site is		
	bound by Westbrook Blvd. to the west, Pleasant Grove		
	Wastewater Treatment Plant (WWTP) to the east, and is		
	surrounded by a mixture of residential, industrial, and open		
	space.		
Project Sponsor's Name and Address:	Tara Gee, Park Planning & Development Superintendent		
	City of Roseville, Parks, Recreation & Libraries		
	316 Vernon St., Suite 400		
	Roseville, CA 95678		
General Plan Designation:	Park and Recreation (P/R) and Light Industrial (LI)		
Zoning:	Park and Recreation (PR) and Light Industrial/Special Area		
	(M1/SA)		
Description of the Project:	The Proposed Project involves construction of a regional		
	sports complex on an approximately 51-acre Project Site.		
	The Proposed Project would include 10 sports fields, a		
	universally accessible playground, parking lots, restrooms,		
	and picnic areas. A detailed description of the Proposed		
	Project is included in <b>Section 2.3</b> .		
Existing and Surrounding Land Uses:	The 51-acre Project Site partially spans across four parcels:		
	City Assessor's Parcel Numbers (APN) 496-020-034-000		
	(WRSP Parcel W-60B), 496-020-033-000 (WRSP Parcel		
	W-60A), 496-020-032-000 (WRSP Parcel W-50E), and		
	017-101-017-000. All parcels are currently undeveloped and		
	located within City limits. Lands to the north of the Project		
	Site are zoned Community Commercial (CC). Lands to the		
	west of the Project Site are zoned Low and High Density		
	Residential. Lands to the south of the Project Site are zoned		
	Light Industrial (M1). Lands to the east are zoned		
	Public/Quasi-Public (P/QP) and contain the Pleasant Grove		
	WWTP and Roseville Energy Park (REP).		

Other Public Agencies Whose Approval may be Required:	Central Valley Regional Water Quality Control Board (CVRWQCB)
Consultation with California Native American Tribes	The City sent Assembly Bill (AB) 52 consultation letters to relevant Tribes. The letter requested that the Tribes notify the City within 30 days if they would like to engage in formal consultation regarding possible significant effects that the Proposed Project may have on tribal cultural resources. The United Auburn Indian Community (UAIC) requested consultation and responded with suggested mitigation measures. Additionally, the Wilton Rancheria requested consultation, but did not reply to subsequent communication. Therefore, the requirements of Public Resources Code (PRC) § 21080.3.1 have been satisfied. Refer to the discussion in <b>Section 3.19</b> regarding outreach to Native American Tribes identified by the Native American Heritage Commission (NAHC).

# 1.2 PURPOSE OF SUBSEQUENT INITIAL STUDY

This Draft Initial Study (IS) was prepared pursuant to California Environmental Quality Act (CEQA) Guidelines § 15162. The purpose of CEQA is to ensure informed governmental decisions by identifying ways to avoid or reduce environmental damage through feasible mitigation or project alternatives and to provide public disclosure (CEQA *Guidelines* § 15002 [a][1]-[4]). The City is the Lead Agency for review of the Proposed Project under CEQA. As the Lead Agency, the City determined that a Subsequent IS is the appropriate CEQA document to address potential environmental impacts from the Proposed Project. Pursuant to CEQA *Guidelines* § 15162(b), the Lead Agency may prepare a Subsequent IS if changes to a project or its circumstances occur or new information becomes available. Pursuant to CEQA Guidelines § 15162(a), a Subsequent IS has been prepared because the Proposed Project does not include substantial changes that would require major revisions of the previous West Roseville Specific Plan Environmental Impact Report (WRSP EIR) and no significant and unavoidable effects previously examined would be substantially more severe than shown in the previous EIR.

# 1.3 DOCUMENTS INCORPORATED BY REFERENCE

The City's General Plan 2035 (General Plan) was adopted by the City Council on August 5, 2020, along with the certified Final General Plan EIR. The General Plan EIR was prepared in compliance with the CEQA of 1970 (PRC § 21000 et seq.) and the CEQA *Guidelines* (California Code of Regulations [CCR], Title 14, § 15000 et seq.). The General Plan EIR analyzed full implementation of the General Plan and identified measures to mitigate the significant adverse project and cumulative impacts associated with the General Plan. The West Roseville Specific Plan (WRSP) was adopted in February 2004. A Final EIR for the WRSP was published in January 2004. Pursuant to CEQA *Guidelines* § 15150(a), the General Plan, WRSP, and corresponding EIRs, inclusive of all subsequent CEQA analyses and documentation, are incorporated by reference. The impact discussions for each section of this Subsequent IS are in part

based on information in these documents. All documents are online at www.roseville.ca.us/Planning and at the City of Roseville, 311 Vernon Street, Roseville, CA 95678.

# 1.4 ORGANIZATION OF THE INITIAL STUDY

This document is organized into the following sections:

**Section 1.0. Introduction:** Describes the purpose, contents, and organization of the document and provides a project summary. Includes the significance determination, which identifies the determination of whether impacts associated with development of the Proposed Project are significant, and what, if any, additional environmental documentation may be required.

Section 2.0. Project Description: Includes a detailed description of the Proposed Project.

**Section 3.0. Environmental Impact Analysis:** Contains the Environmental Checklist from CEQA *Guidelines* Appendix G with a discussion of potential environmental effects associated with the Proposed Project. Mitigation measures, if necessary, are noted following each impact discussion.

Section 4.0. List of Preparers

Section 5.0. References

Attachments. Contains information to supplement sections within the Subsequent IS.

# 1.5 ENVIRONMENTAL FACTORS POTENTIALLY AFFECTED

The environmental factors checked below would be potentially affected by the Proposed Project, involving at least one impact requiring mitigation to bring the impact to a less-than-significant level. Impacts to these resources are evaluated using the checklist included in **Section 3.0**. The Proposed Project was determined to have a less-than-significant impact or no impact without mitigation on unchecked resource areas.

□ Aesthetics	Agriculture and Forest Resources	☑ Air Quality
	Resources	
Biological Resources	Cultural Resources	Energy
Geology and Soils	Greenhouse Gas Emissions	Hazards and Hazardous
		Materials
Hydrology and Water Qual	ty 🛛 Land Use and Planning	Mineral Resources
	Population and Housing	Public Services
Recreation	Transportation	It Tribal Cultural Resources
Utilities and Service System	ns 🗆 Wildfire	Mandatory Findings of
		Significance

1-3

# 1.6 CEQA ENVIRONMENTAL DETERMINATION (TO BE COMPLETED BY THE LEAD AGENCY)

On the basis of this initial evaluation:

- I find that the proposed project COULD NOT have a significant effect on the environment, and a NEGATIVE DECLARATION will be prepared.
- I find that although the proposed project could have a significant effect on the environment, there will not be a significant effect in this case because revisions in the project have been made by or agreed to by the project proponent. A MITIGATED NEGATIVE DECLARATION will be prepared.
- I find that the proposed project MAY have a significant effect on the environment, and an ENVIRONMENTAL IMPACT REPORT is required.
- I find that the proposed project MAY have a "potentially significant impact" or "potentially significant unless mitigated" impact on the environment, but at least one effect 1) has been adequately analyzed in an earlier document pursuant to applicable legal standards, and 2) has been addressed by mitigation measures based on the earlier analysis as described on attached sheets. An ENVIRONMENTAL IMPACT REPORT is required, but it must analyze only the effects that remain to be addressed.
- I find that although the proposed project could have a significant effect on the environment, because all potentially significant effects (a) have been analyzed adequately in an earlier ENVIRONMENTAL IMPACT REPORT or NEGATIVE DECLARATION pursuant to applicable standards, and (b) have been avoided or mitigated pursuant to that earlier ENVIRONMENTAL IMPACT REPORT or NEGATIVE DECLARATION, including revisions or mitigation measures that are imposed upon the proposed project, nothing further is required.

120.

Signature

<u>Terri Shirhall, Environmental Coordinator</u> Printed Name

7.1.22, Date

City of Roseville Lead Agency

# **2 PROJECT DESCRIPTION**

# 2.1 PROJECT HISTORY

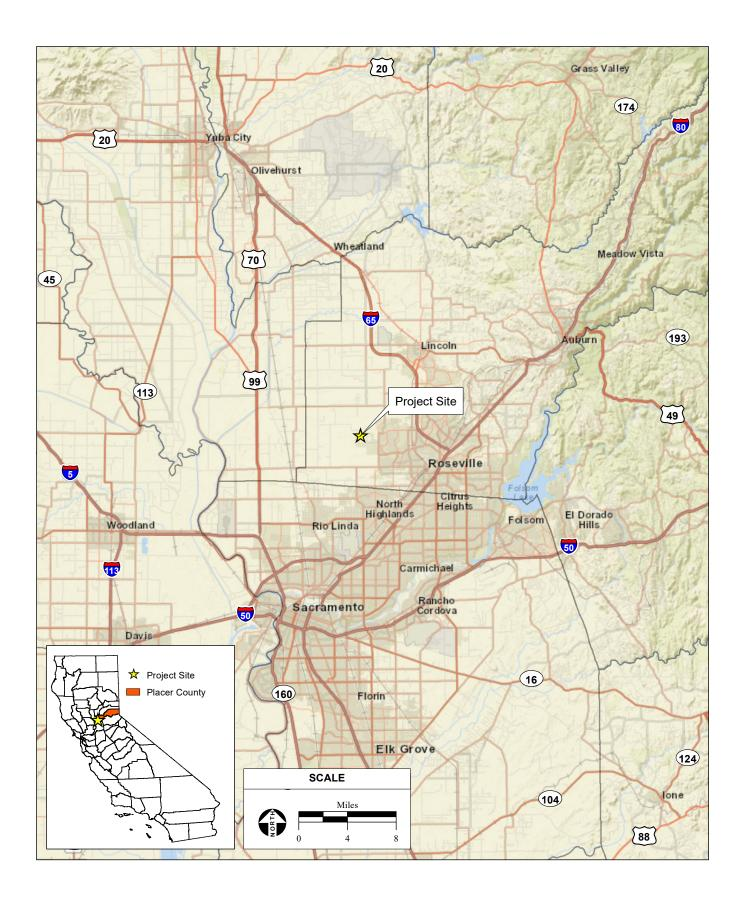
The WRSP includes 3,162 acres west of Fiddyment Road, generally north of Pleasant Grove Blvd. The plan was adopted in February 2004. A Final EIR for the WRSP was certified February 14, 2004 (State Clearinghouse No. 2002082057). Chapter 8 of the WRSP, Public Services Plan, included the planned development of a Regional Sports Park containing 10 soccer fields, baseball fields, a lighted soccer/football stadium, tennis courts, softball fields, concession area with restrooms, outdoor seating, and parking lots (refer to page 8-8 and Figure 8-4 of the WRSP). This Regional Sports Park was proposed to be located on WRSP Parcels F-55 and F-56, on the corner of Blue Oaks Blvd. and Hayden Parkway, adjacent to a high school site. The WRSP EIR analyzed potential impacts of this Regional Sports Park.

Since approval of the WRSP and WRSP EIR, the proposed location of the Regional Sports Park (currently referred to as the Roseville Regional Sports Complex [Complex]) has changed, which this Subsequent IS evaluates (Proposed Project). The location of the Complex has been relocated approximately 0.6 miles southwest of the original proposed location to WRSP Parcels W-60A, W-60B, W-50E, and City parcel 017-101-017-000. APN 017-101-017-000 is not within the WRSP area; therefore, 2.96 acres of the total 51-acre Project Site lies outside of the WRSP boundaries. Additionally, the site plan arrangement has been modified to include 10 sports fields, a universally accessible playground, parking lots, restrooms, and picnic areas. Overall, the Proposed Project is a less intensive use than originally proposed and represents a smaller Project Site (approximately 51 acres rather than 75.15 acres). The revised site plan is depicted on **Figures 2-3** and **2-4** and detailed engineered site and design plans are included in **Attachments A** and **B**.

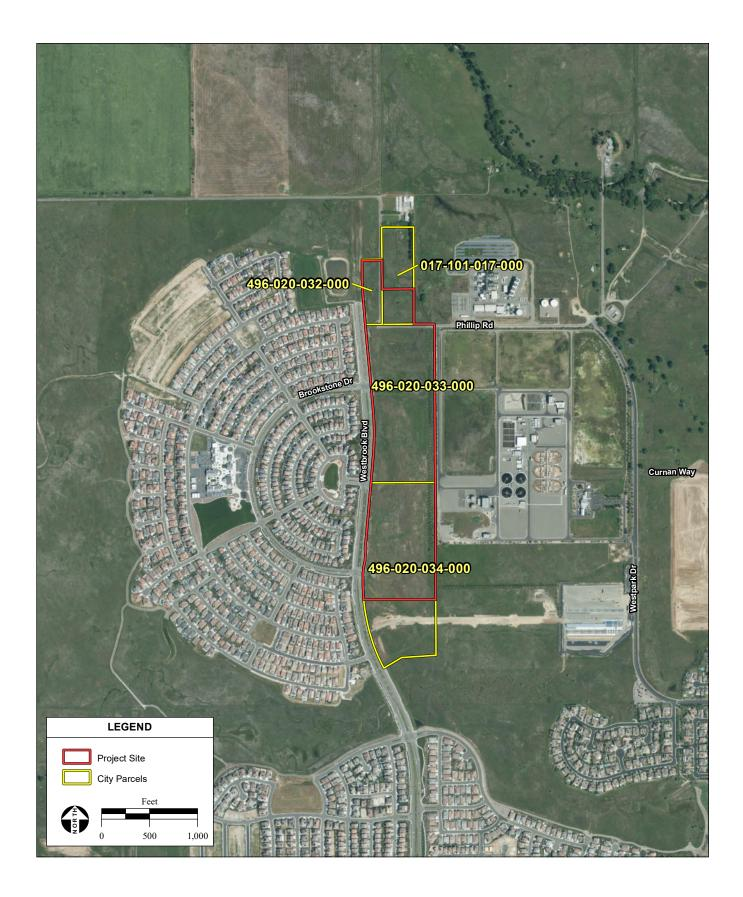
In April 2020, the City approved an addendum to the 2004 WRSP EIR to develop a 6-field sports complex on WRSP Parcel W-60A. The City now proposes to acquire adjacent Parcel W-60B within the WRSP Area and expand the proposed Complex. Although environmental review has been completed for a portion of the Proposed Project (6 of the 10 fields), this Subsequent IS evaluates the entire project (full buildout of 10 fields and all related accessories) to accurately disclose, assess, and mitigate potential environmental impacts of the Proposed Project.

# 2.2 PROJECT LOCATION AND SETTING

The Project Site is located in the northwestern portion of the City in Placer County, California. The Project Site is bound by Westbrook Blvd. to the west, Pleasant Grove WWTP to the east, and is surrounded by a mixture of residential, industrial, and open space (**Figures 2-1** and **2-2**). The 51-acre Project Site partially spans across four parcels: City APNs 496-020-034-000 (WRSP Parcel W-60B), 496-020-033-000 (WRSP Parcel W-60A), 496-020-032-000 (WRSP Parcel W-50E), 017-101-017-000. Three of the four parcels are located within the WRSP land use plan. The Project Site includes all of APN 496-020-033-000 (25.20 acres—zoned Park and Recreation (PR)), the majority of APN 496-020-032-000 (3.0 acres—zoned PR), the southern portion of APN 017-101-017-000 (2.7 acres—

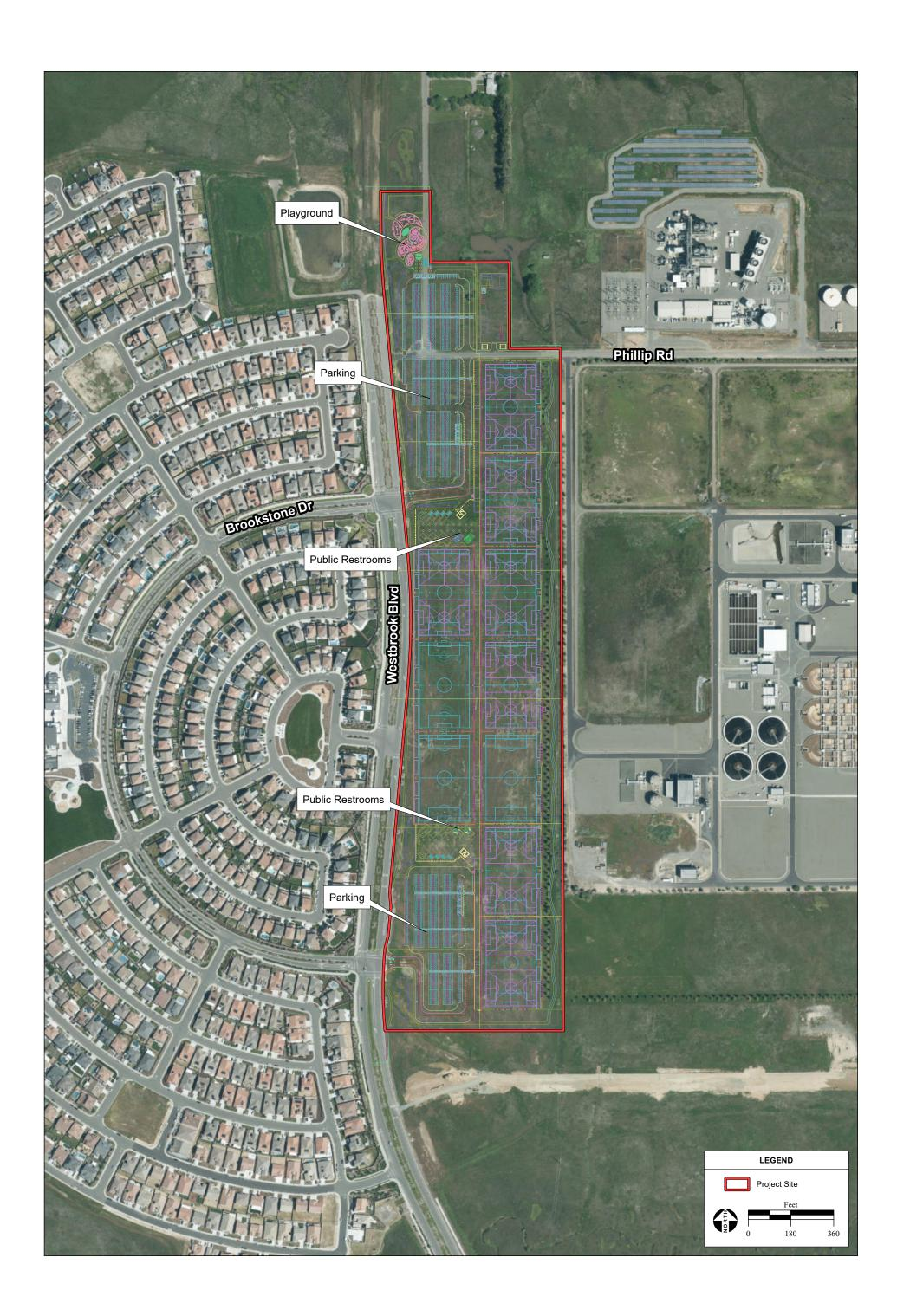


- Roseville Regional Sports Complex Project Subsequent IS/MND / 221578



SOURCE: Placer County parcel data; City of Roseville aerial photograph, 4/22/2019; Montrose Environmental, 6/20/2022 - Roseville Regional Sports Complex Project Subsequent IS/MND / 221578 🔳

**Figure 2-2** Site and Vicinity



SOURCE: Verde Design, 6/6/2022; City of Roseville aerial photograph, 4/22/2019; Montrose Environmental, 6/14/2022

– Roseville Regional Sports Complex Project Subsequent IS/MND / 221578

**Figure 2-3** Site Plans Over Aerial Image



#### LEGEND

- () FIELDS: 70 YARDS × 120 YARDS (SEE ENLARGEMENT) 20' SPECTATOR SIDE BUFFER 22.5' PLAYER SIDE BUFFER 15' ENDS OF FIELD BUFFER
- (2) NORTH PARKING LOT 594 PARKING STALLS
- 3 RESTROOMS AT PLAZA
- (4) CONCESSIONS BUILDING
- 5 PICNIC SHADE STRUCTURES (20' X50')
- 6 TEMPORARY NETTING
- ALL ACCESSIBLE PLAY AREA (1 ACRE)
- PARK STORAGE/MAINTENANCE EQUIPMENT
- EXISTING OVERHEAD POWER LINE TO BE REMOVED AND RELOCATED
- (1) FUTURE PHASE 1 SOLAR SHADE STRUCTURES -NORTH PARKING LOT (77,760 SQ. FT.) 135' X 40' = 30 PARKING STALLS (10 TOTAL) 108' X 40' = 24 PARKING STALLS (3 TOTAL) 90' X 40' = 20 PARKING STALLS (3 TOTAL)
- (1) BIOREMEDIATION = 25,926 SQUARE FEET
- 12 U10 & U12 COMBINED YOUTH SOCCER STRIPING (45 YDS X 65 YDS)
- 2
- 3 RESTROOM AT PLAYGROUND
- PLAYGROUND SHADE STRUCTURE (1-21'X' 38')
- (15) EXISTING PUBLIC BUS STOP
- 16 PIPE GATE
- 17 BUS DROP OFF



- 18 FOOD TRUCK PARKING
- 16' TALL CHAIN LINK FENCE
- (20) 6' TALL CHAIN LINK FENCE AROUND MAINTENANCE YARD
- (2) 42" TALL CHAIN LINK FENCE
- (22) 8' TALL OMEGA II FENCE WITH 22' NETTING
- (23) 10'X10' POP-UP TENT WITH SCORER'S TABLE
- 24 SPORTS LIGHTING
- (25) SHADE STRUCTURES PROMENADE
- 26 SOCCER GOAL
- 27 PLAYER'S AREA
- (28) WARM-UP AREA
- 29 PARK ENTRY SIGN ON FENCE
- 30 PEDESTRIAN CROSSING
- 3) SOUTH PARKING LOT 361 PARKING STALLS
- FUTURE PHASE 2 SOLAR SHADE STRUCTURES -SOUTH PARKING LOT (51,120 SQ. FT.)
   144' X 40' = 32 PARKING STALLS (3 TOTAL)
   135' X 40' = 24 PARKING STALLS (2 TOTAL)
   72' X 40' = 18 PARKING STALLS (8 TOTAL)

#### ADD ALTERNATE 1:

FIELDS 2 & 9 4 CANTILEVER SHADE STRUCTURES AT FIELDS SOUTH PLAZA AREA 186 PARKING STALLS- SOUTH

#### FUTURE PHASE:

FIELDS 1 &10 4 CANTILEVER SHADE STRUCTURES AT FIELDS MAINTENANCE ROAD/PERIMETER WALKWAY 175 PARKING STALLS - SOUTH



Roseville Regional Sports Complex Project Subsequent IS/MND / 221578 
Figure 2-4
Site Plan

zoned PR), and the northern portion of APN 496-020-034-000 (20.1 acres—zoned Light Industrial/Special Area).

All parcels are currently undeveloped and located within City limits. An aerial photograph of the Project Site is provided in **Figure 2-3**. Surrounding land uses are comprised of residential, industrial, commercial, and public uses. Lands to the north of the Project Site are zoned Community Commercial (CC). Lands to the west of the Project Site are zoned Low and High Density Residential. Lands to the south of the Project Site are zoned Light Industrial (M1). Lands to the east are zoned Public/Quasi-Public (P/QP) and contain the Pleasant Grove WWTP and REP. Regional access to the Project Site is provided by Interstate 80 (I-80). Vehicular access to the Project Site is provided via Westbrook Blvd. An existing power line easement exists along the eastern border of the Project Site and runs from north to south. The Project Site is vacant and relatively flat, with elevations ranging from approximately 90 feet to 100 feet above mean sea level (amsl).

# 2.3 **PROJECT DESCRIPTION**

# 2.3.1 REGIONAL SPORTS COMPLEX MASTER PLAN

The Proposed Project would include construction of a total of 10 sports fields (artificial turf), a universally accessible playground, parking lots, restrooms, and picnic areas. The proposed site plan is shown in **Figure 2-4**, with detailed engineering and design plans found in **Attachment B**. Renderings of Proposed Project elements, including views of the Project Site, conceptual playground plans, and signage, are included in **Attachment C**. An 8-foot chain link fence would surround each sports field. Fencing along Westbrook Blvd. would be decorative and include a 22-foot high netting above the fence to catch stray soccer balls. Trees would be planted along the northern, western, and southern Project Site boundaries to provide screening and to improve aesthetics of the Project Site. Refer to **Figure 3-1** and **Attachment C** for a rendering of the view of the Proposed Project from Westbrook Blvd., including fencing and landscaping. The Proposed Project would be constructed in two phases, with initial construction of 6 to 8 fields (Phase 1) and the remaining 2 to 4 when funding is available (Phase 2). This Subsequent Initial Study analyzes all potential impacts from full buildout of the Proposed Project.

# Parking and Public Transport

The Proposed Project includes two parking lots (North Lot and South Lot) and provides a total of 955 parking stalls, 594 stalls in the North Lot (12 of which are accessible stalls) and 361 stalls in the South Lot (9 of which are accessible stalls). Parking was designed to accommodate a maximum potential of 95 people per field, which is higher than the anticipated maximum potential of 75 people per field. A designated bus drop-off area is proposed on the southern portion of the Project Site at the southern end of the South Lot. Food trucks are expected to be present at tournaments or larger events and would park within the North and South Lots. A public bus stop location is located on the southwest end of the Project Site along Westbrook Blvd. A bus pullout area and bus shelter pad currently exist.

# Lighting

The Proposed Project would install 37 poles for stadium lighting along the 10 soccer fields; each pole would be 70 feet tall and designed for downcast lighting. A light analysis is included in **Attachment D**. Additionally, lighting would be installed in the parking lots and on accessory buildings such as restrooms and food stalls.

# Landscaping

Landscaping is proposed throughout the Project Site and would be irrigated with recycled water. Trees would be planted along the northern, western, and southern Project Site boundaries (refer to **Figure 3-1** for a rendering of the Project Site as viewed from Westbrook Blvd.). A Planting Plan, which depicts the location and type of landscaping is included on Sheet L9.1 of **Attachment B.** A row of existing redwood and fir trees line the eastern border of the Project Site, partially providing a visual barrier of the Pleasant Grove WWTP. A walking path would be constructed through these trees on the eastern border of the Project Site.

# **On-Site Operations**

The sports fields would serve local sports groups, as well as facilitate regional tournaments. Fields would be rented out individually; some rentals would be recurring reservations, while others would be reserved for tournaments and events. At maximum capacity during general field use, it is anticipated that up to 50 visitors would occur per field, with a maximum visitor potential of 500 people when all 10 fields are in use. For special tournaments, it is anticipated that up to 75 visitors would occur per field, with a maximum visitor potential of 500 people when all 10 fields are in use. For special tournaments, it is anticipated that up to 75 visitors would occur per field, with a maximum visitor potential of 750 people when all 10 fields are in use. Approximately 15 tournaments would occur per year between November through March and holiday weekends (Friday through Sunday only); an additional 5 tournaments would occur up to 3 nights per week. The majority of use is anticipated to occur Monday through Thursday and Saturdays. Use on Fridays would be minimal (potentially up to 35 visitors).

During weekdays, the Project Site would be used for practices that run from 3:00 p.m. to 10:00 p.m. It is anticipated that the Complex would operate with three, 1.5-hour practice timeslots beginning at 4:30 p.m., 6:00 p.m., and 7:30 p.m. During weekends, games would run from 8:00 a.m. to 10:00 p.m. The Proposed Project would require up to eight employees—one sports supervisor, one recreation leader, two maintenance workers, and four seasonal part-time employees.

# 2.3.2 **TRANSPORTATION AND PEDESTRIAN IMPROVEMENTS**

The Proposed Project would include the following modifications to both the northerly and southerly Westbrook Blvd./Brookstone Drive intersections:

- Construction of a new east leg. The westbound approach would include two lanes—a shared through-left lane and a right-turn lane.
- Construction of a northbound right-turn pocket with a storage length of approximately 220 feet.

The Proposed Project does not propose to modify the existing all-way stop sign-control or marked crosswalks at either the northerly or southerly Westbrook Blvd./Brookstone Drive intersection. The Proposed Project would construct new sidewalks along the Westbrook Blvd. Project Site frontage, as well as a new north-south pedestrian path through the center of the Project Site. The Project Site would occupy a portion of the existing Phillip Road alignment. With implementation of the Proposed Project, the east-west segment of Phillip Road would have a new westerly terminus at the Project Site's northerly parking lot (i.e., this segment of Phillip Road would extend between Westpark Drive and the Project Site). The north-south segment of Phillip Road would not provide access to the Project Site.

# 2.3.3 PHASING AND CONSTRUCTION

The Proposed Project is anticipated to be built in two phases. Phase 1 is anticipated to include the construction of 6 to 8 of the 10 fields, between 594 to 769 parking stalls, approximately 77,760 square feet (sf) of rooftop solar panels within the North Lot, and associated facilities such as restrooms and playground. Construction of Phase 1 of the Proposed Project is anticipated to begin in Spring 2023 and complete in Fall 2024. Phase 2 is anticipated to include the addition of the remaining 2 to 4 fields, remaining parking stalls (approximately 361 to 186 stalls), and approximately 51,120 sf of solar panels within the South Lot. Construction of Phase 2 is dependent on available funding; construction is anticipated to occur within five years of completion of Phase 1.

Construction activities would include site grading, excavation, and trenching for installation of utilities, installation of artificial turf and playground, and construction of structures. Overhead electrical lines currently exist on the Project Site. The East/West trending overhead lines would be relocated underground. The North/South trending overhead lines would remain as is. Grading Plans and an Erosion and Sediment Control Plan were developed for the Proposed Project and are included as Sheet L4.1 and Sheet L2.1 of **Attachment B**, respectively. Grading of Project Site soils is anticipated to include 41,636 cubic yards (cy) of cut material and 41,458 cy of fill material, for a total net cut of 178 cy. Approximately 2,110 cy of asphalt, 2,052 cy of concrete, 5,984 cy of aggregate base, 7,375 cy of turn permeable base, and 34 cy of playground surfacing would be required. Equipment associated with construction activities is anticipated to include dozers, tractors/loaders/backhoes, cranes, forklifts, welders, pavers and paver equipment, rollers, and air compressors. A detailed breakdown of the estimated equipment use type, hours used, horsepower, and load factors are provided in the California Emissions Estimator Model (CalEEMod) report listed in **Attachment E**.

The Proposed Project would require the removal 24 trees. This includes a stand of living interior live oaks composed of 9 small-diameter oaks estimated as not exceeding a 10-inch diameter at breast height (DBH) for an individual stem. These nine trees would be removed to accommodate the North Lot component of the Proposed Project and are located northeast of the intersection of Westbrook Blvd. and Phillip Drive. Additionally, the Proposed Project would remove six redwood and fir trees on the eastern border of the Project Site to accommodate the north-south foot path component of the Proposed Project. These trees were previously installed for landscaping and sightline screen purposes to block views of the WWTP and transmission powerlines located to the east of the Project Site. Lastly, nine cottonwoods located mid-field of the Project Site southeast of the northern terminus of Brookstone Drive would be removed. Removal of trees on the Project Site as part of the Proposed Project would be mitigated as required by the City of Roseville Tree Preservation Ordinance (Roseville Municipal Code §19.66.030).

Construction entrances would be located on the western edge of the Project Site boundary at Brookstone Drive and Durango Way. Construction is not expected to interfere with traffic along Westbrook Blvd. or result in extended lane closures. Staging of construction materials is expected to be located in the northeast section of the Project Site within the Project Site boundary (refer to Sheet L2.1 of **Attachment B**).

Construction would occur Monday through Friday between the hours of 7:00 a.m. and 3:00 p.m. Up to 12 construction workers are expected to be onsite at a time.

# 2.3.4 UTILITIES

# Water Supply

Water supply services for the Proposed Project would be supplied by the City of Roseville Department of Environmental Utilities and would be necessary for restrooms, water fountains, and misting devices. Recycled water would be utilized for landscaping. Existing municipal water lines exist in the vicinity of the Project Site along Westbrook Blvd. in a north-south direction (24-inch) and along Durango Way (6-inch), and Brookstone Drive at two locations north (6-inch) and south (8-inch) of Durango Way in an east-west direction. Two main points of connection would be utilized, which are able to provide a max flow rate of 27 gallons per minute (GPM) and 90 GPM. The Proposed Project would tie into existing water and recycled water utility lines. The annual water demand for the Proposed Project is anticipated to be approximately 48,360,457 gallons per year. The City's Environmental Utilities Department – Engineering Division has confirmed that adequate water supplies exist to serve the demands of the Proposed Project (Hanson, 2022).

## Wastewater Treatment

Wastewater services for the Proposed Project would be provided by the City of Roseville Department of Environmental Utilities and would be required to serve up to four proposed restrooms. An existing 8-inch sewer line is located on the western edge of the Project Site, and a 24-inch sewer line is located on the northern and southern edges of the Project Site. Wastewater would be processed at the Pleasant Grove WWTP, which is located directly to the east of the Project Site. The annual wastewater demand for the Proposed Project is anticipated to be no more than the estimated water demand for the Proposed Project: 48,360,457 gallons per year. The City's Environmental Utilities Department – Engineering Division has confirmed that existing wastewater facilities have sufficient capacity to serve the Proposed Project (Hanson, 2022).

## Stormwater

Approximately 25,926 sf of bioremediation (bioswales) planted with filtering vegetation would be implemented throughout the Project Site, as seen on **Figure 2-4**. A Drainage and Utility Plan, which depicts the location of stormwater connections and bioremediation areas is included in Sheet L5.1 of

**Attachment B.** Stormwater infrastructure currently exists in the vicinity of the Project Site along Westbrook Blvd. with pipe diameters varying between 12 and 36 inches.

## **Electric and Solar Energy**

Energy for the Proposed Project would be provided by Roseville Electric. Energy would be required for powering the stadium lighting, parking lot lighting, accessory structure lighting, security systems, and electrical vehicle (EV) charging stations (approximately 191 EV charging stations). The estimated maximum energy load calculations for the Proposed Project are approximately 2,480 kilowatts (kw) of energy (i.e., utilization of all 10 sports fields and all EV charging stations). Refer to Sheet E0.1 of **Attachment B** for Electrical Plans. The location of proposed solar panels is included within **Attachment A**. Solar panels would be constructed on the roofs of shade structures within the parking lots. During Phase 1, approximately 77,760 sf of solar panels would be installed within the North Lot, with additional solar installed in Phase 2 within the South Lot (approximately 51,120 sf of solar panels). Solar energy would not power the Proposed Project; however, the solar energy would be placed back into the Roseville Electric grid.

# 2.4 REQUIRED AGENCY APPROVALS

In accordance with CEQA Guidelines §§ 15050 and 15367, the City is the 'Lead Agency' for the Proposed Project, which is defined as the "public agency which has the principal responsibility for carrying out or disapproving a project."

Required permits and approvals are shown in **Table 2-1**. Local approvals required to construct and operate the Proposed Project include adoption of the Mitigated Negative Declaration (MND) and Mitigation Monitoring and Reporting Plan by the City Council and approval of the plans and specifications as well as the construction contract for the Proposed Project. In addition, the proposed construction activities would trigger Section 402 of the Clean Water Act (CWA), which requires coverage under the National Pollutant Discharge Elimination System Permit (NPDES) from the State Water Resources Control Board (SWRCB). This coverage would require development and implementation of a Stormwater Pollution Prevention Plan (SWPPP). No other State or federal approvals are required for the Proposed Project.

AGENCY	PERMIT/APPROVAL		
City of Roseville	Adoption of the Mitigated Negative Declaration		
City of Roseville	Approval of the Mitigation Monitoring and Reporting Plan		
City of Roseville	Approval of Plans and Specifications and Construction Contract		
City of Roseville	City required permits (such as grading permit).		
State Water Resources Control Board/Central Valley Regional Water Quality Control Board	Clean Water Act Section 402 coverage under the National Pollutant Discharge Elimination System permit for Discharges of Stormwater Runoff associated with Construction Activity (Construction General Permit).		

#### TABLE 2-1. PERMITS AND APPROVALS NEEDED FOR THE PROPOSED PROJECT

# 2.5 CITY OF ROSEVILLE MITIGATION ORDINANCES, GUIDELINES, AND STANDARDS

CEQA Guidelines allow the use of previously adopted development policies or standards as mitigation for the environmental effects of future projects, when the standards have been adopted by the City with findings, based on substantial evidence, that the policies or standards will substantially mitigate environmental effects, unless substantial new information shows that the policies or standards will not substantially mitigate the effects (§15183[f]). In January 2021 the City of Roseville adopted Findings of Fact under Resolution 21-018, applicable to the following regulations and ordinances, which include standards and policies that are uniformly applied throughout the City and will substantially mitigate specified environmental effects of future projects. These policies and standards apply to approved projects and serve to reduce potential impacts to a less than significant level as discussed in the initial study checklist. As part of the Proposed Project, the City will implement the following regulations and ordinances to reduce potential environmental impacts associated with the Proposed Project.

- Noise Regulation (Roseville Municipal Code Ch.9.24).
- Urban Stormwater Quality Management and Discharge Control Ordinance (Roseville Municipal Code Ch.14.20).
- Stormwater Quality Design Manual (Resolution 07-432).
- City of Roseville Design and Construction Standards (Resolution 07-137).
- Community Design Guidelines (Resolution 95-347).
- Tree Preservation Ordinance (RMC Ch.19.66)
- Internal Guidance for Management of Tribal Cultural Resources and Consultation (Tribal Consultation Policy) (Resolution 20-294)
- West Roseville Specific Plan and Design Guidelines (Resolution 04-40)

# 3 ENVIRONMENTAL ANALYSIS (CHECKLIST)

# 3.1 EVALUATION OF ENVIRONMENTAL IMPACTS

Pursuant to CEQA *Guidelines* § 15063, an IS should provide the lead agency with sufficient information to determine whether to prepare an EIR or negative declaration for a proposed project. The CEQA *Guidelines* state that an IS may identify environmental impacts by use of a checklist, matrix, or other method, provided that conclusions are briefly explained and supported by relevant evidence.

If it is determined that a particular physical impact to the environment could occur, then the Subsequent IS checklist must indicate whether the impact is a New Significant Impact, Substantially More Severe Significant Impact, or Less-Than-Significant Impact with Additional Mitigation, compared to the original EIR analysis. Findings of No New Impact for issues that can be demonstrated not to apply to a proposed project do not require further discussion. CEQA *Guidelines* § 15162 provides guidance regarding evaluation of environmental impacts for a Subsequent Negative Declaration.

# 3.1.1 EVALUATION TERMINOLOGY

The following sections contain the environmental checklist form presented in Appendix G of the CEQA *Guidelines*. The checklist form is used to describe the impacts of a proposed project. For this checklist, the following designations are used:

- New Significant Impact: An impact not previously evaluated in the WRSP EIR that could be significant, and for which no mitigation has been identified. If any potentially significant impacts are identified and no mitigation is available to reduce the impact to a less-than-significant level, an EIR must be prepared.
- Substantially More Severe Significant Impact: An impact previously evaluated in the WRSP EIR, determined to be substantially more severe than shown in the previous EIR. If no mitigation is available to reduce the impact to a less-than-significant level, an EIR must be prepared.
- Less-than-Significant Impact with Additional Mitigation: A new impact associated with the Proposed Project that would be reduced to a less-than-significant level by adding additional mitigation that was not identified in the WRSP EIR.
- **No New Impact:** The Proposed Project would not result in a new potentially significant impact that was not already analyzed in the WRSP EIR.

# 3.1.2 CUMULATIVE IMPACT ANALYSIS

In addition to growth associated with the build-out projections in the General Plan and WRSP, the projects described below were considered in determining whether the impacts of the Proposed Project would be cumulatively considerable in accordance with CEQA *Guidelines* § 15064(h).

- Roseville Industrial Park: The project request, located at 6382 Phillip Road, is for a General Plan Amendment, Rezone, Major Project Permit, Parcel Map, Tree Permit, and Development Agreement to allow the development of an industrial park with a range of industrial uses, including light manufacturing, warehousing, and distribution uses (totaling up to 2,430,000 sf), a potential electrical substation, and associated site improvements. The project would include up to 15 buildings, ranging in size from 80,000 sf to 300,500 sf.
- West Roseville Marketplace: The project includes a request for a Design Review Permit, Conditional Use Permit, and a Tentative Parcel Map for an 8.80-acre commercial center located on the northeast corner of Pleasant Grove Blvd. and Fiddyment Road. The project would include a major tenant (i.e., Safeway), several shops, one free-standing building with a gas station, and a free-standing drive-through building. The project includes a major building totaling approximately 55,592 sf, inline shops totaling 13,950 sf, a free-standing drive-through pad totaling 5,500 sf, and a gas station with 8 pumps and an 830 sf free-standing kiosk.
- Winding Creek Apartments: The project, located at 3338 Blue Oaks Blvd., is a request for a Design Review Permit to allow the construction of 216 multi-family residential units on an 8.6-acre High Density Residential parcel, with associated parking, lighting, and landscaping. The project consists of 9, 24 plex 3-story garden style walkup buildings with two different building types and an approximate 5,300 sf single story clubhouse building. The clubhouse consists of leasing offices, a game room, and a gathering room as well as a fitness room with outdoor yoga area. Other site amenities include a pool with covered outdoor seating and cabana area with barbecue grills.
- WRSP PCL W-16 Multifamily Project: The project, located at 3200 Pleasant Grove Blvd., is a request for a Design Review Permit to allow the construction of 223 multi-family residential units on a 12.16-acre High Density Residential parcel, with associated parking, lighting, and landscaping. The project consists of 4, 12-unit buildings; 12, 10-unit buildings, and 2, 9-unit buildings, as well as a building with a ground-floor community clubhouse and 25 residential units. The clubhouse consists of leasing offices, fitness studios, and a community lounge area as well as other features. Other site amenities include a pool with covered outdoor seating and cabana area with barbecue grills.
- Infrastructure: There is a reasonable likelihood that infrastructure expansion and updates may
  occur within the City. These projects typically include work within previously developed or
  disturbed habitat, roadways, and utility right of ways.

# 3.2 **AESTHETICS**

## 3.2.1 ENVIRONMENTAL CHECKLIST

AESTHETICS	New Significant Impact	Substantially More Severe Significant Impact	Less-than- Significant Impact with Additional Mitigation	No New Impact
Except as provided in PRC § 21099, would the project:				
a) Have a substantial adverse effect on a scenic vista?				$\boxtimes$
b) Substantially damage scenic resources, including, but not limited to, trees, rock outcroppings, and historic buildings within a state scenic highway?				
c) In nonurbanized areas, substantially degrade the existing visual character or quality of public views of the site and its surroundings? (Public views are those that are experienced from publicly accessible vantage point). If the project is in an urbanized area, would the project conflict with applicable zoning and other regulations governing scenic quality?				
d) Create a new source of substantial light or glare that would adversely affect day or nighttime views in the area?				

# 3.2.2 **Setting**

#### **Regulatory Setting**

#### California Scenic Highway Program

The California Scenic Highway Program, administered by the California Department of Transportation (Caltrans), intends to preserve and protect scenic highway corridors from change that would diminish the aesthetic value of lands adjacent to scenic highways. The State Scenic Highway System includes a list of highways that are either eligible for designation as scenic highways or have been designated. Cities and counties can nominate eligible scenic highways for official designation by identifying and defining the scenic corridor of the highway. The municipality must also adopt ordinances to preserve the scenic quality of the corridor or document such regulations that already exist in various portions of local codes.

#### City of Roseville General Plan

#### Land Use Element

Applicable City General Plan goals, policies, and objectives include:

 Policy LU7.9: Control artificial lighting to avoid spill-over lighting onto adjacent properties. Use anti-reflective architectural materials and coatings to prevent glare.

#### **Environmental Setting**

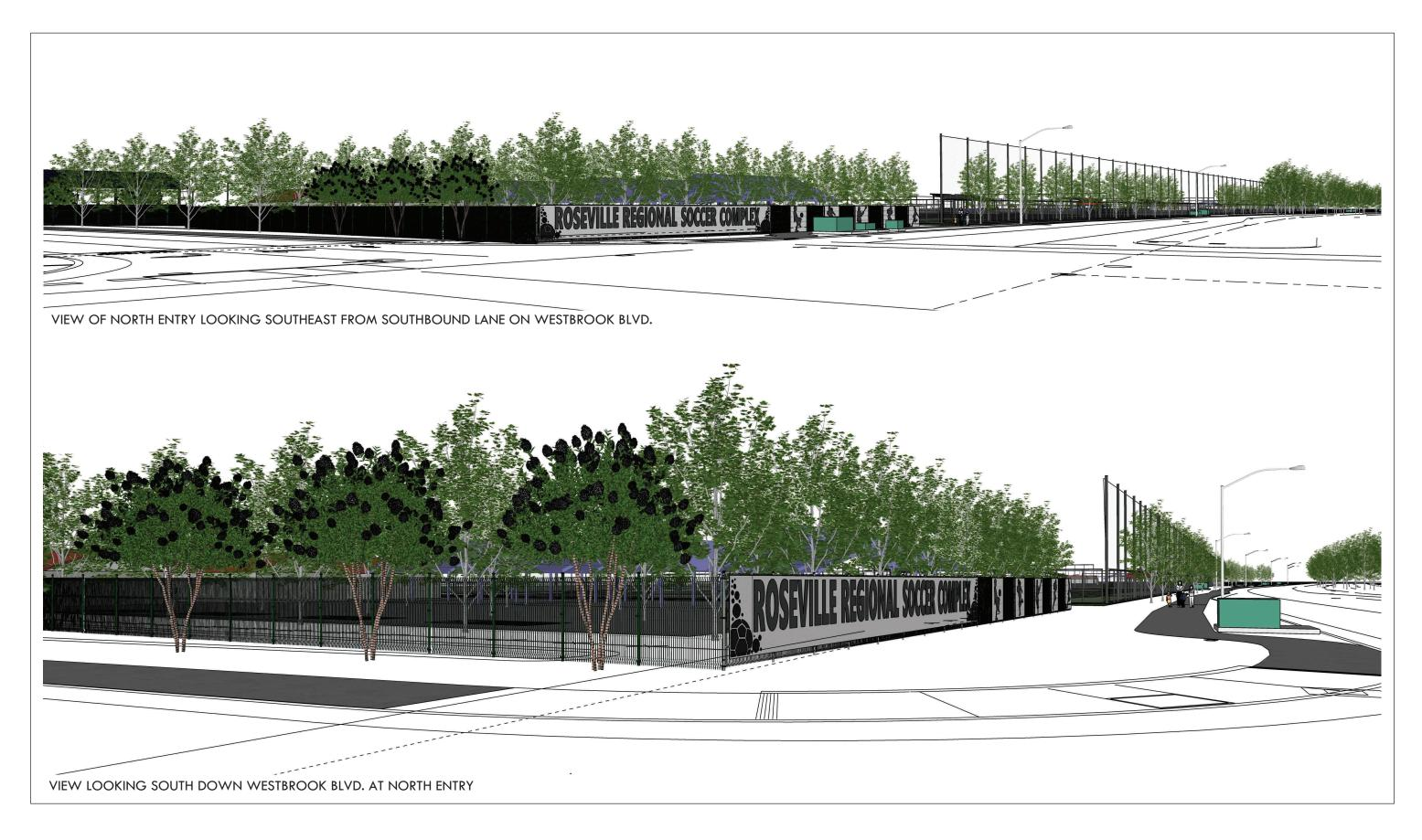
As described in **Section 2.0**, the approximately 51-acre Project Site is located in the northwestern portion of the City of Roseville in Placer County, California. The Project Site is bound by Westbrook Blvd. to the west, Pleasant Grove WWTP to the east, the REP to the northeast, and a residential development located approximately 120 feet directly west of the Project Site across Westbrook Blvd. The entire Project Site is undeveloped, with non-native annual grassland habitat dominating the Project Site. The topography of the Project Site is relatively flat, with elevation ranging from 90 to 100 feet amsl. A row of redwood and fire trees line the eastern border of the Project Site, partially providing a visual barrier of the Pleasant Grove WWTP.

The Proposed Project would include stadium lighting (installation of 37 poles) along the 10 sports fields for game play; each pole would be 70 feet in height. A light analysis is included as **Attachment D**. Additionally, security lighting would be installed in the proposed parking lots and on accessory buildings such as restrooms and food stalls. Fencing along Westbrook Blvd. would be decorative and include a 22-foot tall net above the fence to catch stray soccer balls. Landscaping vegetation would be installed throughout the Project Site, with trees planted along the northern, western, and southern borders of the Project Site. The majority of existing trees along the eastern border of the Project Site would be retained. **Figure 3-1** depicts a rendering of the Proposed Project from Westbrook Blvd. Additional details and renderings of the Proposed Project can be viewed in **Attachments A**, **B**, and **C**.

#### Scenic Resources

There is no comprehensive list of specific features that automatically qualify as scenic resources; however, certain characteristics can be identified which contribute to the determination. The following is a partial list of visual qualities and conditions that if present, may indicate the presence of a scenic resource:

- a tree that displays outstanding features of form or age;
- a landmark tree or a group of distinctive trees accented in a setting as a focus of attention;
- an unusual planting that has historical value;
- a unique, massive rock formation;
- a historic building that is a rare example of its period, style, or design, or which has special architectural features and details of importance;
- a feature specifically identified in applicable planning documents as having a special scenic value;
- a unique focus or a feature integrated with its surroundings or overlapping other scenic elements to form a panorama; and/or,
- a vegetative or structural feature that has local, regional, or statewide importance.



Roseville Regional Sports Complex Project Subsequent IS/MND / 221578 Figure 3-1 Proposed Views of the Project Site There are no unique scenic resources on or in the vicinity of the Project Site. Furthermore, there are no State Scenic Highways in the vicinity of the Project Site. The nearest State Scenic Highway is U.S. Route 50, located approximately 30 miles east of the Project Site, which does not provide views of the Project Site (Caltrans, 2019b).

#### Nighttime Lighting Conditions

The Project Site experiences low nighttime ambient light levels, with light primarily sourcing from the residential development directly west of the Project Site and street lights along Westbrook Blvd.

# 3.2.3 DISCUSSION OF IMPACTS

## **Question A**

Would the project: Have a substantial adverse effect on a scenic vista?

**No New Impact**. There are no direct views of scenic resources at ground level on the Project Site that would potentially be blocked due to construction of the Proposed Project. Therefore, there would be no impact to scenic vistas and no new impact compared to the WRSP EIR.

# **Question B**

Would the project: Substantially damage scenic resources, including, but not limited to, trees, rock outcroppings, and historic buildings within a state scenic highway?

**No New Impact**. As described above, the Project Site is not located near a designated State Scenic Highway or other designated scenic corridor. The Project Site is undeveloped, with non-native annual grassland habitat dominating the Project Site, interspersed with stands of trees. Tree screen habitat occurs along the eastern boundary of the Project Site; these trees were previously planted for landscaping and sightline screen purposes to block views of the Pleasant Grove WWTP and transmission powerlines located to the east of the Project Site.

As shown on the Demolition Plans (Sheet L3.1 of **Attachment B**), existing trees on the Project Site would be protected to the extent feasible, with 24 trees being removed as part of the Proposed Project. This includes nine small-diameter interior live oaks to accommodate the North Lot component of the Proposed Project, six redwood and fir trees (part of the tree screen) on the eastern border of the Project Site to accommodate the north-south foot path component of the Proposed Project, and nine cottonwoods to accommodate the sports field component of the Proposed Project. Removal of trees on the Project Site as part of the Proposed Project would require the submittal and approval of a Tree Permit pursuant to City Municipal Code § 19.66.030 and any oak trees over 6 inches dbh would be mitigated for in accordance with the City's tree preservation Ordinance (City Municipal Code §19.66).

While six of the trees within the tree screen would be removed as part of the Proposed Project, the majority of these trees would be retained and provide screening from the Project Site of the adjacent Pleasant Grove WWTP to the east. The removal of 24 trees would not substantially damage scenic resources and the development of the Project Site is planned for within the WRSP. Furthermore, a

Landscaping Plan has been developed for the Proposed Project, which would enhance the visual character of the Project Site by adding additional trees and vegetation within and surrounding the Project Site (Sheet L9.1 of **Attachment B**). Therefore, impacts to scenic resources would be less than significant and there would be no new impacts compared to the WRSP EIR.

# Question C

Would the project: In nonurbanized areas, substantially degrade the existing visual character or quality of public views of the site and its surroundings? (Public views are those that are experienced from publicly accessible vantage point). If the project is in an urbanized area, would the project conflict with applicable zoning and other regulations governing scenic quality?

**No New Impact**. The Project Site is undeveloped, with non-native annual grassland habitat dominating the Project Site, interspersed with stands of trees. Development on the Project Site is planned for within the WRSP and the Proposed Project would not substantially degrade the existing visual character or quality of public views. Furthermore, a Landscaping Plan has been developed for the Proposed Project, which would enhance the visual character of the Project Site by adding additional trees and vegetation within and surrounding the Project Site (Sheet L9.1 of **Attachment B**). The Proposed Project would provide a visual barrier between the existing residential development west of the Project Site and the Pleasant Grove WWTP, which would be an aesthetic improvement. Furthermore, the Proposed Project would comply with the City's Design and Construction Standards (City, 2020b). Based on the reasons listed above, impacts to the visual character and quality of the Project Site and vicinity would be considered less than significant and there would be no new impact when compared to the WRSP EIR.

# Question D

Would the project: Create a new source of substantial light or glare that would adversely affect day or nighttime views in the area?

**No New Impact**. The WRSP EIR Mitigation Measure (MM) 4.13-1(a) restricts high-watt light usage and hours for park facilities. Consistent with WRSP EIR MM 4.13-1(a), the Proposed Project would not use high-powered floodlights after 11 p.m., as the Proposed Project is located within 300 feet of residences. The WRSP EIR MM 4.13-1(b) requires that sports fields located within 300 feet of residences include shielded lights that are designed to only provide the minimum amount of light necessary for field play. The Proposed Project includes the installation of Musco Stadium lighting (37 poles), which is designed to direct and contain light onto the Project Site; each light fixture is designed to be downcast.

Lighting associated with the Proposed Project would constitute a new source of substantial light. However, according to an analysis of light transmission based on the proposed stadium lighting (**Attachment D**), light related to the Proposed Project would not be detectable at the nearest sensitive receptor, the residential complex directly west of the Proposed Project. According to the light analysis, the average horizontal and vertical footcandles at the boundary of the residential complex (approximately 120 feet west of the Project Site boundary), was calculated to be 0.00 footcandles. This indicates that light would not substantially spill beyond the boundary of the Project Site and would therefore not adversely impact the residences. Additionally, the light analysis reviewed the average candela (measure of luminous intensity) at the residential boundary. The light analysis concluded that the average candela at the residential boundary is 7.37 candela, with the max candela measurement being 165 candela. The City does not have adopted thresholds for the maximum candela allowed at an adjacent receptor. However, for reference, Fairfax County lighting performance requirements limits off-field lighting to a maximum of 6,000 candela (Fairfax County Park Authority, 2019). Similarly, the British Institute of Lighting Engineers, in its *"Guidance Notes for the Reduction of Light Pollution,"* has established a maximum standard of 7,500 candela for rural areas and 10,000 candela for suburban areas (ILP, 2011). As the Proposed Project would have a maximum 165 candela, it is assumed that light perceived at the residential units west of the Prosed Project would not be significant or disruptive.

The light analysis also evaluated the vertical extent of light transmission in order to assess the impact on the night sky. A horizontal blanket grid taken at 5 feet above the height of the 70-foot poles. A measurement of 0.00 footcandles was determined 5 feet above the poles, indicating that light from the poles would not transmit vertically and obscure the night sky (**Attachment D**). Refer to **Attachment D** for an aerial image of Musco stadium lighting used at an example field, with light being contained on site.

Lighting associated with security or accessory buildings would be shielded and cast downwards to reduce glare, and outdoor lighting would primarily be for the purposes of security and safety. None of the materials proposed for use of construction of the Proposed Project are reflective or would produce glare. Potential impacts to day and nighttime views associated with lighting on the Project Site would be considered less than significant and there would be no new impacts compared to the WRSP EIR.

# **Cumulative Impact**

**No New Impact**. Potential cumulative projects in the vicinity of the Project Site include growth within the City limits according to the build out projections in the City's General and Specific Plans. The Proposed Project is planned for in the WRSP and would not change the general visual character of the Proposed Project area nor would new Proposed Project-related light sources negatively affect the ambient light in the area due to light reduction design strategies. Therefore, the Proposed Project's contribution to aesthetic impacts, including new light sources, would not be cumulatively considerable.

# 3.2.4 MITIGATION MEASURES

The Proposed Project would not result in any new potentially significant aesthetic impact not already analyzed in the WRSP EIR. Therefore, no new mitigation measures would be necessary.

# 3.3 AGRICULTURE/FORESTRY RESOURCES

# 3.3.1 Environmental Checklist

AGRICULTURE/FORESTRY RESOURCES		Substantially More Severe Significant Impact	Less- Than- Significant Impact with Additional Mitigation	No New Impact
In determining whether impacts to agricultural resources are significant environmental effects, lead agencies may refer to the California Agricultural Land Evaluation and Site Assessment Model (1997) prepared by the California Dept. of Conservation as an optional model to use in assessing impacts on agriculture and farmland. In determining whether impacts to forest resources, including timberland, are significant environmental effects, lead agencies may refer to information compiled by the California Department of Forestry and Fire Protection regarding the state's inventory of forest land, including the Forest and Range Assessment Project and the Forest Legacy Assessment project; and forest carbon measurement methodology provided in Forest Protocols adopted by the California Air Resources Board. Would the project:				
a) Convert Prime Farmland, Unique Farmland, or Farmland of Statewide Importance (Farmland), as shown on the maps prepared pursuant to the Farmland Mapping and Monitoring Program of the California Resources Agency, to non-agricultural use?				
b) Conflict with existing zoning for agricultural use, or a Williamson Act contract?				$\boxtimes$
c) Conflict with existing zoning for, or cause rezoning of, forest land (as defined in PRC § 12220(g)), timberland (as defined by PRC § 4526), or timberland zoned Timberland Production (as defined by Government Code § 51104(g))?				
d) Result in the loss of forest land or conversion of forest land to non- forest use?				
e) Involve other changes in the existing environment which, due to their location or nature, could result in conversion of Farmland, to non-agricultural use or conversion of forest land to non-forest use?				

# 3.3.2 **Setting**

# **Regulatory Setting**

#### Federal

#### Farmland Protection Policy Act

The Farmland Protection Policy Act is intended to minimize the impact federal programs have on the unnecessary and irreversible conversion of farmland to nonagricultural uses. It assures that federal programs are administered in a matter that is compatible with state and local units of government, and private programs and policies to protect farmland (7 U.S. Code [USC] § 4201).

## State

## California Farmland Mapping and Monitoring Program

The Farmland Mapping and Monitoring Program (FMMP), which monitors the conversion of the State's farmland to and from agricultural use, was established by the California Department of Conservation (DOC), under the Division of Land Resource Protection. The program maintains an inventory of State agricultural land and updates its "Important Farmland Series Maps" every two years.

#### Williamson Act

The Williamson Act is a State program that was implemented to preserve agricultural land. Under the provisions of the Williamson Act (California Land Conservation Act 1965, § 51200), landowners contract with the county to maintain agricultural or open space use of their lands in return for reduced property tax assessments (DOC, 2017).

#### Forestry Resources

Forestry resources are defined in PRC § 12220(g) as "land that can support 10-percent native tree cover of a species, including hardwoods, under natural conditions, and that allows for management of one or more forest resources, including timber, aesthetics, fish and wildlife, biodiversity, water quality, recreation, and other public benefits." California Government Code § 51104(g) defines "timberland" as "privately owned land, or land acquired for State forest purposes, which is devoted to and used for growing and harvesting timber, or for growing and harvesting timber and compatible uses, and which is capable of growing an average annual volume of wood fiber of at least 15 cubic feet per acre."

# **Environmental Setting**

According to the DOC FMMP, the entire Project Site and vicinity are classified as: Grazing Land. No Prime Farmland, Unique Farmland, or Farmland of Statewide Importance exists on or in the vicinity of the Project Site (DOC, 2018). Furthermore, the Project Site is not under a Williamson Act contract (DOC, 2017) and is not classified as forest land.

# 3.3.3 DISCUSSION OF IMPACTS

# Question A

Would the project: Convert Prime Farmland, Unique Farmland, or Farmland of Statewide Importance (Farmland), as shown on the maps prepared pursuant to the Farmland Mapping and Monitoring Program of the California Resources Agency, to non-agricultural use?

**No New Impact**. The Project Site is classified by the DOC FMMP as Grazing Land. The Project Site does not contain Prime Farmland, Unique Farmland, or Farmland of Statewide Importance (DOC, 2018). Therefore, the Proposed Project would not result in the conversion of farmland to a non-agricultural use. The Proposed Project would have no impacts on agricultural resources, and no new impacts compared to the WRSP EIR.

# Question B

Would the project: Conflict with existing zoning for agricultural use, or a Williamson Act contract?

**No New Impact**. The Project Site is not zoned for an agricultural use and is not under a Williamson Act contract (DOC, 2017). Therefore, the Proposed Project would have no impacts on existing zoning for agricultural use, and no new impacts compared to the WRSP EIR.

# Question C

Would the project: Conflict with existing zoning for, or cause rezoning of, forest land (as defined in PRC § 12220(g)), timberland (as defined by PRC § 4526), or timberland zoned Timberland Production (as defined by Government Code § 51104(g))?

**No New Impact**. The Project Site is not zoned Forest Land, Timberland, or Timberland Production. Therefore, the Proposed Project would not cause rezoning of forest land or timberland. The Proposed Project would have no impacts on forest land or timberland, and no new impacts when compared to the WRSP EIR.

# Question D

Would the project: Result in the loss of forest land or conversion of forest land to non-forest use?

**No New Impact**. The Project Site does not contain forest land. Therefore, the Proposed Project would not result in the loss or conversion of forest land to non-forest use. The Proposed Project would have no impacts on forest land, and no new impacts when compared to the WRSP EIR.

# Question E

Would the project: Involve other changes in the existing environment which, due to their location or nature, could result in conversion of Farmland, to non-agricultural use or conversion of forest land to non-forest use?

**No New Impact**. The Project Site does not contain land classified as farmland or forest land (DOC, 2018). Therefore, the Proposed Project would not convert farmland to a non-agricultural use or convert forest land to a non-forest use. The Proposed Project would have no impacts on farmland conversion, and no new impacts compared to the WRSP EIR.

#### **Cumulative Impact**

**No New Impact**. The Proposed Project would not result in the conversion of agriculture or forest land; therefore, it would not contribute to cumulative impacts to agricultural resources. The Proposed Project would have no impacts on farmland, and no new impacts compared to the WRSP EIR.

## 3.3.4 MITIGATION MEASURES

The Proposed Project would not result in any new potentially significant impact on agricultural/forestry resources not already analyzed in the WRSP EIR. Therefore, no new mitigation measures would be necessary.

# 3.4 AIR QUALITY

# 3.4.1 Environmental Checklist

AIR QUALITY	New Significant Impact	Substantially More Severe Significant Impact	Less-Than- Significant Impact with Additional Mitigation	No New Impact
Where available, the significance criteria established by the applicable air quality management district or air pollution control district may be relied upon to make the following determinations. Would the project:				
a) Conflict with or obstruct implementation of the applicable air quality plan?				
b) Result in a cumulatively considerable net increase of any criteria pollutant for which the project region is nonattainment under an applicable federal or state ambient air quality standard?				
c) Expose sensitive receptors to substantial pollutant concentrations?				
<ul> <li>d) Result in other emissions (such as those leading to odors) adversely affecting a substantial number of people?</li> </ul>				

# 3.4.2 **Setting**

## **Environmental Setting**

The City is located in the Sacramento Valley Air Basin (SVAB) and under the jurisdiction of the Placer County Air Pollution Control District (PCAPCD). The SVAB is bounded by the North Coast Ranges on the west and Northern Sierra Nevada Mountains on the east. Hot dry summers and mild rainy winters characterize the Mediterranean climate of the SVAB. During the year, the temperature may range from 20 to 115 degrees Fahrenheit, with summer highs usually in the 90s and winter lows occasionally below freezing. Average annual rainfall is about 20 inches, and the rainy season generally occurs from November through March. The prevailing winds are moderate in strength and vary from moist clean breezes from the south to dry land flows from the north. The mountains surrounding the SVAB create a barrier to airflow, which can trap air pollutants under certain meteorological conditions. The highest frequency of air stagnation occurs in the autumn and early winter when large high-pressure cells cover the Sacramento Valley. The ozone season in the SVAB (May through October) is characterized by stagnant morning air or light winds with the Delta sea breeze arriving from the southwest in the afternoon. The evening breeze usually transports the airborne pollutants to the north out of the SVAB.

### **Sensitive Receptors**

Schools, hospitals, and convalescent homes are considered to be relatively sensitive to poor air quality because children, elderly people, and the infirm are more susceptible to respiratory distress and other air quality-related health problems. Residential areas are considered sensitive to poor air quality, because people usually stay home for extended periods of time increasing the potential exposure to ambient air quality. Recreational uses are also considered sensitive due to the greater exposure to ambient air quality conditions because vigorous exercise associated with recreation places a high demand on the human respiratory system.

The land surrounding the Project Site is primarily residential to the west, with public uses to the east, including the Pleasant Grove WWTP. The nearest residences are located immediately west of the Project Site. Orchard Ranch Elementary School is located approximately 1,400 feet west of the Project Site. There are no hospitals in the vicinity of the Project Site.

# **Regulatory Context**

#### Ambient Air Quality Standards

The U.S. Environmental Protection Agency (USEPA), under the Clean Air Act (CAA) establishes maximum ambient concentrations for the six criteria air pollutants (CAP), known as the National Ambient Air Quality Standards (NAAQS). The six CAPs are ozone (O<sub>3</sub>), nitrogen dioxide (NO<sub>2</sub>), sulfur dioxide (SO<sub>2</sub>), carbon monoxide (CO), lead (Pb), and particulate matter 10 and 2.5 microns in size and smaller (PM<sub>10</sub> and PM<sub>2.5</sub>, respectively).

The California CAA (CCAA) establishes maximum concentrations for the six CAPs, as well as four additional air pollutants in California (visibility reducing particles, sulfates, hydrogen sulfide, and vinyl chloride). These maximum concentrations for the State are known as the California Ambient Air Quality Standards (CAAQS). Concentrations above these time-averaged limits are anticipated to cause adverse health effects to sensitive receptors.

The California Air Resources Board (CARB) is part of the California EPA and has jurisdiction over local air districts. CARB has established their own standards and violation criteria for each CAP under the CAAQS. Refer to **Table 3-1** for the standards and violation criteria for the various averaging times for criteria pollutants of concern in the PCAPCD under the NAAQS and CAAQS.

## NAAQS and CAAQS Attainment Designations

As shown in **Table 3-2**, the PCAPCD has been designated nonattainment under the federal and State ozone standards. The PCAPCD has also been designated nonattainment under State PM<sub>10</sub> and federal PM<sub>2.5</sub> standards. The PCAPCD either meets the federal and California standards or is unclassifiable for all other CAPs.

POLLUTANT	AVERAGING TIME	STANDARD (PARTS PER MILLION)		STANDARD (MICROGRAM PER CUBIC METER)		VIOLATION CRITERIA	
		CAAQS	NAAQS	CAAQS	NAAQS	CAAQS	NAAQS
Ozone (O <sub>3</sub> )	1 hour	0.09	N/A	180	N/A	If exceeded	N/A
Ozone (O₃)	8 hours	0.070	0.070	137	137	N/A	lf exceeded on more than 3 days in 3 years
Carbon Monoxide (CO)	8 hours	9	9	10,000	10,000	If exceeded	lf exceeded on more than 1 day per year
Carbon Monoxide (CO)	1 hour	20	35	23,000	40,000	lf exceeded	lf exceeded on more than 1 day per year
Nitrogen Dioxide (NO <sub>2</sub> )	Annual arithmetic mean	0.030	0.053	57	100	N/A	If exceeded
Nitrogen Dioxide (NO2)	1 hour	0.18	0.100	470	188	If exceeded	N/A
Sulfur Dioxide (SO <sub>2</sub> )	Annual arithmetic mean	N/A	0.030	N/A	N/A	N/A	If exceeded
Sulfur Dioxide (SO₂)	24 hours	0.04	0.14	105	N/A	If exceeded	lf exceeded on more than 1 day per year
Sulfur Dioxide (SO <sub>2</sub> )	1 hour (primary)	0.25	0.075	655	196	N/A	N/A
Sulfur Dioxide (SO <sub>2</sub> )	3 hours (secondary)	N/A	0.5	N/A	N/A		lf exceeded on more than 1 day per year
Respirable Particulate Matter (PM <sub>10</sub> )	Annual arithmetic mean	N/A	N/A	20	N/A	If exceeded	If exceeded

TABLE 3-1. NATIONAL AND CALIFORNIA AMBIENT AIR QUALITY STANDARDS AND VIOLATION CRITERIA

POLLUTANT	AVERAGING TIME	STANDARD (PARTS PER MILLION)		(MICROGRAM PER		VIOLATION CRITERIA	
		CAAQS	NAAQS	CAAQS	NAAQS	CAAQS	NAAQS
Respirable Particulate Matter (PM <sub>10</sub> )	24 hours	N/A	N/A	50	150	If exceeded	If exceeded on more than 1 day per year
Fine Particulate Matter (PM <sub>2.5)</sub>	Annual arithmetic mean (primary)	N/A	N/A	12	12	lf exceeded	If exceeded
Fine Particulate Matter (PM <sub>2.5)</sub>	Annual arithmetic mean (secondary)	N/A	N/A	N/A	15	If exceeded	If exceeded
Fine Particulate Matter (PM <sub>2.5)</sub>	24 hours	N/A	N/A	N/A	35	If exceeded	If exceeded on more than 1 day per year
Lead (Pb)	30 day Average	N/A	N/A	1.5	N/A	lf equaled or exceeded	N/A
Lead (Pb)	Rolling 3- month Average	N/A	N/A	N/A	0.15	N/A	If exceeded
ote: N/A = not applicable ource: CARB, 2016.							

#### TABLE 3-2. PCAPCD ATTAINMENT STATUS

POLLUTANT	AVERAGING TIME	CAAQS	NAAQS
Ozone (O <sub>3</sub> )	8 hour	Nonattainment	Nonattainment
Ozone (O₃)	1 hour	Nonattainment	N/A
Carbon Monoxide (CO)	8 hour	Attainment	Attainment
Carbon Monoxide (CO)	1 hour	Attainment	Attainment
Respirable Particulate Matter $(PM_{10})$	Annual Arithmetic Mean	Nonattainment	N/A
Respirable Particulate Matter (PM <sub>10</sub> )	24 Hour	Nonattainment	Unclassifiable/ Attainment
Fine Particulate Matter (PM <sub>2.5)</sub>	Annual Arithmetic Mean	Attainment	Attainment

Fine Particulate Matter (PM <sub>2.5)</sub>	24 Hour	Attainment	Nonattainment
Nitrogen Dioxide (NO <sub>2</sub> )	1 hour	Attainment	Attainment
Nitrogen Dioxide (NO <sub>2</sub> )	Annual Arithmetic Mean	Attainment	Attainment
Sulfur Dioxide (SO <sub>2</sub> )	24 Hour	Attainment	Attainment
Sulfur Dioxide (SO <sub>2</sub> )	1 Hour	Attainment	Attainment
Lead (Pb)	30 Day Average	Attainment	Attainment
Lead (Pb)	Calendar Quarter	N/A	Attainment

Note: CAAQS = California Ambient Air Quality Standards; N/A = not applicable; NAAQS = National Ambient Air Quality Standards; PCAPCD = Placer County Air Pollution Control District

Source: CARB, 2020

#### California State Implementation Plan

California's State Implementation Plan (SIP) is comprised of the State's overall air quality attainment plans to meet the NAAQS, as well as the individual air quality attainment plans of each air quality management district (AQMD) and air pollution control district (APCD). The items included in the California SIP are listed in 40 Code of Federal Regulations (CFR) Chapter I, Part 52, Subpart F § 52.220. The California SIP is a compilation of new and previously submitted plans, programs (such as monitoring, modeling, permitting, etc.), AQMD and APCD rules, State regulations, and federal controls for each air basin and California's overall air quality.

Due to the nonattainment designations, PCAPCD, along with the other air districts in the SVAB region, periodically prepare and update air quality plans that provide emission reduction strategies to achieve attainment of the NAAQS, including control strategies to reduce air pollutant emissions via regulations, incentive programs, public education, and partnerships with other agencies.

#### Toxic Air Contaminants

In addition to the above-listed California CAPs, Toxic Air Contaminants (TAC) are another group of pollutants regulated under the CCAA. TACs are less pervasive in the urban atmosphere than the CAPs but are linked to short-term (acute) or long-term (chronic or carcinogenic) adverse human health effects. There are 244 chemicals listed by the State as TACs with varying degrees of toxicity.

Sources of TACs include industrial processes, commercial operations (e.g., gasoline stations and dry cleaners), grading (asbestos), and diesel motor vehicle exhaust. Public exposure to TACs can result from emissions from normal operations, as well as accidental releases. Health effects of TACs include cancer, birth defects, neurological damage, and death.

Ambient air quality standards have not been set for TACs. Instead, these pollutants are typically regulated through a technology-based approach for reducing TACs. This approach requires facilities to install Maximum Achievable Control Technology on emission sources.

#### Placer County Air Pollution Control District

The PCAPCD attains and maintains air quality conditions in Placer County through a comprehensive program of planning, regulation, enforcement, technical innovation, and promotion of the understanding of air quality issues. The clean air strategy of the PCAPCD includes the preparation of plans for the attainment of ambient air quality standards, adoption, and enforcement of rules and regulations concerning sources of air pollution, and issuance of permits for stationary sources of air pollution.

On August 12, 2021, the PCAPCD Board of Directors updated the *Placer County Air Pollution Control District Policy – Review of Land Use Projects Under CEQA* (PCAPCD, 2021). The policy establishes thresholds of significance for criteria pollutants as well as greenhouse gas (GHG) emissions, and the review principles which serve as guidelines for PCAPCD staff when PCAPCD acts as a commenting agency to review and comment on the environmental documents prepared by CEQA lead agencies.

To evaluate air pollutant emissions from development projects, the PCAPCD has adopted the following significance thresholds for emissions of reactive organic gas (ROG), nitrogen oxides (NOx), and PM<sub>10</sub>, as shown in **Table 3-3**.

POLLUTANT	CONSTRUCTION THRESHOLD (LBS/DAY)	OPERATIONAL THRESHOLD (LBS/DAY)	CUMULATIVE OPERATIONAL THRESHOLD (LBS/DAY)			
ROG	82	55	55			
NOx	82	55	55			
PM <sub>10</sub>	82	82	82			
Note: lbs = pounds; PCAPCD = Placer County Air Pollution Control District; NOx = nitrogen oxide; PM <sub>10</sub> =- particulate matter 10 microns in size or smaller; ROG = reactive organic gas Source: PCAPCD, 2021						

TABLE 3-3. PCAPCD RECOMMENDED THRESHOLDS OF SIGNIFICANCE

# 3.4.3 DISCUSSION OF IMPACTS

# Methodology

CalEEMod was used to estimate emissions from all construction and operational-related sources. CalEEMod provides default values when site-specific inputs are not available. The default values are provided in **Attachment E**. The following site-specific inputs and assumptions were used for the purposes of air quality modeling:

 Emissions from construction were calculated based on all construction related activities, including but not limited to grading, use of construction equipment, material hauling, building, and site preparation.

- Construction of Phase 1 would occur over a period of 19 months, starting in March 2023 and ending in October 2024. Construction of Phase 2 would occur over a period of 15 months, starting in March 2025 and ending in June 2026.
- Vehicle trips were based on the trip generation estimates provided in the Traffic Impact Study (Attachment H).
- The Proposed Project would comply with PCAPCD rules and regulations (i.e., low volatile organic compound cleaning supplies and paint).

The results of the CalEEMod modeling are discussed below and output files are provided in **Attachment E**. Resulting emission estimates are compared to applicable PCAPCD thresholds to evaluate the effects of construction activities on regional air quality.

### **Question A**

Would the project: Conflict with or obstruct implementation of the applicable air quality plan?

#### Construction

**No New Impact**. As stated above, the Project Site is under the jurisdiction of the PCAPCD. Emissions generated from grading and construction activities resulting from the Proposed Project would be short term, intermittent, and temporary in nature. Grading and construction activities associated with the Proposed Project would result in the generation of ROG, NOx, and PM<sub>10</sub> emissions. PM<sub>10</sub> is generally the direct result of site grading, excavation, road paving, and exhaust associated with construction equipment. PM<sub>10</sub> emissions are largely dependent on the amount of ground disturbance associated with site preparation activities. Emissions of NOx and ROG are generally associated with employee vehicle trips, delivery of materials, and construction equipment exhaust. **Table 3-4** shows emissions from construction activities and compares these to PCAPCD thresholds to determine if the construction emissions of the Proposed Project would have a significant impact on regional air quality, thereby conflicting with or obstructing PCAPCD air quality plans.

	POLLUTANTS OF CONCERN					
YEAR	ROG (LBS/DAY)	NOX (LBS/DAY)	PM <sub>10</sub> (LBS/DAY)			
2023 – Phase 1	4	40	22			
2024 – Phase 1	8	11	0.5			
2025 – Phase 2	3	32	21			
2026 – Phase 2	5	10	0.5			
Highest Emission Year	8	40	22			
PCAPCD Thresholds	82	82	82			
Exceed PCAPCD Threshold	No	No	No			
Note: lbs = pounds; PCAPCD = Placer County Air Pollution Control District; NOx = nitrogen oxide; PM <sub>10</sub> =- particulate matter 10 microns in size or smaller; ROG = reactive organic gas Source: Attachment E						

As shown in **Table 3-4**, construction emissions of ROG, NOx, and PM<sub>10</sub> would not exceed the PCAPCD applicable significance thresholds. Therefore, construction of the Proposed Project would not result in a cumulatively considerable net increase of any CAP for which the Proposed Project region is in nonattainment under an applicable federal or State ambient air quality standard and would not conflict with or obstruct implementation of applicable air quality plans. No new impact related to construction emissions would occur compared to the WRSP EIR.

#### Operation

**No New Impact**. Operation of the Proposed Project would result in emissions from area, energy, and mobile sources. The primary operational emissions associated with new development projects include PM<sub>10</sub>, and ozone precursors (ROG and NOx) that are emitted as vehicle exhaust. All operational emissions are summarized in **Table 3-5**.

POLLUTANTS OF CONCERN					
ROG (LBS/DAY)	NOX (LBS/DAY)	PM <sub>10</sub> (LBS/DAY)			
9	7	4			
2	1	1			
11	8	5			
55	55	82			
No	No	No			
Note: Ibs = pounds; PCAPCD = Placer County Air Pollution Control District; NOx = nitrogen oxide; PM <sub>10</sub> =- particulate matter 10 microns in size or smaller; ROG = reactive organic gas Source: Attachment E					
	ROG (LBS/DAY)           9           2           11           55           No	ROG (LBS/DAY)         NOX (LBS/DAY)           9         7           2         1           11         8           55         55           No         No			

#### TABLE 3-5. OPERATIONAL EMISSIONS

**Table 3-5** shows that emissions from the Proposed Project would be below PCAPCD thresholds of significance. Therefore, operation of the Proposed Project would have a less-than-significant impact on regional air quality and would not conflict with applicable air quality plans. No new impact related to operational emissions would occur when compared to the WRSP EIR.

# **Question B**

Would the project: Result in a cumulatively considerable net increase of any criteria pollutant for which the project region is nonattainment under an applicable federal or state ambient air quality standard?

**No New Impact**. As discussed in **Question A** above, construction and operational emissions from the Proposed Project would be below PCAPCD thresholds of significance. Therefore, the Proposed Project would have a less-than-significant impact on regional air quality and no new impact would occur compared to the WRSP EIR.

# **Question C**

Would the project: Expose sensitive receptors to substantial pollutant concentrations?

**Less Than Significant Impact with Additional Mitigation**. Sensitive receptors are individuals or groups of people that are more affected by air pollution than others, including young children, the elderly, and individuals weakened by disease or illness. Locations that may contain high concentrations of sensitive receptors include residential areas, schools, playgrounds, childcare centers, hospitals, convalescent homes, and retirement homes. As stated above, the Proposed Project does not contain any components that would result in long-term stationary emissions.

The Proposed Project includes construction activities near existing single-family residences west of the Project Site. As discussed above, the Proposed Project would generate PM<sub>10</sub> and other pollutants during construction. Although these emissions would cease with completion of construction work, sensitive uses adjacent to the construction area could be exposed to elevated dust levels and other pollutants. This is a potentially significant impact. **Mitigation Measure AQ-1** would reduce emissions from construction activities by controlling fugitive dust and limiting idling times for construction equipment. Further, as discussed above, CAP emissions would be below the applicable PCAPCD thresholds. Therefore, with mitigation, construction and operation of the Proposed Project would not expose sensitive receptors to substantial pollutant concentrations and a less-than-significant impact would occur.

# Question D

Would the project: Result in other emissions (such as those leading to odors) adversely affecting a substantial number of people?

**No New Impact**. No, the Proposed Project would not result in emissions adversely affecting a substantial number of people because the Proposed Project does not include any components that would result in the generation of long-term odors or similar emissions. Construction activities that have the potential to emit odors and similar emissions include operation of diesel equipment, generation of fugitive dust, and paving (asphalt). Odors and similar emissions from construction are intermittent and temporary, and generally would not extend beyond the construction area. Due to the temporary and intermittent nature of construction odors, impacts during construction would be less than significant and no new impact would occur compared to the WRSP EIR.

# **Cumulative Impacts**

**No New Impact**. Past, present, and future development projects contribute to a region's air quality conditions on a cumulative basis; therefore, by its very nature, air pollution is largely a cumulative impact. If a project's individual emissions contribute toward exceedance of the NAAQS or the CAAQS, then the project's cumulative impact on air quality would be significant. In developing attainment designations for criteria pollutants, the USEPA considers the region's past, present, and future emission levels.

AQMDs determine suitable significance thresholds based on an area's designated nonattainment status. These thresholds provide a tool by which the districts can achieve attainment for a particular criteria pollutant that is designated as nonattainment. Therefore, the PCAPCD's significance thresholds consider the region's past, present, and future emissions levels.

Implementation of the Proposed Project combined with future development within the area of the Proposed Project could lead to cumulative impacts to air quality. Construction of the Proposed Project would result in the generation of CAPs that when combined with future growth within the area of the Proposed Project could lead to cumulative impacts to air quality. As discussed in detail above, emissions resulting from the Proposed Project would not exceed the PCAPCD's thresholds, and construction would be in conformance with the applicable SIP developed to address cumulative emissions of CAPs in the SVAB. Therefore, the Proposed Project would have a less-than-significant cumulative impact on local and regional air quality and no new impact would occur when compared to the WRSP EIR.

### 3.4.4 **MITIGATION MEASURES**

### AQ-1 Construction Control Measures

The following control measures will be implemented during construction.

- a. All exposed surfaces (e.g., parking areas, staging areas, soil piles, graded areas, and unpaved access roads) shall be watered two times per day.
- b. All haul trucks transporting soil, sand, or other loose material off-site shall be covered.
- c. All vehicle speeds on unpaved roads shall be limited to 15 miles per hour (mph).
- d. Idling times shall be minimized either by shutting equipment off when not in use or reducing the maximum idling time to 5 minutes (as required by the California airborne toxics control measure Title 13, § 2485 of the CCR).

# 3.5 BIOLOGICAL RESOURCES

Information in this section is summarized from the Biological Memorandum dated June 2022 (Attachment F).

# 3.5.1 Environmental Checklist

BIOLOGICAL RESOURCES	New Significant Impact	Substantially More Severe Significant Impact	Less- Than- Significant Impact with Additional Mitigation	No New Impact
Would the project:				
a) Have a substantial adverse effect, either directly or through habitat modifications, on any species identified as a candidate, sensitive, or special-status species in local or regional plans, policies, or regulations, or by the CDFW or the USFWS?				
b) Have a substantial adverse effect on any riparian habitat or other sensitive natural community identified in local or regional plans, policies, regulations or by the CDFW or the USFWS?				$\boxtimes$
c) Have a substantial adverse effect on state or federally protected wetlands (including, but not limited to, marsh, vernal pool, coastal, etc.) through direct removal, filling, hydrological interruption, or other means?				$\boxtimes$
d) Interfere substantially with the movement of any native resident or migratory fish or wildlife species or with established native resident or migratory wildlife corridors, or impede the use of native wildlife nursery sites?				$\boxtimes$
e) Conflict with any local policies or ordinances protecting biological resources, such as a tree preservation policy or ordinance?				$\boxtimes$
f) Conflict with the provisions of an adopted Habitat Conservation Plan, Natural Community Conservation Plan, or other approved local, regional, or state habitat conservation plan?				

# 3.5.2 **Setting**

# **Regulatory Context**

### Clean Water Act

The U.S. Army Corps of Engineers (USACE) has primary federal responsibility for administering regulations that concern waters of the U.S. (including wetlands), under Section 404 of the CWA. Section 404 regulates the discharge of dredged or fill material into wetlands or waters of the U.S. The USACE requires that a permit be obtained if a project proposes impacts to a surface water resource that qualifies as a wetland or water of the U.S.

Projects impacting waters of the U.S. that require a CWA Section 404 permit additionally require a CWA Section 401 Water Quality Certification Permit. Authority to issue a Section 401 permit has been delegated by the USEPA to the Regional Water Quality Control Board (RWQCB). Under the CWA, beneficial uses lost from impacts due to a project must be replaced by a mitigation project of at least equal function, value, and area. In instances where a surface water resource is not identified as a water of the U.S. but is identified as a water of the State by the RWQCB, jurisdiction falls to the Porter-Cologne Act discussed below.

# Federal Endangered Species Act

The U.S. Fish & Wildlife Service (USFWS) and the National Marine Fisheries Service are tasked with implementation of the Federal Endangered Species Act (FESA) of 1973 (16 USC § 1531 et seq.). Threatened and endangered species on the federal list (50 CFR Subsections 17.11, 17.12) are protected from "take" (direct or indirect harm), unless a Section 10 Incidental Take Permit is granted to an individual or a Section 7 Incidental Take Permit is granted to a federal lead agency for potential take occurring during otherwise lawful activities. The USFWS also designates species of concern. While species of concern are not afforded legal protection under the FESA, the USFWS may still recommend specific management actions or publish guiding documents for these species. Project-related impacts to such species, either as individuals or populations, would also be considered significant and require mitigation. Under the FESA, loss of habitat for listed species is considered a significant impact.

# Critical Habitat

Critical Habitat is defined under the FESA as specific geographic areas within a listed species range that contain features considered essential for the conservation of the listed species. Designated Critical Habitat for a given species supports habitat determined by the USFWS to be important for the recovery of the species.

# Migratory Bird Treaty Act

Migratory birds are protected under the federal Migratory Bird Treaty Act (MBTA) of 1918 (16 USC §§ 703-712). The MBTA makes it unlawful to pursue, hunt, take, capture, kill, attempt to take, capture, or kill, possess, buy, sell, purchase, or barter any migratory bird listed under 50 CFR § 10. This includes feathers or other parts, nests, eggs, or products, except as allowed by implementing regulations (50 CFR § 21).

### California Fish and Game Code

California Fish and Game Code (CFGC) §§ 1600-1616 regulate impacts to stream and lake beds, and adjacent riparian habitat. Section 1602 requires California Department of Fish and Wildlife (CDFW) notification before beginning any activity that may obstruct or divert the natural flow of a river, stream, or lake; change or use any material from the bed, channel, or bank of a river, stream, or lake; or deposit or dispose of debris, waste, or other material containing crumbled, flaked, or ground pavement where it can pass into a river, stream, or lake. CFGC § 1602 applies to all perennial, intermittent, and ephemeral rivers, streams, and lakes in the State.

In addition to protections for habitat, CFGC includes provisions that protect individuals of certain species. CFGC §§ 2582, 3511, 4700, 5050, and 5515 include provisions against the take of any CDFW Fully Protected Species without a permit. Prior to implementation of the FESA and California Endangered Species Act (CESA), the California Department of Fish and Game (now CDFW) maintained a list of those species believed to be rare or in peril of extinction, classified as "Fully Protected." While most species currently identified by CDFW as Fully Protected are listed under FESA and/or CESA, those species that are not formally listed, but are designated as Fully Protected, are still considered special-status species. Therefore, take of a Fully Protected Species is prohibited. CDFW additionally maintains a list of "Species of Special Concern," which are similarly afforded protection under the CFGC and are evaluated under CEQA. Under the Code, "take" is defined as attempting to "hunt, pursue, catch, capture, or kill, or attempt" to perform such an action. CFGC § 3503 also includes provisions against the needless destruction of eggs and nests of any bird.

### California Endangered Species Act

The CESA of 1984 (CFGC § 2050 et seq., and CCR Title 14, §§ 670.2, 670.51) prohibits the take (interpreted to mean the direct killing of a species) of species listed under CESA (CFGC § 2080; 14 CCR §§ 670.2, 670.5). A CESA permit (Individual Take Permit) must be obtained if a project would result in the "take" of listed species, either during construction or over the life of the project. CFGC § 2081 allows CDFW to authorize take prohibited under Section 2080 provided that: 1) the take is incidental to an otherwise lawful activity; 2) the take will be minimized and fully mitigated; 3) the applicant ensures adequate funding for minimization and mitigation; and 4) authorization will not jeopardize continued existence of listed species (CFGC § 2081).

Under CESA, the CDFW is responsible for maintaining a list of threatened and endangered species designated under State law (CFGC § 2070). In addition to the list of threatened and endangered species, CDFW also maintains lists of species of special concern, which serve as "watch lists." Pursuant to requirements of the CESA, an agency reviewing a project within its jurisdiction must determine whether any State-listed species may be present in the project area and determine whether the project would have a potentially significant impact upon such species.

### Porter-Cologne Act

In instances where a surface water resource is not identified as a water of the U.S., the RWQCB may still classify the resource as a water of the State under the Porter-Cologne Act. Projects that impact waters of the State that do not meet the definition of waters of the U.S. general require a Waste Discharge

Requirement (WDR) Permit from the RWQCB, or a waiver from this requirement. WDR Permits are required pursuant to California Water Code § 13260 for any persons discharging or proposing to discharge waste, including dredge or fill, that could affect the quality of the waters of the State. The WDR Permit is obtained through the RWQCB that has jurisdiction over the site on which impacts occur. The Project Site falls within the jurisdiction of the CVRWQCB.

### City of Roseville General Plan

The Open Space and Conservation Element of the City's General Plan identifies goals, policies, and actions related to biological resources. The following goals are policies identified in the General Plan related to biological resources and form the foundation for the City's actions related to preservation and management of such resources:

Policy OS1.6	Take into account natural habitat areas when designating access to and preserving open space areas. Identify alternate locations and design for access where sensitive habitat areas have the potential to be adversely impacted.
Policy OS3.3	Ensure a buffer area between waterways and urban development to protect water quality and riparian areas.
Policy OS2.1	Incorporate existing trees into development projects with an emphasis on avoiding the removal of groupings or groves of trees. Where preservation is not feasible, continue to require mitigation for the loss of removed trees.

### City of Roseville Open Space Preserve Overarching Management Plan

In 2000, the City entered into a Memorandum of Understanding (MOU) with USFWS regarding the potential for development of the Pleasant Grove WWTP and subsequent development of its service area to impact special-status species. Pursuant to the MOU, and in consultation with USFWS, the City developed a standardized methodology to manage open space areas preserved as a result of development of the WWTP and anticipated development of the service area. The City has adopted the Open Space Preserve Overarching Management Plan as a guiding document for multiple other open space management areas, including the WRSP open space preserve land. According to the City of Roseville Open Space Preserve Overarching Management Plan, the Plan was designed to:

- 1. Provide a City-wide approach to open space management, maintenance, and monitoring.
- 2. Provide specific goals for open space management, maintenance, and monitoring.
- 3. Consolidate existing Open Space Preserve monitoring and reporting requirements to allow for more comprehensive data gathering and preparation of a single annual monitoring report.
- 4. Consolidate existing Operation and Management Plans and update the approved list of Open Space Preserve area allowed uses.
- 5. Eliminate the need for additional management plans when new open space is dedicated through the development process or habitat conservation efforts.
- 6. Gain approval of necessary open space management and maintenance tasks that might adversely affect federally listed species (threatened or endangered) protected by the Endangered Species Act.

- 7. Reduce Agency and City staff workload by providing an agreed-upon method for corrective actions.
- 8. Provide a platform for grant funding.

#### City of Roseville Tree Protection Ordinance

Chapter 19.66 of the City's Municipal Code provides preservation and permitting requirements for the removal of protected trees during land development. Protected trees are defined by the City as any "Native oak tree equal to or greater than 6 inches diameter at breast height (DBH) measured as a total of a single trunk or multiple trunks."

#### **Environmental Setting**

#### Special-Status Species

For the purposes of this assessment, special-status has been defined to include those species that are:

- listed as endangered or threatened under the FESA (or formally proposed for, or candidates for, listing);
- listed as endangered or threatened under the CESA (or proposed for listing);
- designated as endangered or rare, pursuant to CFGC § 1901;
- designated as fully protected, pursuant to CFGC §§ 3511, 4700, or 5050;
- designated as species of concern by the CDFW (CEQA Guidelines § 15380); or,
- defined as rare or endangered under CEQA.

#### Methodology

As discussed in Section 2.0 of **Attachment F**, a biological resources survey was conducted on the Project Site on April 4, 2022. The survey was conducted by walking transects throughout the Project Site. Survey goals consisted of identifying habitat types, sensitive habitats, wetlands and waters of the U.S., and special-status species. Binoculars were used to assist in surveying efforts and in identifying birds. Data was collected via a Trimble<sup>®</sup> TDC150 global positioning system receiver. In addition to the survey, biological information was obtained from the following sources:

- Aerial photographs of the Project Site and surrounding area;
- USFWS Information for Planning and Conservation list;
- California Natural Diversity Database list;
- California Native Plant Society Inventory of Rare and Endangered Plants list;
- USFWS National Wetlands Inventory map of wetland features; and
- Natural Resources Conservation Service (NRCS) custom soils report.

Copies of database searches are included in Attachment A and B of Attachment F.

#### Habitats

The Project Site consists of non-native annual grassland and a tree screen. These habitat types are summarized below and are explained in greater detail within **Attachment F**. A stockpond, seasonal wetland, and seasonal wetland swale were observed on APN 017-101-017 outside of the Project Site's northern boundary. A portion of the seasonal wetland swale crosses APN 496-020-032, also outside of the Project Site boundary. A habitat map is included as **Figure 3-2**. During creation of the WRSP EIR, it was determined that the Project Site was predominantly grasslands, but that scattered vernal pools were present. These vernal pools were not observed during the current survey.

### Non-Native Annual Grasslands

The majority of the Project Site is comprised of non-native annual grasslands. Weedy forbs and non-native grasses are the dominant ground cover of this habitat type. These species include bromes (*Bromus* sp.), filaree (*Erodium* sp.), prickly sowthistle (*Sonchus asper*), and lesser hop trefoil (*Trifolium dubium*). Sparse living and deceased interior live oaks (*Quercus wislizeni*) were observed in this habitat.

### Tree Screen

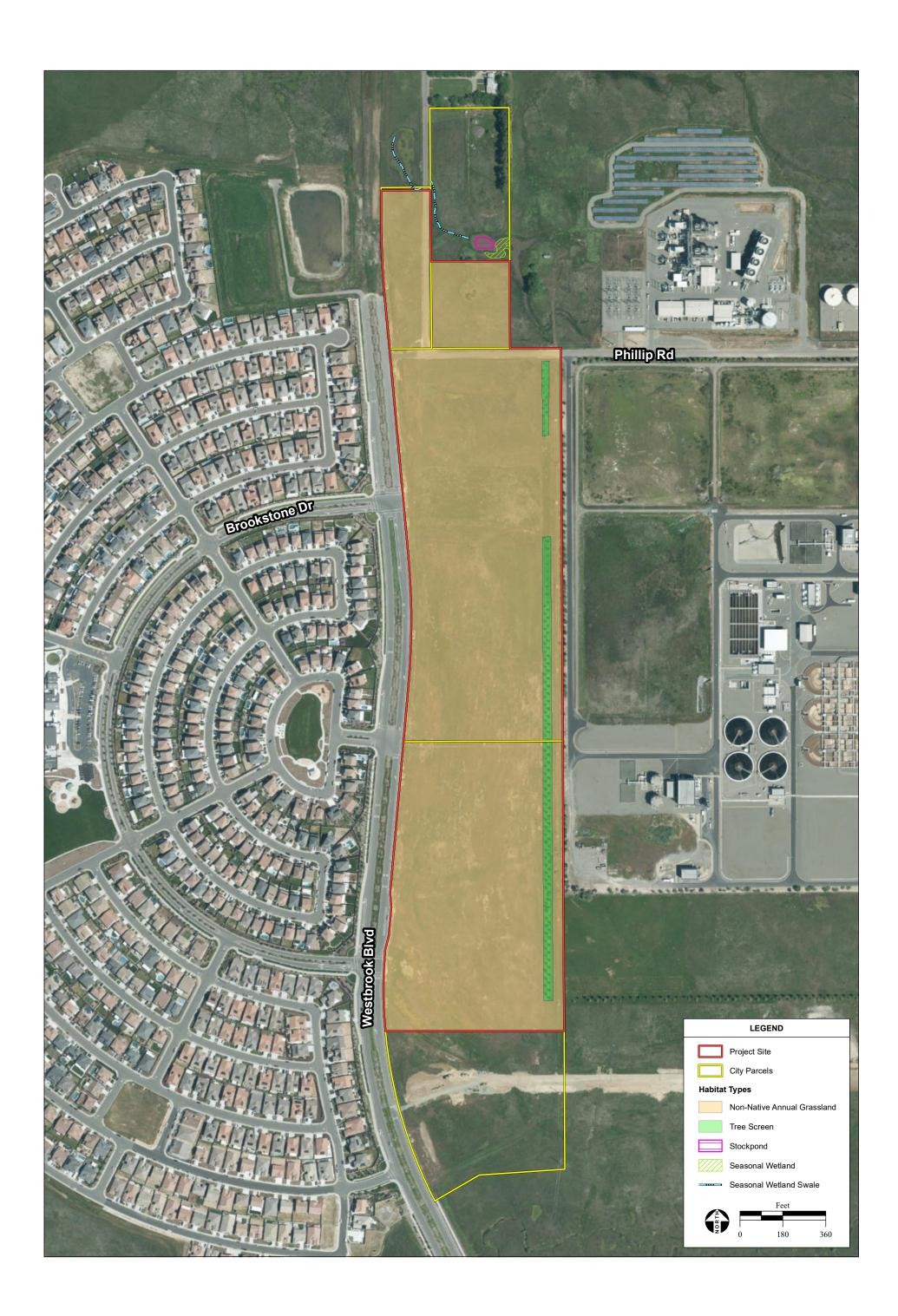
A mixture of Coast redwood (*Sequioa sempirvirens*) and true firs (*Abies* sp.) were planted along the eastern border of the Project Site to act as a tree screen for the adjacent Pleasant Grove WWTP. Fremont cottonwood (*Populus fremontii*) and interior live oak are variably and infrequently present within this habitat type.

### Special-Status Species

Regionally occurring special-status species and their potential to occur within the Project Site are identified in Section 3.3 of **Attachment F**. As discussed in **Attachment F**, the Project Site does not contain suitable habitat for special-status plants but does contains limited foraging habitat for white-tailed kite (*Elanus leucurus*) and Swainson's hawk (*Buteo swainsoni*). White tailed kite and Swainson's hawk may forage over the non-native annual grasslands, but suitable nesting habitat is not present within the Project Site.

### Critical and Essential Fish Habitat

No USFWS designated or proposed Critical Habitat occurs on the Project Site (refer to Attachment A of **Attachment F**). Additionally, no Essential Fish Habitat occurs on the Project Site.



SOURCE: Placer County Parcels, 2018; City of Roseville aerial photograph, 4/22/2019; Montrose Environmental, 6/20/2022

- Roseville Regional Sports Complex Project Subsequent IS/MND / 221578

**Figure 3-2** Habitat Types

# 3.5.3 DISCUSSION OF IMPACTS

### **Question A**

Would the project: Have a substantial adverse effect, either directly or through habitat modifications, on any species identified as a candidate, sensitive, or special-status species in local or regional plans, policies, or regulations, or by CDFW or the USFWS?

Less Than Significant Impact with Additional Mitigation.

#### **Special-Status Species**

As described in **Attachment F**, there is limited potential for white-tailed kite and Swainson's hawk to forage over the non-native annual grasslands within the Project Site. However, the Project Site was anticipated to be developed within the WRSP and the WRSP EIR accordingly provides for the preservation of grasslands developed in consultation with CDFW to address impacts due to loss of grassland foraging habitat (refer to WRSP EIR MM 4.7-8). MM 4.7-8 confirms that loss of habitat within a 10-mile radius of a known Swainson's hawk nest would require mitigation. As the entirety of the WRSP area is within 10 miles of a known nest site (WRSP EIR at page 4.7-48), MM 4.7-8 states that mitigation for loss of Swainson's hawk grassland foraging habitat would concurrently mitigate for loss of foraging habitat for other bird species, including white-tailed kite. MM 4.7-8 identified up to 2,204.4 acres of impacts to grassland habitat, including the Project Site, and identified 1,968.7 acres of mitigation acres to be preserved. As potential grassland foraging habitat was already mitigated for in the WRSP EIR, there would be no new impact as it relates to special-status species.

#### **Migratory Birds**

Suitable habitat for nesting birds protected under the CFGC, as well as the MBTA occurs on and within 500 feet of the Project Site. Nesting migratory birds and raptors could be affected if vegetation removal or loud noise-producing activities associated with construction commence during the general nesting season (February 15 through September 15). Disturbance of an active nest would constitute a significant impact. The WRSP EIR identified the potential for construction within the WRSP Area to generate a significant impact and included MM 4.7-6 Avoid Nesting Sites and MM 4.7-7 Nest Protection Policies. However, these mitigation measures required a pre-construction nesting bird survey to be completed within 30 days of construction and on and within 350 feet of impact areas. Updated agency guidance on pre-construction nesting bird surveys suggests that a nest could establish within 30 days, and that impacts to nests could occur beyond 350 feet. Therefore, even with mitigation included in the WRSP EIR, there is still the potential for significant impacts to nesting birds. Therefore, **Mitigation Measure BIO-1** requires the pre-construction survey to occur within 5 days of construction and increases the survey area to within 500 feet of the Project Site, as accessible. With implementation of **Mitigation Measure BIO-1**, impacts to nesting birds would be less than significant. Therefore, the Proposed Project would have a less-than-significant impact with additional mitigation.

### Question **B**

Would the project: Have a substantial adverse effect on any riparian habitat or other sensitive natural community identified in local or regional plans, policies, regulations or by CDFW and the USFWS?

**No New Impact**. Sensitive habitat is not present on the Project Site (**Attachment F**). There is, however, a stockpond with associated seasonal wetlands and a seasonal wetland swale located directly north of the Project Site. However, no direct impacts to these habitats would occur, as a SWPPP would be implemented throughout construction to ensure off-site habitats are not significantly impacted (refer to **Section 3.11**). Additionally, the Proposed Project design includes vegetated bioswales to capture and treat runoff during operation. As sensitive habitats would not be impacted by the Proposed Project, no new impact would occur.

# Question C

Would the project: Have a substantial adverse effect on state or federally protected wetlands (including, but not limited to, marsh, vernal pool, coastal, etc.) through direct removal, filling, hydrological interruption, or other means?

**No New Impact**. There are no aquatic habitats on the Project Site, and direct impacts to aquatic habitat would not occur. There is a stockpond, seasonal wetland, and seasonal wetland swale located directly north of the Project Site. As discussed in **Section 3.11**, the Proposed Project has been designed to avoid these aquatic features, reduce potential runoff, and include the development of 25,926-sf of bioremediation (bioswales) planted with filtering vegetation throughout the Project Site, as seen on **Figure 2-4**. Construction runoff would be monitored through a SWPPP, as discussed in **Sections 2.4** and **3.11**. There would be no new impact.

# Question D

Would the project: Interfere substantially with the movement of any native resident or migratory fish or wildlife species or with established native resident or migratory wildlife corridors, or impede the use of native wildlife nursery sites?

**No new impact**. As discussed in **Attachment F**, the Project Site does not contain wildlife movement corridors and would not impact off-site corridors and undeveloped land. No nursery sites were observed on the Project Site during the survey. No new impact would occur.

# Question E

Would the project: Conflict with any local policies or ordinances protecting biological resources, such as a tree preservation policy or ordinance?

**No New Impact**. The City has a tree protection ordinance. Up to 24 trees would be removed by the Proposed Project, as described in Section 4.1 of **Attachment F**. Of these, nine are interior live oaks. Removal of living native oaks exceeding 6 inches dbh would require a tree removal permit. Oaks proposed to be removed do not exceed 10 inches dbh and are in various stages of health. As required by the City's Municipal Code, a tree inventory report would be prepared and the appropriate tree permits acquired. Impact 4.7-8 of the WRSP EIR evaluated the potential for removal of oaks greater than 6 inches dbh to result in a significant impact. Because precise development plans for the WRSP were not available at the time of the EIR analysis, the WRSP EIR assumed that any oaks outside of the floodplain

may be removed. The WRSP EIR acknowledged that initial impacts from oak tree removal would be significant and unavoidable in the short term, but that adherence to the tree protection ordinance would reduce the long-term potential impacts to a less-than-significant level by requiring replacement of removed trees. Additionally, the WRSP EIR identified 685 acres of open space in the WRSP area to be preserved (WRSP EIR at 4.7-55), which targeted preservation of areas with significant oak woodland, including areas adjacent to Pleasant Grove Creek, Kaseberg Creek, and woodland on Fiddyment Ranch. A total of 45.6 acres of land were identified for oak tree mitigation areas for the necessary replanting of oaks removed pursuant to a tree removal permit (Figure 4.7-7 of the WRSP EIR). It was determined that the mitigation area would be planted with 6,840 oak trees to replace trees removed during development or the WRSP EIR. Because the Proposed Project would adhere to the tree protection ordinance, and because the WRSP EIR identified suitable mitigation options consistent with the tree protection ordinance, no new impact would occur.

The City's Open Space Preserve Overarching Management Plan was prepared in order to standardize the City's management of open space areas. This Plan was prepared following completion of the WRSP EIR and acknowledges the preservation of open space pursuant to the WRSP EIR in addition to other City-managed open space areas. This Plan does not designate new open space areas, rather, it provides guidance on the process of acquiring open space and management of open space to standardize monitoring and maintenance activities throughout the City's open space areas over time. Because proposed development areas and open space areas were already identified in the WRSP EIR prior to creation of the Open Space Preserve Overarching Management Plan, the Project Site is not identified as an open space area. The Proposed Project would not impede open space preserve areas and would not conflict with this plan.

The City's General Plan contains several policies related to biological resources, including avoidance of sensitive habitat impacts, use of a buffer between development and aquatic/riparian habitat, and minimizing tree removal. The Project Site has been defined in the development stage to exclude potentially sensitive habitat by providing a buffer between development and the off-site aquatic habitat. Up to nine protected trees would be removed as part of the Proposed Project. As discussed above, protected trees would be removed pursuant to a tree removal permit, which would require inch for inch replacement of removed trees. The Proposed Project would not conflict with the General Plan. The Proposed Project would not conflict with local policies or ordinances. Therefore, no new impact would occur.

# **Question F**

Would the project: Conflict with the provisions of an adopted Habitat Conservation Plan, Natural Community Conservation Plan, or other approved local, regional, or state habitat conservation plan?

**No New Impact**. The County has adopted the Placer County Conservation Program, which includes a Habitat Conservation Plan. However, the City is a non-participating city and is not subject to the Placer County Conservation Program. There are no other Habitat Conservation Plans, Natural Community Conservation Plans, or other conservation plans that include the Project Site. As the Proposed Project would not conflict with existing conservation plans, no new impacts would occur.

### **Cumulative Impacts**

**No New Impact**. As discussed under **Question A**, the Proposed Project would not introduce a new impact compared to the WRSP EIR, however, **Mitigation Measure BIO-1** has been included to address updates to agency guidelines on nesting bird surveys. Impacts would be limited to a small portion of grasslands that may support white-tailed kite and Swainson's hawk foraging, and potential impacts to nesting birds. As discussed above, **Mitigation Measure BIO-1** would avoid impacts to nesting birds and would not contribute to cumulative impacts. Further, although the Proposed Project would impact a relatively insignificant amount of white-tailed kite and Swainson's hawk foraging habitat, mitigation contained within the WRSP EIR already provides for preservation of grasslands developed in consultation with CDFW to address impacts due to loss of grassland foraging habitat to ensure a cumulatively significant loss of grasslands would not occur.

As discussed above in **Questions B** and **C**, there are no sensitive habitats on the Project Site, including wetlands or waters of the U.S. or State. No direct impacts would occur and potential indirect impacts to off-site habitat would be reduced through implementation of a SWPPP during construction and use of vegetated bioswales during operation. Additionally, as discussed in **Questions D** and **F**, there are no wildlife corridors or nursery sites on the Project Site, and no habitat conservation plans that would apply to the Project Site. Therefore, the Proposed Project would not contribute to the cumulative impact environment related to these resources, and no new impact would occur compared to the cumulative impact analysis present in the WRSP EIR.

Finally, as discussed under **Question E**, the Proposed Project would comply with local policies and regulations, both those considered in the WRSP EIR, and those developed or updated since completion of the WRSP EIR. Therefore, there would be no cumulative impacts related to local policies or ordinances.

Based on the above, the cumulative impacts that could be generated by the Proposed Project are within the scope of those addressed in the WRSP EIR. Therefore, no new impact would occur.

# 3.5.4 **MITIGATION MEASURES**

# BIO-1 Nesting Birds

If construction activities (e.g., building, grading, ground disturbance, removal of vegetation) are scheduled to occur during the general nesting season (February 15—August 30), a pre-construction nesting bird survey shall be conducted by a qualified biologist throughout areas of suitable habitat on and within 500 feet of proposed construction activity. The survey shall occur no more than 5 days prior to the scheduled onset of construction. If construction is delayed or halted for more than 5 days, another pre-construction survey for nesting bird species shall be conducted. If no nesting birds are detected during the pre-construction survey, no additional surveys or mitigation measures are required.

If nesting bird species are observed within 500 feet of construction areas during the survey, appropriate "no construction" buffers shall be established. The size and scale of nesting bird buffers shall be determined by a qualified biologist and shall be dependent upon the species observed and the location of the nest. Buffers shall be established around active nest locations. The nesting bird buffers shall be

completely avoided during construction activities. The buffers may be removed when the qualified wildlife biologist confirms that the nest(s) is no longer occupied and all birds have fledged.

# 3.6 CULTURAL RESOURCES

Information in this section is summarized from a Cultural Resources Letter Report prepared for the Proposed Project (**Confidential Attachment G**).

# 3.6.1 Environmental Checklist

	CULTURAL RESOURCES	New Significant Impact	Substantially More Severe Significant Impact	Less-Than- Significant Impact with Additional Mitigation	No New Impact
Wo	ould the project:				
a)	Cause a substantial adverse change in the significance of a historical resource pursuant to § 15064.5?				
b)	Cause a substantial adverse change in the significance of an archaeological resource pursuant to § 15064.5?				$\boxtimes$
c)	Disturb any human remains, including those interred outside of dedicated cemeteries?				

# 3.6.2 **Setting**

### **Cultural Context**

### Prehistoric Setting

The region in which the Project Site exists is known to contain numerous traces of past human activity ranging from early Native American sites and artifacts to the remains of historic-era agricultural and mining activities.

#### Late Pleistocene Period (>10,000 B.P. [Before Present])

Evidence of the earliest human occupation in the foothill and eastern Sacramento Valley is practically nonexistent. Although tools for grinding foodstuffs are occasionally found on sites dating to this period, archaeological evidence indicates that the gathering of plant material may have been only a small part of their subsistence strategy.

#### Early Holocene Period (ca. 10,000–7000 B.P.)

During this broad time frame, people adapted to lake, marsh, and grassland environments that were prevalent around 11,000 B.P.; however, the tradition slowly disappeared by ca. 7000 B.P.

#### Archaic Pattern and Period (ca. 7000–3200 B.P.)

As the central California climate became warmer and dryer, milling stones become abundant, suggesting an emphasis on the exploitation of plant resources and a lesser focus on hunting. Flaked stone tools are primarily formed from locally procured materials. Connections between the Great Basin and Central Valley appear to have been established at least by 4000 B.P., and possibly as early as 7000 B.P., as evidenced by the exchange of marine shell beads and other artifacts for obsidian from the east side of the Sierran crest.

#### Early-Middle Sierran Pattern (ca. 3200–600 B.P.)

This broad time period exhibits an increased use of obsidian, which may indicate an expansion in regional land use, and the regular use of certain locales. This pattern begins with a return to cool/moist climatic conditions, where forays into the Sierra may have been made by groups with resident populations in the western Sierran foothills, Central Valley, and/or Great Basin.

#### Late Sierran (ca. 600-150 B.P.)

Regionally, this period is characterized by continued intensive use of the western slope of the Sierra, including a significant use of acorns, but with less of a focus on seeds, exploitation of fauna, including deer and rabbits, year-round occupation of sites below 3,000–3,500 feet, and short-term seasonal occupation of mid- to high-elevation Sierran sites.

### Ethnographic Setting

Ethnographically, the Project Site is in territory occupied by the Penutian-speaking Nisenan Indians. Their territory included the drainages of the Yuba, Bear, and American rivers, as well as the lower Feather River.

Politically, the Nisenan were divided into tribelets, made up of a primary village and a series of outlying hamlets, presided over by a hereditary chief. Villages typically included family dwellings, acorn granaries, a sweathouse, and a dance house. Subsistence activities centered on the gathering of acorns, seeds, and other plant resources, as well as hunting game and fishing. Large predators, such as mountain lions were hunted for their meat and skins, and bears were hunted ceremonially. Although acorns were a staple of the Nisenan diet, they also harvested roots like wild onion and "Indian potato," which were eaten raw, steamed, baked, or dried and processed into flour cakes to be stored for winter use. Deer hunting often took the form of communal drives, involving several villages, with killing done by the best marksmen from each village. Snares, deadfalls, and decoys were used as well. Fish were caught by a variety of methods including use of hooks, harpoons, nets, weirs, traps, poisoning, and by hand (Levy, 1978; Wilson and Towne, 1978).

The Spanish arrived on the central California coast in 1769 and by 1808, Gabriel Moraga had crossed Nisenan territory. In 1833, an epidemic—probably malaria—raged through the Sacramento Valley, killing an estimated 75% of the native population. The discovery of gold in 1848 at Sutter's Mill, near the Nisenan village of Koloma (now Coloma) on the South Fork of the American River, drew thousands of miners into the area, and led to widespread killing and the virtual destruction of traditional Nisenan culture (Wilson and Towne, 1978).

#### Historic Setting

The 1848 discovery of gold at Coloma in El Dorado County led to a massive influx of would-be miners, swelling California's population from 20,000 non-native people in 1848 to 100,000 in 1849 and over 200,000 by 1852. These new residents flocked first to gateway cities such as Stockton, Sacramento, and Marysville for supplies before pushing east into the gold country, a region along the western slope of the Sierra Nevada Mountains stretching from Plumas, in the north, to Fresno County in the south (Hoover et al., 2002).

Three months after Marshall's gold discovery, Claude Chana discovered gold in Placer County's Auburn Ravine. Word of the rich placer gold deposits soon spread and became the basis for the county name. Mining towns sprang up all across the county, with names like Beale's Bar, Condemned, Rattlesnake Bar, and Ophir. Most of these towns were gone as soon as the easily accessed deposits were exhausted. Others towns like Auburn, Rocklin, Roseville, and Lincoln were able to adapt and grew beyond their gold rush beginnings. By 1864, rail lines linked the towns, industrial and agricultural concerns including granite quarries around Rocklin, Rocklin, Penryn, and Newcastle. As early as 1880, western Placer County was noted for its agricultural productivity. Crops produced in the 1850s through 1870s included wheat, barley, wine grapes, hay, and orchard crops. Ranchers raised poultry, sheep, beef, and dairy cattle (Hoover et al, 2002).

The Fiddyment family has owned and operated a ranch adjacent to the Project Site since the mid-19th century. In 1854, Elizabeth Fiddyment, a widow with a son, settled in the Elk Grove area; Elizabeth met a local farmer, George Hill, and after they married they moved to the Pleasant Grove District in Roseville in 1856 to live and work with her sister's family on their farming operation. Over time, the property grew to over 13,000 acres and was worked by successive generations of the family to the present day (PAR Environmental Services [PAR], 2001).

### **Record Search**

In 2001, PAR Environmental Services completed a survey of the Fiddyment Ranch property and surrounding areas which included the Project Site (PAR, 2001). No cultural resources were identified.

A record search was completed on March 24, 2022 at the North Central Information Center (NCIC) at Sacramento State University (NCIC File No.: PLA-22-30). The NCIC search included the Project Site and a 0.5-mile buffer zone. This record search included, but was not necessarily restricted to, a review of the National Register of Historic Places (NRHP), California Register of Historic Resources (CRHR), historical marker listings, Placer County resource listings, and historic maps.

No resources have been recorded within the Project Site, though nine have been identified within the buffer area: a prehistoric lithic scatter and resources associated with the Fiddyment Ranch. Five surveys have been completed that include areas within the southern portion of the Project Site and another nine within 0.5 miles of the Proposed Project (**Attachment G**).

### Field Survey

Montrose Environmental Solutions' Senior Archaeologist, Charlane Gross, RPA, conducted a cultural resources field survey of the Project Site on April 4, 2022 using pedestrian transects spaced approximately 30 meters apart; ground surface visibility varied, but averaged approximately 40% in the majority of the Project Site. The northern portion of the Project Site was more heavily covered with thick seasonal grasses and ground surface visibility averaged less than 2%.

The Project Site was bounded by a roadway to the west, a tree row to the east, and open ground to the north and south, with a small access road near the north; a number of internal fence lines separated individual fields. There was copious evidence of earth moving activities in the form of small and large soil stockpiles, tire ruts, and small excavations, as well as a substantially raised area to the north. No cultural or paleontological resources were identified (**Attachment G**).

# **Regulatory Context**

### California Environmental Quality Act

CEQA requires that, for projects financed by or requiring the discretionary approval of public agencies in California, the effects that a project has on historical and unique archaeological resources be considered (PRC § 21083.2). Historical resources are defined as buildings, sites, structures, or objects, each of which may have historical, architectural, archaeological, cultural, or scientific importance (PRC § 50201). The CEQA *Guidelines* (§ 15064.5) define three cases in which a property may qualify as a historical resource for the purpose of CEQA review.

- The resource is listed in or determined eligible for listing in the CRHR.
- The resource is included in a local register of historic resources, as defined in PRC § 5020.1(k), or is identified as significant in a historical resources survey that meets the requirements of PRC § 5024.1(g) (unless the preponderance of evidence demonstrates that the resource is not historically or culturally significant).
- The lead agency determines that the resource may be a historical resource as defined in PRC §§ 5020.1(j), 5024.1, or significant as supported by substantial evidence in light of the whole record. Section 5024.1 defines eligibility requirements and states that a resource may be eligible for inclusion in the CRHR if it:
  - 1. Is associated with events that have made a significant contribution to the broad patterns of California's history and cultural heritage;
  - 2. Is associated with the lives of persons important in our past;
  - 3. Embodies the distinctive characteristics of a type, period, region, or method of construction, represents the work of an important creative individual, or possesses high artistic values; or
  - 4. Has yielded, or may be likely to yield, information important in prehistory or history.

Resources must retain integrity to be eligible for listing on the CRHR. Resources that are listed in or eligible for listing in the NRHP are considered eligible for listing in the CRHR, and thus are significant historical resources for the purposes of CEQA (PRC § 5024.1(d)(1)).

PRC § 21083.2 governs the treatment of a unique archaeological resource, which is defined as "an archaeological artifact, object, or site about which it can be clearly demonstrated" that it meets any of the following criteria:

- It contains information needed to answer important scientific research questions, and there is a demonstrable public interest in that information.
- It has a special and particular quality such as being the oldest of its type or the best example of its type.
- It is directly associated with a scientifically recognized important prehistoric or historic event or person.

# 3.6.3 DISCUSSION OF IMPACTS

### Question A

Would the project: Cause a substantial adverse change in the significance of a historical resource pursuant to § 15064.5?

**No New Impact**. As described above, the records search revealed that no historical resources have been recorded within the Project Site and no CRHR-eligible resources were identified during the field survey. No new impact would occur compared to the WRSP EIR.

# **Question B**

Would the project: Cause a substantial adverse change in the significance of an archaeological resource pursuant to § 15064.5?

**No New Impact**. Based on the results of the records search, literature review, Native American consultation, and field survey, there are no known cultural resources within the Project Site, and the potential for unknown CRHR-eligible resources within the area of the Proposed Project is considered to be low. There is always the potential, however remote, that previously unknown archaeological resources could be encountered during subsurface construction activities. This is a potentially significant impact. However, MM 4.8-1 of the WRSP EIR includes protocols regarding inadvertent resource discovery, with work halting within 100 feet of any find of bone, shell, artifacts, human remains, or architectural remains during subsurface development activities. Implementation of WRSP MM 4.8-1 would ensure that inadvertently discovered resources that may be eligible for the NHRP or CRHR would be investigated and evaluated for eligibility to the NRHP and CRHR. No new impacts would occur requiring additional mitigation measures.

# Question C

Would the project: Disturb any human remains, including those interred outside of dedicated cemeteries?

**No New Impact**. There is always the potential, however remote, that previously unknown human remains could be encountered during subsurface construction activities. This is a potentially significant impact. However, MM 4.8-2 of the WRSP EIR includes policies and procedures for the proper handling of cultural resources, including human remains. Implementation of WRSP MM 4.8-2 would ensure the proper handling of human remains. No new impacts would occur requiring additional mitigation measures.

### **Cumulative Impacts**

**No New Impacts**. Potential cumulative projects in the vicinity of the Proposed Project area have the potential to impact cultural resources. Archaeological and historic resources are afforded special legal protections designed to reduce the cumulative effects of development. Potential cumulative projects and the Proposed Project would be subject to the protection of cultural resources afforded by CEQA *Guidelines* § 15064.5 and related provisions of the PRC. Given the non-renewable nature of cultural resources, any impact to protected sites could be considered cumulatively considerable. As discussed above, no known protected archaeological or historic resources were identified within the Proposed Project's development footprint. Mitigation measures within the WRSP EIR provide for the protection of unanticipated finds made during ground disturbing activities. With the implementation of these mitigation measures, there would be no new impact from the Proposed Project's incremental contribution to cumulative impacts to cultural resources.

### 3.6.4 MITIGATION MEASURES

The Proposed Project would not result in any new potentially significant impact on cultural resources not already analyzed in the WRSP EIR. Therefore, no new mitigation measures would be necessary.

# 3.7 ENERGY

# 3.7.1 Environmental Checklist

	<u>ENERGY</u>	New Significant Impact	Substantially More Severe Significant Impact	Less-Than- Significant Impact with Additional Mitigation	No New Impact
Wo	ould the project:				
a)	Result in potentially significant environmental impact due to wasteful, inefficient, or unnecessary consumption of energy resources, during project construction or operation?				
b)	Conflict with or obstruct a state or local plan for renewable energy or energy efficiency?				

# 3.7.2 **Setting**

### **Regulatory Context**

#### Warren-Alquist Act

The 1974 Warren-Alquist Act (PRC § 25000 et seq.) established the California Energy Commission (CEC) and created a State policy to reduce wasteful, uneconomical, and unnecessary uses of energy by employing a range of measures. The California Legislature continues to amend the Act to address pressing energy needs and issues, and the CEC publishes an updated version of the Act each year. The 2019 edition of the Warren-Alquist Act was published in February of 2019.

# State of California Integrated Energy Policy Report

Senate Bill (SB) 1389 requires the CEC to adopt an Integrated Energy Policy Report (IEPR) every two years. The IEPR contains an assessment of major energy trends and issues facing the electricity, natural gas, and transportation fuel sectors within California. The IEPR provides policy recommendations to conserve resources; protect the environment; ensure reliable, secure, and diverse energy supplies; enhance the economy of California; and protect public health and safety.

The IEPR calls for the State to assist in the transformation of the transportation system to improve air quality, reduce congestion, and increase the efficient use of fuel supplies with the least environmental and energy costs. To further this policy, the IEPR identifies a number of strategies, including assistance to public agencies and fleet operators in implementing incentive programs for Zero Emission Vehicles and their infrastructure needs, and encouragement of urban designs that reduce vehicle miles traveled (VMT) and accommodate pedestrian and bicycle access.

The Draft 2019 IEPR was submitted for public comment on November 8, 2019 and covers a broad range of topics including decarbonizing buildings, integrating renewables, energy efficiency, energy equity, electricity reliability, climate adaptation activities for the energy sector, a natural gas assessment, a transportation energy demand forecast, and the California Energy Demand Forecast. The 2019 IEPR provides the results of the CEC assessments on a variety of energy issues facing California. Many of these issues will require action if the State is to meet its climate, clean energy, air quality, and other environmental goals while maintaining reliability and controlling costs.

### California Energy Efficiency Standards

The Energy Efficiency Standards for Residential and Non-Residential Buildings (California Building Energy Efficiency Standards) specified in Title 24, Part 6 of the CCR were established in 1978 in response to a legislative mandate to reduce energy consumption in California. The standards are updated periodically to allow for consideration and possible incorporation of new energy efficiency technologies and methods. The most recent standards were adopted in 2019 and took effect on January 1, 2020 (for building permit applications submitted on or after that date). These standards are updated every three years. The new standards require better windows, insulation, lighting, ventilation systems, and other features that reduce energy consumption in homes and businesses. Non-Residential buildings are expected to use about 30% less energy compared to the 2016 Energy Efficiency Standards, primarily due to lighting upgrades.

### California Green Building Standards Code

The California Green Building Standards Code (CALGreen), specified in CCR, Title 24, Part 11, is a State-wide regulatory code for all buildings, residential and commercial included. The regulations are intended to encourage more sustainable and environmentally friendly building practices, require low-pollution emitting substances that cause less harm to the environment, conserve natural resources, and promote the use of energy-efficient materials and equipment. The standards require that all new residential and non-residential development implement various energy conservation measures, including ceiling, wall, and concrete slab insulation; weather stripping on doors and windows; closeable doors on fireplaces; insulated heating and cooling ducts; water heater insulation blankets; and certified energy efficient appliances. CALGreen is updated periodically and the latest update, CALGreen 2019, became effective on January 1, 2020.

#### Renewables Portfolio Standard Program

The California Renewables Portfolio Standard (RPS) program was established in 2002 by SB 1078 and requires retail sellers of electricity, including investor-owned utilities and community choice aggregators, to provide a certain percentage of their supply from renewable sources. The initial requirement was that at least 20% of electricity retail sales had to be served by renewable resources by 2017. The RPS program was accelerated in 2015 with SB 350 that mandated a 50% RPS by 2030. In 2018, SB 100 was signed into law, increasing the RPS to 60% by 2030 and requiring all electricity in California to come from carbon-free resources by 2045.

### Assembly Bill 1007 (Pavley)-Alternative Fuel Standards

AB 1007, (Pavley, Chapter 371, Statutes of 2005) required the CEC to prepare a State-wide plan to increase the use of alternative fuels in California; therefore, the CEC prepared the State Alternative Fuels Plan in partnership with CARB and in consultation with other local, State, and federal agencies. The final State Alternative Fuels Plan, published in December 2007, attempts to achieve an 80% reduction in GHG emissions associated with personal transportation, even as the population of California increases.

# **Environmental Setting**

Roseville Electric provides electrical power in the City and Pacific Gas and Electric (PG&E) provides natural gas. The City purchases wholesale electrical power from both the Western Area Power Administration, which is generated by the federal government's Central Valley Project and produces 100% hydroelectric energy sources from a system of dams, reservoirs, and power plants within central and northern California. In addition, up to 50% of the City's power is generated at the City-owned REP. The REP is a 160-megawatt natural-gas-fired power plant that uses a combined cycle gas turbine technology. The City also owns the 48-megawatt combustion-turbine Roseville Power Plant 2, which is used for peaking energy. The City's electric power mix varies from year-to-year, but according to the most recent City-wide energy analysis, the mix in 2013/2014 was 25% eligible renewable (geothermal, small hydroelectric, and wind), 14% hydroelectric, 48% natural gas, and 13% from other sources (power purchased by contract) (see City of Roseville General Plan EIR Section 4.15.2).

# 3.7.3 DISCUSSION OF IMPACTS

# **Question A**

Would the project: Result in potentially significant environmental impact due to wasteful, inefficient, or unnecessary consumption of energy resources, during project construction or operation?

### Construction

**No New Impact.** Construction of the Proposed Project would consume energy primarily from fuel consumed by construction vehicles and equipment. Fossil fuels used for construction vehicles and other equipment would be used during site clearing, grading, paving, and building. Fuel consumed during construction would be temporary in nature and would not represent a significant demand on available fuel. There are no unusual characteristics that would necessitate the use of construction equipment that would be less energy efficient than at comparable construction sites in the region or State.

Additionally, mitigation measures would provide fuel and energy reduction during construction. Overall fuel and energy reductions are difficult to quantify; however, certain air quality emission reduction measures would also reduce fuel and electricity use during construction of the Proposed Project. **Mitigation Measure AQ-1** would reduce energy consumption by requiring the contractor to minimize equipment idling time. Additionally, all diesel-fueled construction vehicles would be required to meet the latest emissions standards. These measures would further reduce fuel and energy use during all stages of construction and avoid the wasteful, inefficient, or unnecessary consumption of fuel energy. Therefore, construction of the Proposed Project would not result in inefficient, wasteful, or unnecessary consumption of fuel energy as it would comply with relevant standards and no new impact would occur when compared to the WRSP EIR.

### Operation

**No New Impact**. Energy would be required for powering the stadium lighting, parking lot lighting, accessory structure lighting, security systems, and EV charging stations (approximately 191 EV charging stations). The estimated maximum energy load calculations for the Proposed Project are approximately 2,480 kw of energy (i.e., full use of all 10 sports fields, all power outlets, and all EV charging stations). It should be noted that it is unlikely that the full energy load would be utilized at one given time. Refer to Sheet E0.1 of **Attachment B** for detailed Electrical Plans. As described in **Section 2.3.4**, solar panels would be constructed on the roofs of shade structures within the parking lot. During Phase 1, approximately 77,760 sf of solar panels are expected to be installed, with approximately 51,120 sf of solar panels anticipated in Phase 2. Solar energy would not power the Proposed Project; however, the solar energy would be placed back into the Roseville Electric grid, which would offset some of the energy consumed by the Proposed Project. Additionally, the Proposed Project would be designed and constructed to comply with the applicable requirements of the California Building Code and CALGreen. Accordingly, the Proposed Project would not result in the wasteful, inefficient, or unnecessary consumption of energy resources. Therefore, this impact would be less than significant and no new impact would occur when compared to the WRSP EIR.

# Question B

Would the project: Conflict with or obstruct a state or local plan for renewable energy or energy efficiency?

**No New Impact**. As described above, the Proposed Project would comply with applicable State and local energy standards, such as the California Building Code, CALGreen, and the City Community Design Guidelines. Therefore, the Proposed Project would not conflict with a State or local plan for renewable energy or energy efficiency and no new impact would occur when compared to the WRSP EIR.

# **Cumulative Impacts**

**No New Impact**. With regard to energy usage, the California Public Utilities Commissions' Long Term Procurement Plan (LTPP) proceedings were established to ensure a safe, reliable, and cost-effective electricity supply in California. A major component of the LTPP proceeding addresses the overall long-term need for new system reliability resources, including the adoption of system resource plans. These resource plans allow the California Public Utilities Commission to comprehensively assess the impacts of energy policies for the State based on the need for new resources. As discussed above, several aspects of the Proposed Project, such as compliance with CALGreen and the use of solar panels, would help manage the amount and efficiency of energy consumption and would ensure that the related consumption is not inefficient, wasteful, or unnecessary, or place a significant demand on regional energy supplies. Therefore, impacts to energy resources resulting from the Proposed Project, combined with other past, present, or reasonably foreseeable future projects, would not result in a cumulative impact to which the proposed project would have a cumulatively considerable contribution.

# 3.7.4 **MITIGATION MEASURES**

The Proposed Project would not result in any new potentially significant impact regarding energy resources not already analyzed in the WRSP EIR. Therefore, no new mitigation measures would be necessary.

# 3.8 GEOLOGY/SOILS

# 3.8.1 Environmental Checklist

	GEOLOGY/SOILS	New Significant Impact	Substantially More Severe Significant Impact	Less- Than- Significant Impact with Additional Mitigation	No New Impact
Wo	ould the project:				
a)	Directly or indirectly cause potential substantial adverse effects, including the risk of loss, injury, or death involving:				
	<ul> <li>Rupture of a known earthquake fault, as delineated on the most recent Alquist-Priolo Earthquake Fault Zoning Map, issued by the State Geologist for the area or based on other substantial evidence of a known fault? Refer to Division of Mines and Geology Special Publication 42.</li> </ul>				$\boxtimes$
	ii) Strong seismic ground shaking?				
	iii) Seismic-related ground failure, including liquefaction?				
	iv) Landslides?				
b)	Result in substantial soil erosion or the loss of topsoil?				$\boxtimes$
c)	Be located on a geologic unit or soil that is unstable, or that would become unstable as a result of the project, and potentially result in on- or off-site landslide, lateral spreading, subsidence, liquefaction or collapse?				
d)	Be located on expansive soil, as defined in Table 18-1-B of the Uniform Building Code (1994), creating substantial direct or indirect risks to life or property?				
e)	Have soils incapable of adequately supporting the use of septic tanks or alternative wastewater disposal systems where sewers are not available for the disposal of wastewater?				$\boxtimes$
f)	Directly or indirectly destroy a unique paleontological resource or site or unique geologic feature?				$\boxtimes$

# 3.8.2 **Setting**

# **Regulatory Setting**

### Federal Earthquake Hazards Reduction Act

In October 1997, the U.S. Congress passed the National Earthquake Hazards Reduction (NEHR) Act to "reduce the risks to life and property from future earthquakes in the United States through the establishment and maintenance of an effective earthquake hazards and reduction program." To accomplish this, the act established the National Earthquake Hazards Reduction Program (NEHRP). This program was significantly amended in November 1990 by the NEHR Act, which refined the description of agency responsibilities, program goals, and objectives.

The mission of NEHRP includes improved understanding, characterization, and prediction of hazards and vulnerabilities, improvement of building codes and land use practices, risk reduction through post-earthquake investigations and education, development and improvement of design and construction techniques, improvement of mitigation capacity, and accelerated application of research results. The NEHR Act designates Federal Emergency Management Agency (FEMA) as the lead agency of the program and assigns it several planning, coordinating, and reporting responsibilities. Other NEHR Act agencies include the National Institute of Standards and Technology, National Science Foundation, and the U.S. Geological Survey (USGS).

# Alquist-Priolo Earthquake Fault Zoning Act

The Alquist-Priolo Earthquake Fault Zoning Act was passed by the California Legislature to mitigate the hazard of surface faulting to structures. The Act's main purpose is to prevent the construction of buildings used for human occupancy on the surface trace of active faults. The Act addresses only the hazard of surface fault rupture and is not directed toward other earthquake hazards. Local agencies must regulate most development in fault zones established by the State Geologist. Before a project can be permitted in a designated Alquist-Priolo Fault Study Zone, cities and counties must require a geologic investigation to demonstrate that proposed buildings would not be constructed across active faults.

# California Seismic Hazards Mapping Act

The California Seismic Hazards Mapping Act of 1990 (PRC §§ 2690–2699.6) addresses seismic hazards other than surface rupture, such as liquefaction and induced landslides. The Seismic Hazards Mapping Act specifies that the lead agency for a project may withhold development permits until geologic or soils investigations are conducted for specific sites and mitigation measures are incorporated into plans to reduce hazards associated with seismicity and unstable soils.

# National Pollutant Discharge Elimination System Permit

The SWRCB administers regulations and permitting for the USEPA (55 CFR 47990) for pollution generated from stormwater under the NPDES. There are nine RWQCBs that implement the SWRCB's jurisdiction and require that an operator of any construction activities with ground disturbances of 1.0 acre or more obtain a Construction General Permit through the NPDES Stormwater Program. The Project Site is within the jurisdiction of the CVRWQCB. The Construction General Permit requires that the implementation of best management practices (BMP) be employed to reduce sedimentation into

surface waters and control erosion. The preparation of a SWPPP addresses control of water pollution that includes the effects of sediments in the water during construction activities. These elements are further explained within **Section 3.11**.

### California Building Standards Code

The State provides minimum standards for building design through the California Building Standards Code (CBC) (CCR Title 24). Where no other building codes apply, Chapter 29 regulates excavation, foundations, and retaining walls. The CBC also applies to building design and construction in the State and is based on the International Building Code used widely throughout the country (generally adopted on a state-by-state or district-by-district basis). The CBC has been modified for California conditions with numerous more detailed and/or more stringent regulations.

#### Roseville General Plan

Applicable City General Plan goals, policies, and objectives include:

#### Safety Element

- Goal SAFE 1.1 Minimize injury and property damage due to seismic activity and geologic hazards.
- Policy SAFE 1.2 Continue to mitigate the potential impacts of geologic hazards through building plan review.
- Policy SAFE 1.3 Minimize soil erosion and sedimentation through suitable building placement, maximum lot coverage standards, context-sensitive designs, and appropriate construction techniques.

### **Environmental Setting**

#### **Regional Setting**

The Project Site is located in the Great Valley geomorphic province (Province) of California (DOC, 2002). The Province lies between the Coastal Ranges and Sierra Nevada provinces in California and stretches from Redding to the north and continues south to Bakersfield. The Great Valley is an alluvial plain that is approximately 50 miles wide and 400 miles long where sediment has been deposited almost continually for roughly 160 million years. The major topographic feature in the Sacramento Valley is a volcanic remnant, the Sutter Buttes, rising approximately 1,980 feet above the surrounding valley floor. The Sutter Buttes are located approximately 42 miles north of the City. Other significant features are the Sierra Nevada Mountain Range to the east and the Coast Mountain Range to the west.

### Site Topography

The topography of the Project Site is relatively flat, with elevation ranging from approximately 90 feet to 100 feet amsl. According to CGS's Geologic Map of California, the dominant rock type in the vicinity of the Project Site is Type QPc, which is a Pliocene-Pleistocene period type characterized by Pliocene and/or Pleistocene sandstone, shale, and gravel deposits (DOC, 2015a). In addition, there are no mapped landslides or landslide features on the Project Site (DOC, 2015b).

#### Seismicity and Fault Zones

The Project Site is located in a relatively moderate seismic hazard area (USGS, 2018). The Alquist-Priolo Act defines active faults as those that have shown seismic activity during the Holocene period, approximately the past 11,000 years, while potentially active faults are those that have shown activity within the Quaternary period, or the past 1.8 million years. The closest faults to the Project Site are a complex of faults near Auburn, California approximately 20 miles east of the Project Site, which include the Deadmand Fault, Maidu Fault, and Bearn Mountain Fault Zone (DOC, 2015c).

### Soils

Soil types on the Project Site primarily consist of Cometa-Fiddyment complex and Cometa-Ramona sandy loams which are soil types typical of areas with low slopes and are well-drained (**Figure 3-3**; NRCS, 2022). A soil type's potential to induce electrochemical or chemical action that corrodes or weakens concrete is known as "risk of corrosion." The rate of corrosion of concrete is based mainly on the sulfate and sodium content, texture, moisture content, and acidity of the soil. Both soil types on the Project Site have a low corrosion rating.

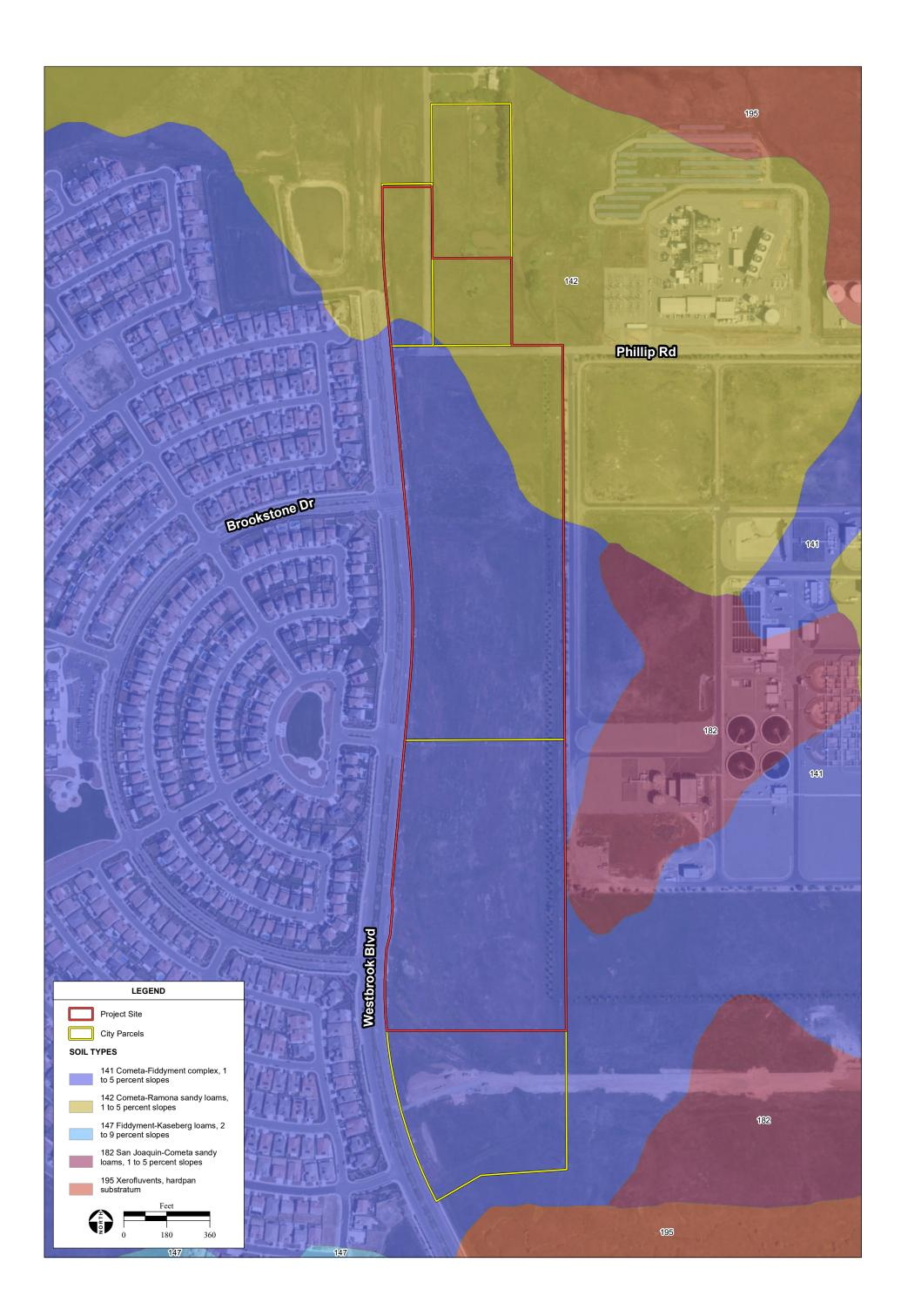
Liquefaction is the sudden loss of soil strength caused by seismic forces acting on water-saturated, granular soil, leading to a "quicksand" condition generating various types of ground failure. Soils comprised of sand and sandy loams that are in areas with high groundwater tables or high rainfall are subject to liquefaction. Soils on the Project Site are well drained and the groundwater table is deep; therefore, there is a low risk of liquefaction at the Project Site (NRCS, 2022). Expansive soils normally have a high clay and water content, and a high shrink-swell potential, with a plasticity index of 15 or greater. The primary soils on the Project Site have a plasticity index of 9.1% or less, which suggests that the soils are not susceptive to expansion (NRCS, 2022).

# 3.8.3 DISCUSSION OF IMPACTS

# Question A

Would the project: Directly or indirectly cause potential substantial adverse effects, including the risk of loss, injury, or death involving ((i) Rupture of a known earthquake fault, as delineated on the most recent Alquist-Priolo Earthquake Fault Zoning Map, issued by the State Geologist for the area or based on other substantial evidence of a known fault. Refer to Division of Mines and Geology Special Publication 42; ii) Strong seismic ground shaking; iii) Seismic-related ground failure, including liquefaction; iv) Landslides?

**No New Impact**. Although the Project Site is located in an area that may be subject to seismic ground shaking in the future, there are no mapped surface faults on the Project Site that would have the potential to rupture (DOC, 2021a). The closest faults to the Project Site are a complex of faults near Auburn, California approximately 20 miles east of the Project Site, which include the Deadmand Fault, Maidu Fault, and Bearn Mountain Fault Zone (DOC, 2015c). Although seismic ground shaking could occur, as noted in the WRSP EIR (refer to Section 4.6 of the WRSP EIR), compliance with the CBC would require seismic design response spectrum to be established and incorporated into the design of all new structures. Any new structures and utilities would be designed to withstand seismic forces per CBC



SOURCE: USDA NRCS Soil Survey of Placer County, updated 9/3/2021; Placer County Parcels, 2018; City of Roseville aerial photograph, 4/22/2019; Montrose Environmental, 6/20/2022

Roseville Regional Sports Complex Project Subsequent IS/MND / 221578

**Figure 3-3** Soil Types requirements. Therefore, these construction standards would minimize the seismic ground shaking effects on developed structures to a less-than-significant level. The WRSP EIR discussed the potential for impacts to geology and soils and concluded that the WRSP would not result in any significant impacts to geology and soils, and therefore no mitigation was required. The WRSP EIR indicated that compliance with existing regulations and permit requirements would be sufficient to avoid impacts related to these issues. This conclusion remains appropriate for the Proposed Project because there is no new information indicating that geologic conditions are different than previously understood. No new impact would occur when compared to the WRSP EIR.

# Question B

#### Would the project: Result in substantial soil erosion or the loss of topsoil?

**No New Impact**. Construction of the Proposed Project would involve grading and earth moving activities, as well as construction of various components. Construction would result in the temporary disturbance of soil and would expose disturbed areas to potential storm events, which could generate accelerated runoff, localized erosion, and sedimentation. Construction activities could exacerbate soil erosion and result in the loss of topsoil; this is a potentially significant impact. However, the Proposed Project would be required to comply with the NPDES Construction General Permit and prepare a SWPPP, as discussed in **Section 3.11**. This includes limiting ground disturbance areas, restoring disturbed areas to pre-construction contours, installing erosion control measures, and revegetating. Coverage under the NPDES Construction General Permit and adherence to a SWPPP would ensure that potential impacts resulting from soil erosion or the loss of topsoil would be reduced to a less-than-significant level. Additionally, the Proposed Project includes an Erosion and Sediment Control Plan, which ensures that the Proposed Project would implement and incorporate City's BMPs related to erosion (refer to Sheet L2.1 of **Attachment B**). Additionally, the Proposed Project is a less intensive footprint and use than originally proposed under the WRSP EIR and represents a smaller project site area (approximately 51 acres as opposed to 75.15 acres). No new impact would occur when compared to the WRSP EIR.

# **Question C**

Would the project: Be located on a geologic unit or soil that is unstable, or that would become unstable as a result of the project, and potentially result in on- or off-site landslide, lateral spreading, subsidence, liquefaction or collapse?

**No New Impact**. As described above, soils on the Project Site are well-drained and the groundwater table is deep; therefore, there is a low risk of liquefaction at the Project Site. Furthermore, the Project Site is not located on an unstable geologic unit or soil (NRCS, 2022). Therefore, the Proposed Project would not expose people or structures to substantial adverse effects from liquefaction, landslides, or unstable geologic units or soils; no new impact would occur when compared to the WRSP EIR.

# Question D

Would the project: Be located on expansive soil, as defined in Table 18-1-B of the Uniform Building Code (1994), creating substantial direct or indirect risks to life or property?

**No New Impact**. Expansive soils normally have a plasticity index of 15 or greater. The primary soils on the Project Site have a plasticity index of 9.1% or less, which suggests that the soils are not susceptive to expansion (NRCS, 2022). Additionally, development of any structures on the Project Site would be required to comply with the CBC, which would ensure risks related to potentially expansive soils are reduced. Therefore, the Proposed Project would not create a substantial direct or indirect risk to life or property due to expansive soils; no new impact would occur when compared to the WRSP EIR.

## **Question E**

Would the project: Have soils incapable of adequately supporting the use of septic tanks or alternative wastewater disposal systems where sewers are not available for the disposal of wastewater?

**No New Impact**. The Proposed Project does not include the installation of septic tanks but would rather connect to the City sewer system. No new impacts would occur when compared to the WRSP EIR.

## Question F

Would the project: Directly or indirectly destroy a unique paleontological resource or site or unique geologic feature?

**No New Impact**. As described in **Section 3.6**, no paleontological resources were observed within the Project Site. However, there is always the potential, however remote, that previously unknown unique paleontological resources or sites could be encountered during subsurface construction activities. This is a potentially significant impact. In the event that paleontological resources or sites are found, MM 4.8-1, MM 4.8-2, MM 4.8-10, and MM 4.8-11 of the WRSP EIR would ensure that the Proposed Project would not directly or indirectly destroy a unique paleontological resource, site, or human remains. Furthermore, no unique geological features are present on the Project Site. After implementation of mitigation measures, impacts to paleontological resources would be less than significant. No new impacts would occur that would require additional mitigation.

## **Cumulative Impacts**

**Less than Significant impact with Additional Mitigation**. Implementation of the Proposed Project and other potential cumulative projects in the region could result in increased erosion and soil hazards, expose additional structures and people to seismic hazards, and potentially damage unique paleontological resources or sites. These impacts are mitigatable with implementation of construction-period erosion control programs, standard seismic safety measures incorporated in building design, and procedures for inadvertent paleontological discoveries. The Proposed Project would incorporate WRSP EIR MM 4.8-1, MM 4.8-2, MM 4.8-10, and MM 4.8-11 to ensure a less than significant effect; therefore, the Proposed Project's contribution to potential cumulative impacts would be less than significant.

## 3.8.4 MITIGATION MEASURES

The Proposed Project would not result in any new potentially significant impact to geological resources not already analyzed in the WRSP EIR. Therefore, no new mitigation measures would be necessary.

# 3.9 GREENHOUSE GAS EMISSIONS

## 3.9.1 Environmental Checklist

Greenhouse Gas Emissions	New Significant Impact	Substantially More Severe Significant Impact	Less-Than- Significant Impact with Additional Mitigation	No New Impact
Would the project:				
a) Generate GHG emissions, either directly or indirectly, that may have a significant impact on the environment?				$\boxtimes$
b) Conflict with an applicable plan, policy or regulation adopted for the purpose of reducing the emissions of GHGs?				

# 3.9.2 **Setting**

## **Regulatory Setting**

The following regulatory background gives context to the issues of climate change and importance to reducing GHGs in California.

#### State and Local

#### Assembly Bill 1493

Signed by the California Governor in 2002, AB 1493 requires that CARB adopt regulations requiring a reduction in GHG emissions emitted by cars in the State. AB 1493 is intended to apply to 2009 and newer vehicles. On June 30, 2009, the USEPA granted a necessary CAA waiver for California to implement AB 1493.

#### Executive Order S-3-05

Executive Order (EO) S-3-05 was signed by the California Governor on June 1, 2005 and established the following State-wide emission reduction targets:

- Reduce GHG emissions to 2000 levels by 2010.
- Reduce GHG emissions to 1990 levels by 2020.
- Reduce GHG emissions to 80% below 1990 levels by 2050.

EO S-3-05 created a Climate Action Team (CAT) headed by the California Environmental Protection Agency that included several other State agencies. The CAT is tasked by EO S-3-05 with outlining the effects of climate change on California and recommending an adaptation plan, as well as creating a strategy to meet the emission reduction targets.

### California Global Warming Solutions Act of 2006 (AB-32)

Signed by the California Governor on September 27, 2006, AB 32 codifies a key requirement of EO S-3-05, specifically the requirement to reduce GHG emissions in California to 1990 levels by 2020. AB 32 tasks CARB with monitoring State sources of GHGs and designing emission reduction measures to comply with emission reduction requirements. However, AB 32 also continues the efforts of the CAT to meet the requirements of EO S-3-05 and states that the CAT should coordinate overall State climate policy.

To accelerate the implementation of emission reduction strategies, AB 32 requires that CARB identify a list of discrete early action measures that can be implemented relatively quickly. In October 2007, CARB published a list of early action measures that it estimated could be implemented and would serve to meet about 25% of the required 2020 emissions reductions (CARB, 2007). To assist CARB in identifying early action measures, the CAT published a report in April 2007 that updated their 2006 report and identified strategies for reducing GHG emissions (USEPA, 2007). In its October 2007 report, CARB cited the CAT strategies and other existing strategies that can be utilized to achieve the remainder of the emissions reductions (CARB, 2007). AB 32 requires that CARB prepare a comprehensive "scoping plan" that identifies all strategies necessary to fully achieve the required 2020 emissions reductions. Consequently, in December 2008, CARB released its scoping plan to the public; the plan was approved by CARB on December 12, 2008. An update to the Climate Change Scoping Plan occurred on May 22, 2014 and included new strategies and recommendations to ensure reduction goals of near-term 2020 are met with consideration of current climate science.

A second update to the Climate Change Scoping Plan was adopted on December 14, 2017. The 2017 Scoping Plan Update addresses the 2030 target established by SB 32, as discussed below, and establishes a proposed framework of action for California to meet a 40% reduction in GHG by 2030 compared to 1990 levels. The key programs that the 2017 Scoping Plan Update builds on include the Cap-and-Trade Regulation, the Low Carbon Fuel Standard, an increase in the use of renewable energy in the State, and a reduction of methane emissions from agricultural and other wastes (CARB, 2017).

#### Executive Order S-01-07

EO S-01-07 was signed by the California Governor on January 18, 2007. It mandates a State-wide goal to reduce the carbon intensity of transportation fuels by at least 10% by 2020. This target reduction was identified by CARB as one of the AB 32 early action measures in the October 2007 report (CARB, 2007).

#### Senate Bill 375

SB 375 was approved by the California Governor on September 30, 2008. SB 375 provides for the creation of a new regional planning document called a "Sustainable Communities Strategy" (SCS). An SCS is a blueprint for regional transportation infrastructure and development that is designed to reduce GHG emissions from cars and light trucks to target levels set by CARB for 18 regions throughout California. Each of the various metropolitan planning organizations must prepare an SCS that is included in their respective regional transportation plan. An SCS influences transportation, housing, and land use planning. CARB then determines whether the SCS will achieve regional GHG emissions reduction goals.

#### Senate Bill 605

On September 21, 2014, the California Governor signed SB 605 that requires CARB to complete a comprehensive strategy to reduce emissions of short-lived climate pollutants in the State no later than January 1, 2016. As defined in the statute, short-lived climate pollutant means "an agent that has a relatively short lifetime in the atmosphere, from a few days to a few decades, and a warming influence on the climate that is more potent than that of carbon dioxide." SB 605, however, does not prescribe specific compounds as short-lived climate pollutants or add to the list of GHGs regulated under AB 32. In developing the strategy, CARB completed an inventory of sources and emissions of short-lived climate pollutants in the State based on available data, identified research needs to address any data gaps, identified existing and potential new control measures to reduce emissions, and prioritized the development of new measures for short-lived climate pollutants that offer co-benefits by improving water quality or reducing other air pollutants that impact community health and benefit disadvantaged communities.

The final strategy released by CARB in March 2017 focuses on methane (CH<sub>4</sub>), black carbon, and fluorinated gases, particularly hydrofluorocarbons (HFC), as important short-lived climate pollutants. The final strategy recognizes emission reduction efforts implemented under AB 32 (e.g., refrigerant management programs) and other regulatory programs (e.g., in-use diesel engines and solid waste diversion). The measures identified in the final strategy and their expected emission reductions will feed into the update to the CARB Scoping Plan.

### Executive Order B-30-15

EO B-30-15 was signed by the California Governor on April 29, 2015. It sets interim GHG targets of 40% below 1990 by 2030, to ensure California will meet its 2050 targets set by EO S-3-05. It also directs CARB to update the Climate Change Scoping Plan. The 2030 Target Scoping Plan Concept Paper was released on June 17, 2016.

## Senate Bill 350

SB 350 codifies the GHG targets for 2030 set by EO B-30-15. To meet these goals, SB 350 also raises the California RPS from 33% renewable generation by 2020 to 50% renewable generation by December 31, 2030.

## Senate Bill 32

Additionally, SB 32, signed in 2016, further strengthens AB 32 with goals of reducing GHG emissions to 40% below 1990 levels by 2030. Based on GHG emissions inventory data compiled by CARB through 2017 and the emission limit of 431 million metric tons (MT) of carbon dioxide equivalents (CO<sub>2</sub>e) established in the Intergovernmental Panel on Climate Change (IPCC) Fourth Assessment Report, California emission reduction goals for near-term 2020 will be met.

## California Renewable Portfolio Standards - SB 1078, SB 350, and SB 100

The California RPS Program was established in 2002 by SB 1078 and requires retail sellers of electricity, including investor-owned utilities and community choice aggregators, to provide a certain percentage of their supply from renewable sources. The initial requirement was for at least 20% of electricity retail sales to be served by renewable resources by 2017. The RPS program was accelerated in 2015 with

SB 350 which mandated a 50% RPS by 2030. In 2018, SB 100 was signed into law, which again increased the RPS to 60% by 2030 and requires all electricity in the State to come from carbon-free resources by 2045.

### Title 20 Appliance Efficiency Regulations

California's Appliance Efficiency Regulations, CCR Title 20, contain standards for both federally regulated appliances and non-federally regulated appliances. The regulations are updated regularly to allow consideration of new energy efficiency technologies and methods. The current standards were adopted by the CEC in 2018. The standards outlined in the regulations apply to appliances that are sold or offered for sale in California. More than 23 different categories of appliances are regulated, including refrigerators, freezers, water heaters, washing machines, dryers, air conditioners, pool equipment, and plumbing fittings.

### California Energy Efficiency Standards (Title 24)

The State regulates energy consumption under Title 24 Building Standards Code, Part 6 of the CCR (also known as the CEC). The Title 24 Building Energy Efficiency Standards were developed by the CEC and apply to energy consumed for heating, cooling, ventilation, water heating, and lighting in new residential and non-residential buildings. The CEC is updated every three years, with the most recent iteration (2016) effective as of January 1, 2017, and the next version (2019) planned to go into effect on January 1, 2020. The CEC's long-term vision is that future updates to the CEC will support zero-net energy for all new single-family and low-rise residential buildings by 2020 and new high-rise residential and non-residential buildings by 2030.

### California Green Building Standards Code

Title 24 Building Standards Code, Part 11 of the CCR is referred to as the CALGreen Code. The purpose of the CALGreen Code is to improve public health, safety, and general welfare by enhancing the design and construction of buildings through the use of building concepts having a positive environmental impact and encouraging sustainable construction practices in the following categories: 1) planning and design; 2) energy efficiency; 3) water efficiency and conservation; 4) material conservation and resource efficiency; and 5) environmental air quality. Refer to **Section 3.7** for additional information on Title 24 requirements.

### **CEQA Guidelines**

To evaluate the impacts of projects on global climate change, the PCAPCD has established significance thresholds for GHG emissions. Significance thresholds used in this analysis are from the PCAPCD document *Placer County Air Pollution Control District Policy – Review of Land Use Projects Under CEQA* (PCAPCD, 2021). The PCAPCD GHG emissions thresholds are shown in **Table 3-6**.

	BRIGHT-LINE THRESHOLD					
	10,000 N	IT CO₂e/yr				
	EFFICIENC	Y MATRIX				
Resid	dential	Non-Res	idential			
Urban	Rural	Urban	Rural			
MT CO	₂e/capita	MT CO <sub>2</sub> e/1,000 sf				
4.5	5.5	26.5 27.3				
	DE MINII	MIS LEVEL				
	1,100 M <sup>-</sup>	⊺ CO₂e/yr				
Note: CO <sub>2</sub> e = carbon dioxide equivalent; MT = metric ton; sf = square foot						
Source: PCAPCD, 2	021					

#### TABLE 3-6. PCAPCD CEQA GHG THRESHOLDS OF SIGNIFICANCE

The PCAPCD Policy notes the following in describing how each of the thresholds should be applied:

- 1. Bright-line threshold of 10,000 MT of CO<sub>2</sub>e per year for the construction and operational phases of land use projects as well as the stationary source projects,
- 2. De minimis level for the operational phases of 1,100 metric tons of CO<sub>2</sub>e per year, and
- 3. Efficiency matrix for the operational phase of land use development projects when emissions exceed the *de minimis* level.

## **Environmental Setting**

"Global warming" and "climate change" are common terms used to describe the increase in the average temperature of the earth's near-surface air and oceans since the mid-20th century. Natural processes and human actions have been identified as impacting climate. The IPCC has concluded that variations in natural phenomena such as solar radiation and volcanoes produced most of the warming from pre-industrial times to 1950 and had a small cooling effect afterward. Since the 19th century however, increasing GHG concentrations resulting from human activity such as fossil fuel combustion, deforestation, and other activities are believed to be a major factor in climate change. GHGs in the atmosphere naturally trap heat by impeding the exit of solar radiation that has hit the earth and is reflected back into space—a phenomenon sometimes referred to as the "greenhouse effect." Some GHGs occur naturally and are necessary to keep the earth's surface inhabitable. However, increases in the concentrations of these gases in the atmosphere during the last 100 years have trapped solar radiation and decreased the amount that is reflected back into space, intensifying the natural greenhouse effect and resulting in the increase of global average temperature.

 $CO_2$ ,  $CH_4$ , nitrous oxide (N<sub>2</sub>O), HFC, perfluorocarbons (PFC), and sulfur hexafluoride (SF<sub>6</sub>) are the principal GHGs. When concentrations of these gases exceed historical concentrations in the atmosphere, the greenhouse effect is intensified.  $CO_2$ ,  $CH_4$ , and N<sub>2</sub>O occur naturally and are also generated through human activity. Emissions of  $CO_2$  are largely by-products of fossil fuel combustion, whereas  $CH_4$  results from off-gassing, natural gas leaks from pipelines and industrial processes, and incomplete combustion associated with agricultural practices, landfills, energy providers, and other industrial facilities. Other human-generated GHGs include fluorinated gases such as HFCs, PFCs, and SF<sub>6</sub>, which have much higher heat-absorption potential than  $CO_2$  and are byproducts of certain industrial processes.

CO<sub>2</sub> is the reference gas for climate change and is the GHG emitted in the highest volume. The effect that each GHG has on global warming is the product of the mass of their emissions and their global warming potential (GWP). GWP indicates how much a gas is predicted to contribute to global warming relative to how much warming would be predicted to be caused by the same mass of CO<sub>2</sub>. For example, CH<sub>4</sub> and N<sub>2</sub>O are substantially more potent GHGs than CO<sub>2</sub>, with GWPs of approximately 30 and approximately 275 times that of CO<sub>2</sub>, which has a GWP of 1.

In emissions inventories, GHG emissions are typically reported as MT of  $CO_2e$ .  $CO_2e$  is calculated as the product of the mass emitted by a given GHG and its specific GWP. While  $CH_4$  and  $N_2O$  have much higher GWPs than  $CO_2$ ,  $CO_2$  is emitted in higher quantities and accounts for the majority of GHG emissions in  $CO_2e$ , both from commercial developments and human activity.

# 3.9.3 DISCUSSION OF IMPACTS

Given the global nature of climate change impacts, individual project impacts are most appropriately addressed in terms of the incremental contribution to global cumulative impacts. This approach is consistent with the view articulated by the IPCC *Change Fifth Assessment Report* (IPCC, 2014). Therefore, this analysis is of the cumulative impacts related to climate change.

The 2004 WRSP EIR did not address climate change or GHG emissions because CEQA did not require such analysis at the time the WRSP EIR was certified and the WRSP was approved. However, potential impacts to GHG emissions do not constitute "new information of substantial importance" as defined by CEQA *Guidelines* § 15162, as GHG emissions were known as potential environmental issues before 2004, when the original WRSP EIR was certified. Nonetheless, a Proposed Project-specific analysis using CalEEMod was performed, with results informing the CEQA analysis below.

## Methodology

The Proposed Project's construction-related and operational GHG emissions were estimated using CalEEMod. CalEEMod is a State-wide model designed to provide a uniform platform for government agencies, land use planners, and environmental professionals to quantify GHG emissions from land use projects. The model quantifies direct GHG emissions from construction and operation (including vehicle use), as well as indirect GHG emissions, such as GHG emissions from energy use, solid waste disposal, vegetation planting and/or removal, and water use. The site-specific inputs and assumptions used for the purposes of GHG emissions modeling are listed in **Section 3.4.3**.

If Proposed Project-related GHG emissions exceed the thresholds listed in **Table 3-6** above, the Proposed Project is considered to have a significant impact on GHG emissions, and measures to reduce or offset the GHG emissions should be considered. Measures that reduce the amount of GHG emissions to less than the thresholds are considered to reduce the impact to less-than-significant levels.

## Questions A and B

Would the project: Generate greenhouse gas emissions, either directly or indirectly, that may have a significant impact on the environment; or Conflict with an applicable plan, policy or regulation adopted for the purpose of reducing the emissions of GHGs?

### Construction

**No New Impact**. Construction of the Proposed Project would emit GHG emissions primarily from the combustion of diesel fuel in heavy equipment. As shown in **Table 3-7** below, GHG emissions associated with construction of the Proposed Project are estimated to be a maximum of 307 MT CO<sub>2</sub>e/year. GHG emissions generated by construction of the Proposed Project would be less than the Bright-line Threshold of 10,000 MT CO<sub>2</sub>e per year adopted by the PCAPCD (refer to **Table 3-6**). Therefore, this impact is considered less than significant, and no mitigation measures would be required. No new impact related to construction GHG emissions would occur when compared to the WRSP EIR.

SOURCE	GHG
	MT OF CO <sub>2</sub> E
2023 – Phase 1 Construction	307
2024 – Phase 1 Construction	187
2025 – Phase 2 Construction	284
2026 – Phase 2 Construction	100
Highest GHG Emission Year	307
PCAPCD Thresholds	10,000
Exceeds PCAPCD Threshold?	No
Note: CO <sub>2</sub> e = carbon dioxide equivalent; GHG = greenho PCAPCD = Placer County Air Pollution Control District Source: Attachment E	ouse gas; MT = metric ton;

TABLE 3-7	CONSTRUCTION	<b>GHG EMISSIONS</b>
-----------	--------------	----------------------

### Operation

**No New Impact**. Operation of the Proposed Project would result in GHG emissions from area, energy, and mobile sources. As shown in **Table 3-8**, the Proposed Project would result in approximately 2,221 MT of  $CO_2e$  per year.

SOURCE	GHG
Phase 1 Operation	1,792 MT CO₂e/year
Phase 2 Operation	429 MT CO <sub>2</sub> e/year
Total Project-Related GHG Emissions	2,221 MT CO₂e/year

#### TABLE 3-8. OPERATIONAL GHG EMISSIONS

PCAPCD de minimis Threshold	1,100 MT CO₂e/year			
Exceed PCAPCD De Minimis Threshold?	Yes			
Total Project Area <sup>1</sup>	800 ksf			
Total Project GHG Efficiency	2.8 (MT CO₂e/ksf)			
PCAPCD GHG Efficiency Threshold	26.5 (MT CO₂e/ksf)			
Exceed PCAPCD GHG Efficiency Threshold	No			
Notes: <sup>1</sup> Estimated square footage of soccer fields in thousand square feet (ksf). CO <sub>2</sub> e = carbon dioxide equivalent; GHG = greenhouse gas; MT = metric ton; PCAPCD = Placer County Air Pollution Control District				
Source: Attachment E				

GHG emissions generated by operation of the Proposed Project would be greater than the 1,100 MT CO<sub>2</sub>e per year *de minimis* level significance threshold adopted by PCACPD. However, as described in the PCAPCD CEQA Handbook, a land use project with GHG operational emissions between 1,100 MT and 10,000 MT of CO<sub>2</sub>e per year can still be found less than cumulatively considerable when the results of the project's related efficiency analysis meet one of conditions in the efficiency matrix for that applicable land use setting and land use type. As described above, the PCAPCD efficiency threshold for non-residential urban projects is 26.5 MT of CO<sub>2</sub>e per 1,000 sf. As shown in **Table 3-8**, using the estimated square footage of the soccer fields, which represents a conservative analysis of the total GHG efficiency compared to the larger Project Site, the Proposed Project has a GHG efficiency of 2.8 MT of CO<sub>2</sub>e per 1,000 sf. Therefore, the Proposed Project would not generate GHG emissions, either directly or indirectly, that may have a significant impact on the environment or conflict with an applicable plan, policy, or regulation adopted for the purpose of reducing the emissions of GHGs. The Proposed Project's contribution to cumulative effects associated with climate change is considered less than significant, and no new impact would occur when compared to the WRSP EIR.

## **Cumulative Impacts**

**No New Impact**. Under CEQA, GHG impacts are exclusively cumulative impacts because no single project could, by itself, result in a substantial change in climate (CEQA *Guidelines* § 15064.4(b). Therefore, the evaluation of GHG impacts presented above evaluates whether the Proposed Project would make a considerable contribution to cumulative climate change effects. No new impact would occur when compared to the WRSP EIR.

# 3.9.4 MITIGATION MEASURES

The Proposed Project would not result in any new potentially significant impact regarding GHG emissions not already analyzed in the WRSP EIR. Therefore, no new mitigation measures would be necessary.

# 3.10 HAZARDS AND HAZARDOUS MATERIALS

## 3.10.1 Environmental Checklist

	HAZARDS AND HAZARDOUS MATERIALS	New Significant Impact	Substantially More Severe Significant Impact	Less-Than- Significant Impact with Additional Mitigation	No New Impact
Wo	uld the project:				
a)	Create a significant hazard to the public or the environment through the routine transport, use, or disposal of hazardous materials?				
b)	Create a significant hazard to the public or the environment through reasonably foreseeable upset and accident conditions involving the release of hazardous materials into the environment?				
c)	Emit hazardous emissions or handle hazardous or acutely hazardous materials, substances, or waste within one-quarter mile of an existing or proposed school?				
d)	Be located on a site which is included on a list of hazardous materials sites compiled pursuant to Government Code § 65962.5 and, as a result, would it create a significant hazard to the public or the environment?				
e)	For a project located within an airport land use plan or, where such a plan has not been adopted, within two miles of a public airport or public use airport, would the project result in a safety hazard or excessive noise for people residing or working in the project area?				
f)	Impair implementation of or physically interfere with an adopted emergency response plan or emergency evacuation plan?				
g)	Expose people or structures, either directly or indirectly, to a significant risk of loss, injury or death involving wildland fires?				

## 3.10.2 **Setting**

## **Regulatory Setting**

## Definition of Hazardous Material

A material is considered hazardous if it appears on a list of hazardous materials prepared by a federal, State, or local agency, or if it has characteristics defined as hazardous by such an agency. A hazardous material is defined in Title 22 of the CCR as:

> A substance or combination of substances which, because of its quantity, concentration, or physical, chemical or infectious characteristics, may either (1) cause, or significantly contribute to, an increase in mortality or an increase in serious irreversible, or incapacitating reversible, illness; or (2) pose a substantial present or potential hazard to human health or environment when improperly treated, stored, transported or disposed of or otherwise managed (CCR, Title 22, Section 66260.10).

### Department of Toxic Substances Control

The California Department of Toxic Substances Control (DTSC) regulates the generation, transportation, treatment, storage, and disposal of hazardous waste under the Resource Conservation and Recovery Act and the State Hazardous Waste Control Law. Both laws impose "cradle-to-grave" regulatory systems for handling hazardous waste in a manner that protects human health and the environment.

## California Occupational Safety and Health Administration

California Occupational Safety and Health Administration (Cal/OSHA) assumes primary responsibility for developing and enforcing workplace safety regulations in the State. Cal/OSHA regulations concerning the use of hazardous materials in the workplace, as detailed in Title 8 of the CCR, include requirements for safety training, availability of safety equipment, accident and illness prevention programs, hazardous substance exposure warnings, and emergency action and fire prevention plan preparation.

Cal/OSHA enforces hazard communication program regulations that contain training and information requirements, including procedures for identifying and labeling hazardous substances, communicating hazard information related to hazardous substances and their handling, and preparation of health and safety plans to protect workers and employees at hazardous waste sites. The hazard communication program requires that Safety Data Sheets be available to employees and that employee information and training programs be documented.

## Regional Water Quality Control Board

The SWRCB and RWQCBs also regulate hazardous substances, materials, and wastes through a variety of State statutes including, for example, the Porter Cologne Water Quality Control Act, CA Water Code § 13000 et seq., and the underground storage tank cleanup laws (CA Health and Safety Code §§ 25280-25299.8). RWQCBs regulate all pollutant or nuisance discharges that may affect either surface water or groundwater. Any person proposing to discharge waste within any region must file a report of

waste discharge with the appropriate regional board. The Proposed Project is located within the jurisdiction of the CVRWQCB.

### City of Roseville General Plan

Applicable City General Plan goals, policies, and objectives include:

#### Safety Element

Policy SAFE5.1 Require the disclosure, use, storage, and disposal of hazardous materials to comply with local, state, and federal safety standards.

## 3.10.3 DISCUSSION OF IMPACTS

## **Question A**

Would the project: Create a significant hazard to the public or the environment through the routine transport, use, or disposal of hazardous materials?

**No New Impact**. Construction of the Proposed Project would require site preparation activities, such as excavation and grading at the Project Site. During construction, oil, diesel fuel, gasoline, hydraulic fluid, and other liquid hazardous materials could be used. If spilled, these substances could pose a risk to the environment or human health. This is a potentially significant impact. However, the City would be required to obtain coverage under the current NPDES Construction General Permit for construction activities and implement the listed BMPs in a SWPPP during construction, which addresses potential leaks and spills from vehicles and construction equipment. With coverage under the NPDES Construction General Permit and adherence to a SWPPP, potential impacts associated with hazardous materials during construction activities would be less than significant.

Once operational, the Proposed Project would not utilize or store large qualities of hazardous materials. Small amounts of pesticides related to landscaping or diesel fuel to power maintenance equipment may be stored onsite. All operation activities would be required to adhere to local standards set forth by the City, as well as State and federal health and safety requirements that are intended to minimize risk to the public from hazardous materials, such as Cal/OSHA requirements and the California Health and Safety Code. Compliance with these regulations in conjunction with implementation of a SWPPP, would reduce potential exposure of people or the environment to hazardous materials associated with the Proposed Project to a less-than-significant level. No new impacts would occur when compared to the WRSP EIR.

# Question B

Would the project: Create a significant hazard to the public or the environment through reasonably foreseeable upset and accident conditions involving the release of hazardous materials into the environment?

**No New Impact**. As discussed above, construction of the Proposed Project could potentially create a hazard to the public or the environment in the event of an accidental release of hazardous materials into the environment. This is a potentially significant impact. However, the City would be required to obtain coverage under the current NPDES Construction General Permit for construction activities and implement the listed BMPs in a SWPPP during construction, which would mitigate potential impacts from accidental release of hazardous materials. Operation of the Proposed Project would not create a significant hazard to the public. With coverage under the NPDES Construction General Permit and adherence to a SWPPP, potential impacts associated with hazardous materials during construction activities would be less than significant. No new impacts would occur compared to the WRSP EIR.

## Question C

Would the project: Emit hazardous emissions or handle hazardous or acutely hazardous materials, substances, or waste within one-quarter mile of an existing or proposed school?

**No New Impact**. Orchard Ranch Elementary School is located approximately one-quarter mile west of the Project Site. As discussed above, construction of the Proposed Project could potentially create a hazard to the public or the environment in the event of an accidental release of hazardous materials into the environment. This is a potentially significant impact. However, coverage under the NPDES Construction General Permit and adherence to a SWPPP would mitigate potential impacts from accidental release of hazardous materials. Operation of the Proposed Project would not require the use of a substantial amount of hazardous materials. No new impacts would occur when compared to the WRSP EIR.

## Question D

Would the project: Be located on a site which is included on a list of hazardous materials sites compiled pursuant to Government Code § 65962.5 and, as a result, would it create a significant hazard to the public or the environment?

**No New Impact**. The Proposed Project is not located on a site which is included on a list of hazardous materials sites (DTSC, 2022). The Hazardous Waste and Substances Sites (Cortese) List is a planning tool used by the State, local agencies, and developers to comply with CEQA requirements in providing information about the location of hazardous materials release sites. The Cortese List is prepared in accordance with California Government Code § 65962.5. The List of Hazardous Waste and Substances sites from DTSC EnviroStor and the SWRCB GeoTracker databases were reviewed to locate "Cortese List" sites (GeoTracker, 2022). These databases did not indicate any sites located on or in the vicinity of the Project Site. The Proposed Project is not located on a site included on a hazardous materials list and therefore, would not create a significant hazard to the public or the environment. No new impact would occur when compared to the WRSP EIR.

## Question E

For a project located within an airport land use plan or, where such a plan has not been adopted, within two miles of a public airport or public use airport, would the project result in a safety hazard or excessive noise for people residing or working in the project area?

**No New Impact**. The Project Site is not located within an airport land use compatibility zone. No public airports are located within 2 miles of the Project Site. The nearest airports are approximately 8 miles away: McClellan Airport located south of the Project Site and Lincoln Regional Airport is located to the northeast. No new impact would occur when compared to the WRSP EIR.

## Question F

Would the project: Impair implementation of or physically interfere with an adopted emergency response plan or emergency evacuation plan?

**No New Impact**. As described in **Section 3.18.3**, operation of the Proposed Project would not result in inadequate emergency access. The Project Site has been proposed for development since 2004 and has been considered in the City's emergency preparedness planning since that time. Furthermore, the City received confirmation from Mr. Robert Baquera of Roseville Police Department, confirming that the Proposed Project would not interfere with an adopted emergency response or evacuation plan (Baquera, 2022).

Construction of the Proposed Project could result in temporary lane closures. Lane closures, if not properly regulated, could potentially interfere with an adopted emergency response or evacuation plan. This would be a potentially significant impact. However, in accordance with the City's *Construction and Design Standards*, the City would require the construction contractor to implement a Traffic Management Plan prior to initiation of construction activities. The Traffic Management Plan would identify general methods by which construction activities would be managed to minimize traffic delay or impact emergency response routes. Therefore, with implementation of the City's required Traffic Management Plan, the Proposed Project would not interfere with an adopted emergency response plan or emergency evacuation plan in place through the State, County, or City. No new impact would occur when compared to the WRSP EIR.

# Question G

Would the project: Expose people or structures, either directly or indirectly, to a significant risk of loss, injury or death involving wildland fires?

**No New Impact**. The Project Site is not located within a designated fire hazard severity zone. The closest land designated as a moderate/high fire hazard severity zone is in the rural area east of Rocklin approximately 10 miles east of the Project Site (Calfire, 2022). Furthermore, the Project Site does not involve unique slopes or other factors that would exacerbate wildfire risks. The Proposed Project would not expose people or structures to a significant risk of loss, injury, or death involving wildland fires. No new impact would occur when compared to the WRSP EIR.

## **Cumulative Impacts**

**No New Impact**. Hazard-related impacts are site specific (i.e., have the potential to affect only a limited area). Various existing and proposed development infrastructure, including residential, industrial, and public facilities in the vicinity of the Project Site would all involve the storage, use, disposal, and transport of hazardous materials to varying degrees during construction and operations; hazardous materials utilized during construction and operation of the Proposed Project would be minimal and limited to the existing Project Site.

Construction of the Proposed Project could potentially have adverse impacts associated with hazards and hazardous materials. However, coverage under the NPDES Construction General Permit and adherence to a SWPPP would mitigate potential impacts from accidental release of hazardous materials to a less-than-significant level. Reduction of on-site hazardous related impacts, as discussed above, would ensure that construction activities would not result in impacts that would be cumulatively considerable. Additionally, implementation of a Traffic Management Plan through the City's *Construction and Design Standards* would ensure that the Proposed Project would not interfere with an adopted emergency response plan or emergency evacuation plan. Therefore, the Proposed Project would not cumulatively contribute to the interference of such plans.

Operation of the Proposed Project and cumulative projects could result in a cumulative impact if these projects were to result in potential exposure of hazardous materials to sensitive individuals or the general public-at-large, or if additional projects in the vicinity were to include the use or storage of hazardous materials. Because substantial amounts of hazardous materials are not anticipated to be utilized or stored on the Project Site, operation of the Proposed Project would not contribute to cumulatively considerable hazardous impacts.

# 3.10.4 MITIGATION MEASURES

The Proposed Project would not result in any new potentially significant impact involving hazards or hazardous materials not already analyzed in the WRSP EIR. Therefore, no new mitigation measures would be necessary.

# 3.11 HYDROLOGY/WATER QUALITY

## 3.11.1 Environmental Checklist

	HYDROLOGY/WATER QUALITY	New Significant Impact	Substantially More Severe Significant Impact	Less-Than- Significant Impact with Additional Mitigation	No New Impact
Wo	uld the project:				
a)	Violate any water quality standards or waste discharge requirements or otherwise substantially degrade surface or groundwater quality?				
b)	Substantially decrease groundwater supplies or interfere substantially with groundwater recharge such that the project may impede sustainable groundwater management of the basin?				
c)	Substantially alter the existing drainage pattern of the site or area, including through the alteration of the course of a stream or river or through the addition of impervious surfaces, in a manner which would:				
	i) result in a substantial erosion or siltation on- or off-site;				
	<ul> <li>substantially increase the rate or amount of surface runoff in a manner which would result in flooding on- or offsite;</li> </ul>				$\boxtimes$
	<li>iii) create or contribute runoff water which would exceed the capacity of existing or planned stormwater drainage systems or provide substantial additional sources of polluted runoff; or</li>				
	iv) impede or redirect flood flows?				
d)	In flood hazard, tsunami, or seiche zones, risk release of pollutants due to project inundation?				

HYDROLOGY/WATER QUALITY	New Significant Impact	Substantially More Severe Significant Impact	Less-Than- Significant Impact with Additional Mitigation	No New Impact
e) Conflict with or obstruct implementation of a water quality control plan or sustainable groundwater management plan?				

# 3.11.2 **Setting**

### **Regulatory Context**

#### Clean Water Act

The CWA (33 USC §§ 1251-1376), as amended by the Water Quality Act of 1987, is the major federal legislation governing water quality. The objective of the CWA is "to restore and maintain the chemical, physical, and biological integrity of the Nation's waters." Important sections of the Act are as follows:

- Sections 303 and 304 provide for water quality standards, criteria, and guidelines. Under Section 303(d) of the CWA, the USEPA publishes a list every two years of impaired bodies of water for which water quality objectives are not attained. Total Maximum Daily Loads are established for contaminants of concern in order to ensure contamination levels decrease over time.
- Section 401 (Water Quality Certification) requires an applicant for any federal permit that
  proposes an activity, which may result in a discharge to waters of the U.S. to obtain certification
  from the state that the discharge will comply with other provisions of the Act.
- Section 402 establishes the NPDES, a permitting system for the discharge of any pollutant (except for dredged or fill material) into waters of the U.S. This permit program is administered by the SWRCB and is discussed in detail below.
- Section 404 establishes a permit program for the discharge of dredged or fill material into waters of the U.S. This permit program is jointly administered by USACE and the USEPA.

#### Federal Anti-Degradation Policy

The federal Anti-Degradation Policy is part of the CWA (Section 303(d)) and is designed to protect water quality and water resources. The policy directs states to adopt a state-wide policy that includes the following primary provisions: 1) existing instream uses and the water quality necessary to protect those uses shall be maintained and protected; 2) where existing water quality is better than necessary to support fishing and swimming conditions, that quality shall be maintained and protected unless the state finds that allowing lower water quality is necessary for important local economic or social development; and 3) where high-quality waters constitute an outstanding national resource, such as waters of national and state parks, wildlife refuges, and waters of exceptional recreational or ecological significance, that water quality shall be maintained and protected.

### Safe Drinking Water Act

Under the Safe Drinking Water Act (SDWA) (Public Law 93-523), passed in 1974, the USEPA has responsibility of monitoring contaminants of concern in domestic water supplies. Contaminants of concern relevant to domestic water supply are defined as those that pose a public health threat or that alter the aesthetic acceptability of the water. These types of contaminants are regulated by USEPA primary and secondary Maximum Contaminant Levels (MCL). MCLs and the process for setting these standards are reviewed triennially. Amendments to the SDWA enacted in 1986 established an accelerated schedule for setting drinking water MCLs.

### National Pollution Discharge Elimination System

Under Section 402(p) of the CWA, the USEPA established the NPDES to enforce discharge standards from a variety of sources. Both point source and non-point-source pollution is covered under the NPDES. Dischargers in both categories can apply for individual discharge permits or apply for coverage under the General Permits that cover certain qualified dischargers. Point source discharges come from "any discernible, confined, and discrete conveyance," including municipal and industrial wastewater, stormwater runoff, combined sewer overflows, sanitary sewer overflows, and municipal separated storm sewer systems. NPDES permits impose limits on the pollutants discharged based on minimum performance standards or the quality of the receiving water, whichever type is more stringent in a given situation.

### Porter-Cologne Water Quality Control Act

The Porter-Cologne Water Quality Control Act (California Water Code § 13000 et seq.) provides the basis for water quality regulation within California. The Act requires a "Report of Waste Discharge" for any discharge of waste (liquid, solid, or otherwise) to land or surface waters that may impair a beneficial use of surface or groundwater of the State. The RWQCB implements WDRs identified in the Report.

## State Non-Degradation Policy

In 1968, as required under the federal Anti-Degradation Policy described previously, the SWRCB adopted a Non-Degradation Policy aimed at maintaining high quality for waters in California. The Non-Degradation Policy states that the disposal of wastes into state waters shall be regulated to achieve the highest water quality consistent with maximum benefit to the people of the State and to promote the peace, health, safety, and welfare of the people of the State. The policy provides as follows:

- 1. Where the existing quality of water is better than required under existing water quality control plans, such quality would be maintained until it has been demonstrated that any change would be consistent with maximum benefit to the people of the State and would not unreasonably affect present and anticipated beneficial uses of such water.
- Any activity which produces waste or increases the volume or concentration of waste and which discharges to existing high-quality waters would be required to meet WDRs that would ensure 1) pollution or nuisance would not occur and 2) the highest water quality consistent with the maximum benefit to the people of the State would be maintained.

### City of Roseville General Plan

Applicable City General Plan goals, policies, and objectives include:

#### **Open Space and Conservation Element**

- Policy OS3.1 Utilize cost-effective urban run-off controls, including Best Management Practices, such as low impact development and naturalized stormwater management features, to reduce the rate of stormwater runoff and limit urban pollutants from entering the watercourses.
- Policy OS3.6 Where feasible, locate stormwater retention ponds in areas where subsoil is suitable for groundwater recharge.

#### West Roseville Specific Plan

The Resource Management section of the WRSP states that the overall goal of the WRSP mitigation program is no net loss of wetland functions, habitat, and values. To achieve this goal, the WRSP EIR implemented a no net loss mitigation program that would require projects to fully mitigate for impacts to wetlands, and to acquire the appropriate permitting prior to impacting any water of the U.S. or State.

## **Regional Hydrology**

### Watershed

The Project Site is partially within the Pleasant Grove Creek watershed and partially within the Curry Creek watershed (City, 2018). There are no surface waterbodies on the Project Site. A freshwater pond and its associated seasonal wetland and seasonal wetland swale occur north of the northern boundary of the Project Site and flow to the north when drained. These aquatic resources are intended to be avoided as part of project design. Runoff from the Project Site is collected into the City's storm drain system.

### Floodplain

FEMA oversees the delineation of flood zones and the provision of federal disaster assistance. FEMA manages the National Flood Insurance Program and publishes the Flood Insurance Rate Maps, that show the expected frequency and severity of flooding by area, typically for the existing land use and type of drainage/flood control facilities present. The Project Site is not located in a FEMA designated Flood Hazard Zone (FEMA, 2021).

### Groundwater

The Project Site is located in the Sacramento Valley Basin within the Sacramento Valley – North American Sub-basin (CDWR, 2019). This sub-basin drains an area of 548 square miles. A Groundwater Impact Report was drafted to support the WRSP EIR analysis (Appendix M of the WRSP EIR). As stated in Chapter 4 of the WRSP, groundwater is part of the City's water supply planning, but is only used as short-term emergency supply during dry years.

## 3.11.3 DISCUSSION OF IMPACTS

## **Question A**

Would the project: Violate any water quality standards or waste discharge requirements or otherwise substantially degrade surface or groundwater quality?

No New Impact. Construction of the Proposed Project could potentially violate water quality standards or waste discharge requirements, as construction equipment and materials have the potential to result in accidental discharge of pollutants into water resources. This would be a potentially significant impact. Potential pollutants include particulate matter, sediment, oils and greases, concrete, and adhesives. However, the City would be required to obtain coverage under the NPDES Construction General Permit prior to initiation of construction activities. The SWRCB requires that construction sites have adequate control measures to reduce the discharge of sediment and other pollutants to streams to ensure compliance with Section 303 of the CWA. Furthermore, a SWPPP would be developed and approved prior to construction. The SWPPP would include a detailed, site-specific listing of the potential sources of stormwater pollution; pollution prevention measures (erosion and sediment control measures and measures to control non-stormwater discharges and hazardous spills) including a description of the type and location of erosion and sediment control BMPs to be implemented at the Project Site; and a BMP monitoring and maintenance schedule to determine the amount of pollutants leaving the Project Site. The requirement for planned development within the WRSP to obtain coverage under the NPDES Construction General Permit is detailed in Section 4.12.3 of the WRSP EIR. With coverage under the Construction General Permit and adherence to a SWPPP, no new impacts would occur.

Operation of the Proposed Project could potentially introduce contaminants into water resources from stormwater runoff, as parking lots often contain contaminants such as vehicle oil and gasoline. As identified in **Attachment F**, a seasonal wetland and wetland swale are located directly north of the northern Project Site boundary. However, the Proposed Project has been designed to avoid these aquatic features, reduce potential runoff, and includes the development of 25,926 sf of bioremediation (bioswales) planted with filtering vegetation throughout the Project Site, as seen on **Figure 2-4**. The bioremediation areas would provide preliminary filtration of contaminated stormwater runoff before stormwater reaches the water table. Additionally, the Proposed Project includes an Erosion and Sediment Control Plan, which ensures that the Proposed Project would implement and incorporate City BMPs related to erosion, particularly in the vicinity of the nearby wetland area (refer to Sheet L2.1 of **Attachment B**). With coverage under the NPDES Construction General Permit, adherence to a SWPPP, and the Proposed Project's design elements, impacts related to water quality standards would be less than significant.

# Question B

Would the project: Substantially decrease groundwater supplies or interfere substantially with groundwater recharge such that the project may impede sustainable groundwater management of the basin?

**No New Impact**. Water supply for the Proposed Project would be supplied by the City's municipal services and required for general landscaping, restrooms, water fountains, and misting devices. Artificial

turf would be installed; therefore, watering of grass would not be required. Groundwater wells would not be utilized. The Proposed Project is expected to consume approximately 48,360,457 gallons of water per year. Water use for the Proposed Project, including potential groundwater use within the WRSP area, was planned for within the WRSP. Therefore, the Project Site is accounted for in City water planning projections and is not expected to substantially decrease groundwater supplies or use an excessive amount of groundwater over current projections in the WRSP. The City's Environmental Utilities – Engineering Department has confirmed that adequate water supplies exist to serve the demands of the Proposed Project (Hanson, 2022). Furthermore, the Proposed Project includes the development of 25,926 sf of bioremediation areas planted with filtering vegetation, as well as landscaping within the parking lots and throughout the Project Site, which would allow the recharge of groundwater supplies. Refer to Sheet L9.1 of **Attachment B** for a Planting Plan. No new impacts would occur to the groundwater supply or recharge.

# Question C

Would the project: Substantially alter the existing drainage pattern of the site or area, including through the alteration of the course of a stream or river or through the addition of impervious surfaces, in a manner which would: i) result in a substantial erosion or siltation on- or off-site; ii) substantially increase the rate or amount of surface runoff in a manner which would result in flooding on- or offsite; iii) create or contribute runoff water which would exceed the capacity of existing or planned stormwater drainage systems or provide substantial additional sources of polluted runoff; or iv) impede or redirect flood flows?

**No New Impact**. No surface water resources occur on the Project Site; a seasonal wetland and wetland swale are located directly north of the northern Project Site boundary. Grading, cut and fill activities, impervious surfaces, and earth-moving activities associated with construction of the Proposed Project have the potential to result in erosion, siltation, temporary changes to drainage patterns, and contamination of stormwater. This would be a potentially significant impact. However, the City would be required to obtain coverage under the NPDES Construction General Permit prior to initiation of construction activities. Furthermore, a SWPPP would be developed and approved prior to construction. Coverage under the NPDES Construction to reduce the potential for impacts associated with erosion and exceeding water quality thresholds. Implementation of BMPs such as fiber rolls, hay bales, and silt fencing, would reduce the potential for sediment and stormwater runoff containing pollutants from entering receiving waters. The Construction General Permit also includes post-construction performance standards to protect the physical and biological integrity of aquatic ecosystems. With coverage under the Construction General Permit and adherence to a SWPPP, no new impacts would occur.

Additionally, a Drainage Plan has been prepared for the Proposed Project and includes stormwater retention bioremediation areas and connections to the City's storm drain system, which would filter potentially polluted runoff and control stormwater so as to not result in flooding on- or offsite (refer to Sheet L5.1 of **Attachment B**). The Proposed Project also includes an Erosion and Sediment Control Plan,

which ensures that the Proposed Project would implement and incorporate the City's BMPs related to erosion (refer to Sheet L2.1 of **Attachment B**).

## Question D

Would the project: In flood hazard, tsunami, or seiche zones, risk release of pollutants due to project inundation?

**No New Impact**. As described above, the Project Site is not located in a FEMA designated Flood Hazard Zone (FEMA, 2021). The Project Site is relatively flat and is not within a tsunami or seiche zone (DOC, 2021b). No new impact would occur.

# Question E

Would the project: Conflict with or obstruct implementation of a water quality control plan or sustainable groundwater management plan?

**No New Impact**. Section 4.12 of the WRSP EIR details relevant water quality and groundwater policies and regulations, such as the City of Roseville Stormwater Management Program (2004). The Proposed Project, as part of the WRSP, was designed to adhere to relevant policies and plans. The Placer County Water Agency is the lead agency for the West Placer Groundwater Sustainability Plan (GSP), which includes the City of Roseville. The Placer County Board of Supervisors approved the GSP in January 2022. The Proposed Project was included in City's groundwater use projections within the WRSP and would not conflict with the GSP. No new impacts would occur.

# **Cumulative Impacts**

**No New Impact**. The Proposed Project and potential cumulative projects in the vicinity of the Project Site would be required to comply with the NPDES Construction General Permit and prepare SWPPPs, which are intended to reduce the potential for cumulative impacts to water quality during construction. Therefore, impacts on cumulative construction-related water quality effects would be less than significant after compliance with the NPDES Construction General Permit.

Additionally, the Proposed Project would result in minimal new hardscape that would not be cumulatively considerable. The Proposed Project has been designed to control stormwater through stormwater detention and connection to the City's stormwater infrastructure. Because the Proposed Project would not increase flood risks, would not deplete a groundwater basin, and would not place people or structures within an area prone to tsunami or seiche, the Proposed Project would not contribute to these cumulatively considered impacts.

# 3.11.4 MITIGATION MEASURES

The Proposed Project would not result in any new potentially significant impact to hydrology or water resources not already analyzed in the WRSP EIR. Therefore, no new mitigation measures would be necessary.

# 3.12 LAND USE/PLANNING

## 3.12.1 ENVIRONMENTAL CHECKLIST

	LAND USE/PLANNING	New Significant Impact	Substantially More Severe Significant Impact	Less- Than- Significant Impact with Additional Mitigation	No New Impact
Wo	buld the project:				
a)	Physically divide an established community?				$\boxtimes$
b)	Cause a significant environmental impact due to a conflict with any land use plan, policy, or regulation adopted for the purpose of avoiding or mitigating an environmental effect?				

# 3.12.2 **Setting**

## **Regulatory Context**

### City of Roseville General Plan

Applicable City General Plan goals, policies, and objectives include:

#### Parks and Recreation Element

- Goal PR1.1 Provide adequate parkland, recreational facilities, and a wide variety of programs, activities, and educational opportunities using public and private resources.
- Goal PR1.2 Maximize the use of dedicated parklands and open space areas to provide residents with both active/formal/programmable and passive/informal/nonprogrammed recreation opportunities.

#### Land Use Element

Policy LU1.3 Continue to provide a full range of public services and maintain high levels of service for public facilities, services, transportation, open space, and parks and recreation.

## **Environmental Setting**

### **Project Site Land Uses**

The 51-acre Project Site partially spans across four parcels: City APNs 496-020-034-000 (WRSP Parcel W-60B), 496-020-033-000 (WRSP Parcel W-60A), 496-020-032-000 (WRSP Parcel W-50E), 017-101-017-000. Three of the four parcels are located within the WRSP land use plan. The Project Site includes all of APN 496-020-033-000 (25.20 acres – zoned Park and Recreation), all of APN 496-020-032-000 (3.10 acres – zoned Park and Recreation), the southern portion of APN 017-101-017-000 (3.0 acres – zoned Park and Recreation), and the northern portion of

APN 496-020-034-000 (20.2 acres – zoned Light Industrial/Special Area) (**Figure 2-2**). All parcels are currently undeveloped and located within City limits.

## Surrounding Land Uses

Surrounding land uses are comprised of residential, industrial, commercial, and public uses. Lands to the north of the Project Site are zoned Community Commercial (CC). Lands to the west of the Project Site are zoned Low and High Density Residential. Lands to the south of the Project Site are zoned Light Industrial (M1). Lands to the east are zoned Public/Quasi-Public (P/QP) and contain the Pleasant Grove WWTP and REP.

## 3.12.3 DISCUSSION OF IMPACTS

## Question A

Would the project: Physically divide an established community?

**No New Impact**. Projects that have the potential to physically divide an established community typically include new freeways and highways, major arterials streets, and railroad lines. The Proposed Project would not physically divide an established community. No impact would occur, and no new impact would occur compared to the WRSP EIR.

## **Question B**

Would the project: Cause a significant environmental impact due to a conflict with any land use plan, policy, or regulation adopted for the purpose of avoiding or mitigating an environmental effect?

**No New Impact**. As described above, the Project Site is currently zoned Park and Recreation and Light Industrial/Special Area. The City Zoning Code permits the development of a sports complex within this zoning designation. The Proposed Project would not require a Zoning or General Plan amendment. The Proposed Project was planned and anticipated for within the WRSP. The Proposed Project would not conflict with any land use plan, policy, or regulation. The Proposed Project is consistent with applicable goals and policies in the City's General Plan; specifically, Goals PR1.1 and PR1.2 listed earlier in this IS, to provide adequate parkland and recreational facilities, and to provide the public with recreation opportunities. The Proposed Project would be consistent with all applicable land use plans, policies, and regulations, as discussed in each individual environmental impact area analyzed within this Subsequent IS. Therefore, implementation of the Proposed Project would not conflict with any plans, policies, or regulations adopted for the purpose of avoiding or mitigating an environmental effect. No impact would occur, and no new impact would occur when compared to the WRSP EIR.

## **Cumulative Impacts**

**No New Impact**. Potential cumulative projects in the vicinity of the Project Site would be developed in accordance with local and regional planning documents. As described above, the Proposed Project would comply with all zoning requirements and would reflect current land uses in the vicinity of the Project Site. Thus, cumulative impacts associated with land use compatibility are expected to be less

than significant. Additionally, as discussed above, the Proposed Project is consistent with the General Plan land use designations, goals, and policies, and thus would not contribute to the potential for adverse cumulative land use effects.

## 3.12.4 MITIGATION MEASURES

The Proposed Project would not result in any new potentially significant impact to land use/planning issues not already analyzed in the WRSP EIR. Therefore, no new mitigation measures would be necessary.

# 3.13 MINERAL RESOURCES

## 3.13.1 Environmental Checklist

<u>Mineral Resources</u>	New Significant Impact	Substantially More Severe Significant Impact	Less- Than- Significant Impact with Additional Mitigation	No New Impact
Would the project:				
a) Result in the loss of availability of a known mineral resource that would be a value to the region and the residents of the state?				$\boxtimes$
b) Result in the loss of availability of a locally important mineral resource recovery site delineated on a local general plan, specific plan or other land use plan?				

# 3.13.2 **Setting**

## **Regulatory Setting**

Pursuant to the mandate of the Surface Mining and Reclamation Act of 1975 (SMARA), the State Mining and Geology Board designates mineral deposits that have regional, multi-community, or State-wide economic significance. SMARA allows the State Mining and Geology Board (SMGB) to designate and classify lands containing mineral deposits of regional or State-wide significance. Classification of minerals is completed by the State Geologist in accordance with the SMGB's priority list, into four Mineral Resource Zones (MRZ). Lands classified as MRZ-1 are areas where geologic information indicates no signification mineral deposits are present; MRZ-2 indicates areas that contain identified mineral resources; MRZ-3 indicates areas of undetermined mineral resources significance; MRZ-4 indicates areas of unknown mineral resource potential (DOC, 2019).

## **Environmental Setting**

As described in the County's General Plan, Open Space and Conservation element, mineral resources, consisting of sand and gravel, are limited and no mineral extraction operations exist or are anticipated in the future. The WRSP EIR states that there are no known mineral resources within the WRSP area (refer to Section 4.7 of the WRSP EIR).

## 3.13.3 DISCUSSION OF IMPACTS

## Question A

Would the project: Result in the loss of availability of a known mineral resource that would be a value to the region and the residents of the state?

**No New Impact**. According to the USGS Mineral Resources Data System, there are no known mineral resources located on the Project Site (USGS, 2020). Additionally, the WRSP EIR states that there are no known mineral resources within the WRSP area. Therefore, the Proposed Project would not result in the loss of availability of any mineral resources that could be of value to the region. No new impact would occur compared to the WRSP EIR.

## **Question B**

Would the project: Result in the loss of availability of a locally important mineral resource recovery site delineated on a local general plan, specific plan or other land use plan?

**No New Impact**. There are no locally important mineral resource recovery sites in the area (USGS, 2020). No new impact would occur when compared to the WRSP EIR.

## 3.13.4 MITIGATION MEASURES

The Proposed Project would not result in any new potentially significant impact to mineral resources not already analyzed in the WRSP EIR. Therefore, no new mitigation measures would be necessary.

# 3.14 NOISE

Information in this section is summarized from an Environmental Noise Assessment prepared by Saxelby Acoustics for the Proposed Project (**Attachment I**).

## 3.14.1 ENVIRONMENTAL CHECKLIST

NOISE	New Significant Impact	Substantially More Severe Significant Impact	Less- Than- Significant Impact with Additional Mitigation	No New Impact
Would the project result in:				
a) Generation of a substantial temporary or permanent increase in ambient noise levels in the vicinity of the project in excess of standards established in the local general plan or noise ordinance, or applicable standards of other agencies?				
b) Generation of excessive groundborne vibration or groundborne noise levels?				$\boxtimes$
c) For a project located within the vicinity of a private airstrip or an airport land use plan or, where such a plan has not been adopted, within two miles of a public airport or public use airport, would the project expose people residing or working in the project area to excessive noise levels?				

# 3.14.2 **Setting**

## **Background Information on Noise**

### Fundamentals of Acoustics

Acoustics is the science of sound. Sound may be thought of as mechanical energy of a vibrating object transmitted by pressure waves through a medium to human (or animal) ears. If the pressure variations occur frequently enough (at least 20 times per second), then they can be heard and are called sound. The number of pressure variations per second is called the frequency of sound and is expressed as cycles per second or Hertz.

Noise is a subjective reaction to different types of sounds. Noise is typically defined as (airborne) sound that is loud, unpleasant, unexpected, or undesired, and may therefore be classified as a more specific group of sounds. Perceptions of sound and noise are highly subjective from person to person.

Measuring sound directly in terms of pressure would require a very large and awkward range of numbers. To avoid this, the decibel (dB) scale was devised. The decibel scale uses the hearing threshold (20 micropascals), as a point of reference, defined as 0 dB. Other sound pressures are then compared to this reference pressure, and the logarithm is taken to keep the numbers in a practical range. The decibel scale allows a million-fold increase in pressure to be expressed as 120 dB, and changes in levels (dB) correspond closely to human perception of relative loudness.

The perceived loudness of sounds is dependent upon many factors, including sound pressure level and frequency content. However, within the usual range of environmental noise levels, perception of loudness is relatively predictable, and can be approximated by A-weighted sound levels. There is a strong correlation between A-weighted sound levels (expressed as dBA) and the way the human ear perceives sound. For this reason, the A-weighted sound level has become the standard tool of environmental noise assessment.

The decibel scale is logarithmic, not linear. In other words, two sound levels 10-dB apart differ in acoustic energy by a factor of 10. When the standard logarithmic decibel is A-weighted, an increase of 10-dBA is generally perceived as a doubling in loudness. For example, a 70-dBA sound is half as loud as an 80-dBA sound, and twice as loud as a 60 dBA sound.

Community noise is commonly described in terms of the ambient noise level, which is defined as the all-encompassing noise level associated with a given environment. A common statistical tool is the average, or equivalent, sound level ( $L_{eq}$ ), which corresponds to a steady-state A-weighted sound level containing the same total energy as a time varying signal over a given time period (usually one hour). The  $L_{eq}$  is the foundation of the composite noise descriptor,  $L_{dn}$ , and shows very good correlation with community response to noise.

The day/night average level (also referred to as  $L_{dn}$ ) is based upon the average noise level over a 24-hour day, with a +10-dB weighing applied to noise occurring during nighttime (10:00 p.m. to 7:00 a.m.) hours. The nighttime penalty is based upon the assumption that people react to nighttime noise exposures as though they were twice as loud as daytime exposures. Because  $L_{dn}$  represents a 24-hour average, it tends to disguise short-term variations in the noise environment.

 Table 3-9 lists several examples of the noise levels associated with common situations.

COMMON OUTDOOR ACTIVITIES	NOISE LEVEL (DBA)	COMMON INDOOR ACTIVITIES
	110	Rock Band
Jet Fly-Over at 300 meters (1,000 ft.)	100	
Gas Lawn Mower at 1 meter (3 ft.)	90	
Diesel Truck at 15 meters (50 ft.), at 80 km/hour (50 mph)	80	Food Blender at 1 meter (3 ft.) Garbage Disposal at 1 meter (3 ft.)
Noisy Urban Area, Daytime Gas Lawn Mower, 30 m (100 ft.)	70	Vacuum Cleaner at 3 meters (10 ft.)
Commercial Area Heavy Traffic at 90 meters (300 ft.)	60	Normal Speech at 1 meter (3 ft.)
Quiet Urban Daytime	50	Large Business Office Dishwasher in Next Room
Quiet Urban Nighttime	40	Theater, Large Conference Room (Background)
Quiet Suburban Nighttime	30	Library
Quiet Rural Nighttime	20	Bedroom at Night, Concert Hall (Background)
	10	Broadcast/Recording Studio
Lowest Threshold of Human Hearing	0	Lowest Threshold of Human Hearing
Source: Attachment I; (Caltrans, 2013a)		

#### TABLE 3-9. TYPICAL NOISE LEVELS

### Effects of Noise on People

The effects of noise on people can be placed in three categories:

- subjective effects of annoyance, nuisance, and dissatisfaction,
- interference with activities such as speech, sleep, and learning, and
- physiological effects such as hearing loss or sudden startling.

Environmental noise typically produces effects in the first two categories. Workers in industrial plants can experience noise in the last category. There is no completely satisfactory way to measure the subjective effects of noise or the corresponding reactions of annoyance and dissatisfaction. A wide variation in individual thresholds of annoyance exists and different tolerances to noise tend to develop based on an individual's past experiences with noise.

Thus, an important way of predicting a human reaction to a new noise environment is the way it compares to the existing environment to which one has adapted: the so-called ambient noise level. In general, the more a new noise exceeds the previously existing ambient noise level, the less acceptable the new noise will be judged by those hearing it.

With regard to increases in A-weighted noise level, the following relationships occur:

- Except in carefully controlled laboratory experiments, a change of 1 dBA cannot be perceived.
- Outside of the laboratory, a 3-dBA change is considered a just-perceivable difference.
- A change in level of at least 5 dBA is required before any noticeable change in human response would be expected.
- A 10-dBA change is subjectively heard as approximately a doubling in loudness, and can cause an adverse response.

Stationary point sources of noise—including stationary mobile sources such as idling vehicles attenuate (lessen) at a rate of approximately 6 dB per doubling of distance from the source, depending on environmental conditions (e.g., atmospheric conditions and either vegetative or manufactured noise barriers, etc.). Widely distributed noises, such as a large industrial facility spread over many acres, or a street with moving vehicles, would typically attenuate at a lower rate.

### Existing Noise and Vibration Environments – Analysis Methods

#### **Existing Ambient Noise Levels**

To quantify the existing ambient noise environment in the vicinity of the Project Site, Saxelby Acoustics conducted a continuous (24-hr.) noise level measurement at two locations near sensitive receptors adjacent to the Project Site over four days. Noise measurement locations are shown on Figure 2 of **Attachment I**. A summary of the noise level measurement survey results is provided in **Table 3-10** below. Appendix B of **Attachment I** contains the complete results of the noise monitoring.

LOCATION	DATE	LDN	DAYTIME LEQ	DAYTIME L50	DAYTIME LMAX	NIGHTTIME LEQ	NIGHTTIME L50	NIGHTTIME LMAX
LT-1: 75 ft. to CL of Westbrook Blvd.	04/23/2022	62	62	53	83	52	46	68
LT-1: 75 ft. to CL of Westbrook Blvd.	04/24/2022	61	62	51	84	51	43	69
LT-1: 75 ft. to CL of	04/25/2022	62	61	53	83	53	46	72

Westbrook Blvd.								
LT-1: 75 ft. to CL of Westbrook Blvd.	04/26/2022	62	62	53	85	53	45	72
LT-2: 115 ft. to CL of Westbrook Blvd.	04/23/2022	57	57	50	80	48	44	69
LT-2: 115 ft. to CL of Westbrook Blvd.	04/24/2022	60	61	50	82	48	44	65
LT-2: 115 ft. to CL of Westbrook Blvd.	04/25/2022	60	58	53	78	52	44	71
LT-2: 115 ft. to CL of Westbrook Blvd.	04/26/2022	60	58	53	78	52	44	71

The sound level meters were programmed to record the maximum, median, and average noise levels at each site during the survey. The maximum value, denoted Lmax, represents the highest noise level measured. The average value, denoted Leq, represents the energy average of all of the noise received by the sound level meter microphone during the monitoring period. The median value, denoted L50, represents the sound level exceeded 50% of the time during the monitoring period.

Larson Davis Laboratories model 820 precision integrating sound level meters were used for the ambient noise level measurement survey. The meters were calibrated before and after use with a CAL 200 acoustical calibrator to ensure the accuracy of the measurements. The equipment used meets all pertinent specifications of the American National Standards Institute for Type 1 sound level meters (ANSI S1.4).

## Ambient Noise Levels at Sensitive Receptors

To accurately assess the effect of the Proposed Project on surrounding sensitive uses, Saxelby Acoustics determined the existing ambient noise levels in the backyard areas of the nearby residences directly west of the Project Site which are shielded by existing concrete masonry sound walls located along Westbrook Blvd. Using the data collected during the long-term noise level survey, Saxelby Acoustics modeled noise levels emanating from Westbrook Blvd. at the existing noise-sensitive receptor backyards. Westbrook Blvd. was noted as the primary daytime noise source. However, contributions to

ambient noise from the REP or the Pleasant Grove WWTP are also included in the collected ambient noise readings.

Inputs to the model included sound power levels for Westbrook Blvd., existing sound walls, buildings, terrain type, and locations of sensitive receptors. These predictions are made in accordance with International Organization for Standardization (ISO) standard 9613-2:1996 (Acoustics – Attenuation of sound during propagation outdoors). ISO 9613 is the most commonly used method for calculating exterior noise propagation. The results of this analysis are shown graphically on Figure 3 of **Attachment I**, in terms of the average (Leq) daytime (7:00 a.m. to 10:00 p.m.) noise levels.

### Evaluation of Operational Noise at Residential Receptors

The primary noise sources associated with a sports field are loud conversation amongst players and coaches on the field, referee whistles, and crowd noise. Secondary noise sources associated with the Proposed Project include a playground on the northern portion of the Project Site. This Noise Assessment considered each of these noise sources along with vehicle circulation on the Project Site. The following is a list of assumptions used for the noise modeling. The data used is based upon Saxelby Acoustics data from similar facilities and predicted project trip generation volumes from the Transportation Impact Study (Attachment H).

- On-Site Circulation: The proposed soccer complex is predicted to generate up to 480 peak hour trips during a typical weekday and up to 1,074 peak hour trips during tournaments (Attachment H). Parking lot movements are predicted to generate a sound exposure level (SEL) of 71 dBA SEL at 50 feet for cars. Nighttime traffic outside of the AM or PM peak hour is not expected to occur.
- Soccer Field: Based upon measurements taken at various facilities, soccer games varied in noise level from 52 to 55 dBA Leq at 200 feet as measured from the center of the field to sidelines opposite of spectators. It was assumed that half of the fields would operate at 52 dBA Leq at 200 feet and half would operate at 55 dBA Leq at 200 feet. Maximum (Lmax) noise levels for a typical soccer game were found to be 73 dBA at 200 feet.
- Playground Area: Recreational activity in center of playground area at 55 dBA Leq and 75 dBA Lmax at 100 feet. Daytime use only.

Saxelby Acoustics used the SoundPLAN noise prediction model. Inputs to the model included sound power levels for the proposed soccer fields, parking lots, and playground, existing and proposed buildings, existing sound walls, terrain type, and locations of sensitive receptors. These predictions are made in accordance with the ISO 9613 method. The results of this analysis are shown graphically on Figure 4 of **Attachment I**.

## **Regulatory Setting**

### City of Roseville General Plan

The City's General Plan Noise Element (Table 1X-3) establishes an acceptable exterior noise level of 50 dBA Leq for daytime (7:00 a.m. to 10:00 p.m.) for stationary noise sources.

### City of Roseville Municipal Code

Per the City's Municipal Code, construction activities are exempt assuming that they occur between the hours of 7:00 a.m. and 7:00 p.m. Monday through Friday, and between the hours of 8:00 a.m. and 8:00 p.m. Saturday and Sunday; provided, however, that all construction equipment shall be fitted with factory installed muffling devices and that all construction equipment shall be maintained in good working order.

Per the City's Municipal Code noise ordinance, an increase in ambient noise levels exceeding 3 dBA would be considered significant.

### City of Roseville Noise Ordinance

The City's Municipal Code outlines the following sound limits for sensitive receptors:

 9.24.100 SOUND LIMITS FOR SENSITIVE RECEPTORS: It is unlawful for any person at any location to create any sound, or to allow the creation of any sound, on property owned, leased, occupied or otherwise controlled by such person, which causes the exterior sound level when measured at the property line of any affected sensitive receptor to exceed the ambient sound level by three dBA or exceed the sound level standards as set forth in Table 3-11, by three dBA, whichever is greater.

TABLE 3-11. SOUND LEVEL STANDARDS (FOR NON-TRANPSORTATION OR FIXED SOUND SOURC	CES)
--	------

SOUND LEVEL DESCRIPTOR	DAYTIME (7:00 A.M. TO 10:00 P.M.)	NIGHTTIME (10:00 P.M. TO 7:00 A.M.)			
Hourly leq, dB	50	45			
Maximum level, dB	70	65			
Note: dB = decibel; leq = average or equivalent sound level					

- a. Each of the sound level standards specified in **Table 3-11** shall be reduced by 5 dB for simple tone noises, consisting of speech and music. However, in no case shall the sound level standard be lower than the ambient sound level plus 3 dB.
- b. If the intruding sound source is continuous and cannot reasonably be discontinued or stopped for a time period whereby the ambient sound level can be measured, the sound level measured while the source is in operation shall be compared directly to the sound level standards of Table 3-11. (Ord. 3638 § 1, 2001.)
- 9.24.130 SOUND LIMITS FOR EVENTS ON PUBLIC PROPERTY: Notwithstanding the provisions of Section 9.24.100, sound sources associated with outside activities on public property (e.g., athletic events, sporting events, fairs, and entertainment events) between the hours of 8:00 a.m. and 10:30 p.m., Sunday through Thursday, and between the hours of 8:00 a.m. and

11:00 p.m. on Fridays, Saturdays, and city-recognized holidays, shall not exceed 80 dBA, Lmax at the property line of the property on which the event is being held. (Ord. 3638 § 1, 2001.)

- 3. 9.24.030 EXEMPTIONS: Sound or noise emanating from the following sources and activities are exempt from the provisions of this title:
- 4. Sound sources typically associated with residential uses (e.g., children at play, air conditioning and similar equipment, but not including barking dogs);
- Sound sources associated with property maintenance (e.g., lawn mowers, edgers, blowers, pool pumps, power tools, etc.) provided such activities take place between the hours of 8:00 a.m. and 9:00 p.m.;
- Safety, warning and alarm devices, including house and car alarms, and other warning devices that are designed to protect the health, safety and welfare, provided such devices are not negligently maintained or operated;
- 7. The normal operation of public and private schools typically consisting of classes and other school-sponsored activities;
- 8. Maintenance (e.g., lawn mowers, edgers, aerators, blowers, etc.) of golf courses, provided such activities take place between the hours of 5:00 a.m. and 9:00 p.m. May through September, and 6:00 a.m. and 9:00 p.m. October through April;
- 9. Emergencies involving the execution of the duties of duly authorized governmental personnel and others providing emergency response to the general public, including, but not limited to, sworn peace officers, emergency personnel, utility personnel, and the operation of emergency response vehicles and equipment;
- Private construction (e.g., construction, alteration, or repair activities) between the hours of 7:00 a.m. and 7:00 p.m. Monday through Friday, and between the hours of 8:00 a.m. and 8:00 p.m. Saturday and Sunday; provided, however, that all construction equipment shall be fitted with factory installed muffling devices and that all construction equipment shall be maintained in good working order. (Ord. 3638 § 1, 2001.)

## Criteria for Acceptable Vibration

Vibration is like noise in that it involves a source, a transmission path, and a receiver. While vibration is related to noise, it differs in that in that noise is generally considered to be pressure waves transmitted through air, whereas vibration usually consists of the excitation of a structure or surface. As with noise, vibration consists of an amplitude and frequency. A person's perception to the vibration will depend on their individual sensitivity to vibration, as well as the amplitude and frequency of the source and the response of the system which is vibrating.

Vibration can be measured in terms of acceleration, velocity, or displacement. A common practice is to monitor vibration measures in terms of peak particle velocities in inches per second. Standards pertaining to perception as well as damage to structures have been developed for vibration levels defined in terms of peak particle velocities.

Human and structural response to different vibration levels is influenced by a number of factors, including ground type, distance between source and receptor, duration, and the number of perceived vibration events. **Table 3-12**, which was developed by Caltrans, shows the vibration levels which would normally

be required to result in damage to structures. The vibration levels are presented in terms of peak particle velocity in inches per second.

**Table 3-12** indicates that the threshold for architectural damage to structures is 0.20 in/sec peak particle velocity (ppv). A threshold of 0.2 in/sec ppv is considered to be a reasonable threshold for short-term construction projects.

PEAK PARTICLE VELOCITY		HUMAN REACTION		
MM/SECOND	IN/SECOND		EFFECT ON BUILDINGS	
0.15-0.30	0.006-0.019		Vibrations unlikely to cause damage of any type	
2.0	0.08	Vibrations readily perceptible	Recommended upper level of the vibration to which ruins and ancient monuments should be subjected	
2.5	0.10		Virtually no risk of "architectural" damage to normal buildings	
5.0	0.20	Vibrations annoying to people in buildings (this agrees with the levels established for people standing on bridges and subjected to relative short periods of vibrations)	Threshold at which there is a risk of "architectural" damage to normal dwelling - houses with plastered walls and ceilings. Special types of finish such as lining of walls, flexible ceiling treatment, etc., would minimize "architectural" damage	
10-15	0.4-0.6	vibrations considered unpleasant by people subjected to continuous vibrations and unacceptable to some people walking on bridges	Vibrations at a greater level than normally expected from traffic, but would cause "architectural" dam age and possibly minor structural damage	

## 3.14.3 **DISCUSSION OF IMPACTS**

### Question A

Would the project result in: Generation of a substantial temporary or permanent increase in ambient noise levels in the vicinity of the project in excess of standards established in the local general plan or noise ordinance, or applicable standards of other agencies?

### Traffic Noise Increases at Off-Site Receptors

**No New Impact**. Based upon the Transportation Impact Study prepared for the Proposed Project (Attachment H), the Proposed Project is predicted to result in a reduction of 382 daily vehicle trips as

compared to the planned vehicle trips assumed for the underlying land use assumed in the WRSP. Therefore, there would be no new impacts when compared to the WRSP EIR.

#### **Operational Noise at Sensitive Receptors**

#### Project Noise Exposure

**No New Impact**. As shown in Figure 3 of the Environmental Noise Assessment (**Attachment I**), the ambient noise levels at sensitive receptors adjacent to the Project Site were found to range from 56 to 58 dBA Leq during daytime hours due primarily to existing traffic noise, the REP, and the Pleasant Grove WWTP. This level of noise already exceeds the City's 50 dBA Leq daytime noise standard, established in Table IX-3 of the City's 2035 General Plan Noise Element. Therefore, the Noise Assessment examined whether the Proposed Project would cause a significant increase in ambient noise levels. Figure 4 of **Attachment I** shows that Project noise levels at the nearest backyards along Westbrook Blvd. range from 47 to 55 dBA Leq, causing ambient noise increases ranging from 0 to 2 dBA Leq. This is less than the 3 dBA standard established in the City Municipal Code Moise Ordinance Section 9.24.100.

It should also be noted that the maximum property line noise level at the Project Site is predicted to be 62 dBA Leq. Maximum (Lmax) noise levels from typical soccer activity was measured to be 18 dBA higher than average (Leq) values. Therefore, the property line maximum noise level is predicted to be 80 dBA Lmax. This complies with the City Municipal Code noise ordinance requirement that sound sources associated with outside activities on public property not exceed 80 dBA Lmax at the property line on which the event is being held. Therefore, operational noise from the Proposed Project would be considered less than significant and no new impact would occur when compared to the WRSP EIR.

#### **Construction Noise**

**No New Impact**. During the construction phases of the Proposed Project, noise from construction activities would add to the noise environment in the immediate vicinity of the Project Site. As indicated in **Table 3-13** below, activities involved in construction would generate maximum noise levels ranging from 76 to 90 dBA Lmax at a distance of 50 feet. Most of the construction would occur at distances of 200 feet or greater from the nearest residences. Additionally, construction noise would be shielded by existing masonry sound walls located along Westbrook Blvd. At 200 feet, maximum noise levels from the loudest pieces of equipment would be approximately 73 dBA Lmax in the nearest residential backyards. Existing maximum noise levels are estimated to be approximately 76 to 78 dBA Lmax in the nearest residential backyards. Therefore, t construction of the Proposed Project is not predicted to increase existing noise levels at the nearest noise sensitive receptors.

TYPE OF EQUIPMENT	MAXIMUM LEVEL, DBA AT 50 FEET
Auger Drill Rig	84
Backhoe	78
Compactor	83

#### TABLE 3-13. CONSTRUCTION EQUIPMENT NOISE

Compressor (air)	78			
Concrete Saw	90			
Dozer	82			
Dump Truck	76			
Excavator	81			
Generator	81			
Jackhammer	89			
Pneumatic Tools	85			
Source: <b>Attachment I</b> ; Roadway Construction Noise Model User's Guide. Federal Highway Administration. FHWA-HEP-05-054. January 2006.				

Construction noise associated with parking lot paving would be similar to noise that would be associated with public works projects, such as a roadway widening or street paving projects. Construction activities would be temporary in nature and occur during normal daytime working hours. Noise would also be generated during the construction phase by increased truck traffic on area roadways. A Proposed Project-generated noise source would be truck traffic associated with transport of heavy materials and equipment to and from the construction site. This noise increase would be of short duration and would occur primarily during daytime hours.

The City exempts construction noise from the Noise Ordinance provisions if construction activity is limited to daytime hours. These exemptions are typical of City and County noise ordinances and reflect the recognition that construction-related noise is temporary in character, is generally acceptable when limited to daylight hours, and is part of what residents of urban areas expect as part of a typical urban noise environment (along with sirens, etc.). Impacts related to construction would be less than significant and no new impact would occur when compared to the WRSP EIR.

## Question B

Would the project result in: Generation of excessive groundborne vibration or groundborne noise levels?

**No New Impact**. Construction vibration impacts include human annoyance and building structural damage. Human annoyance occurs when construction vibration rises significantly above the threshold of perception. Building damage can take the form of cosmetic or structural. Data in **Table 3-14** below indicate that construction vibration levels anticipated for the Proposed Project are less than the 0.2 in/sec threshold at distances of 26 feet. Sensitive receptors which could be impacted by construction related vibrations, especially vibratory compactors/rollers, are located approximately 26 feet, or further, from typical construction activities. At these distances, construction vibrations are not predicted to exceed acceptable levels. Additionally, construction activities would be temporary in nature and would likely occur during normal daytime working hours. No new impact would occur compared to the WRSP EIR.

TYPE OF EQUIPMENT	PEAK PARTICLE VELOCITY AT 25 FEET (INCHES/SECOND)	PEAK PARTICLE VELOCITY AT 50 FEET (INCHES/SECOND)	PEAK PARTICLE VELOCITY AT 100 FEET (INCHES/SECOND)		
Large Bulldozer	0.089	0.031	0.011		
Loaded Trucks	0.076	0.027	0.010		
Small Bulldozer	0.003	0.001	0.000		
Auger/drill Rigs	0.089	0.031	0.011		
Jackhammer	0.035	0.012	0.004		
Vibratory Hammer	0.070	0.025	0.009		
Vibratory Compactor/roller	0.210 (Less than 0.20 at 26 feet)	0.074	0.026		
Source: Attachment I; Transit Noise and Vibration Impact Assessment Guidelines. Federal Transit Administration. May 2006.					

TABLE 3-14. VIBRATION LEVELS FOR VARIOUS CONSTRUCTION EQUI	PMENT

## **Question C**

For a project located within the vicinity of a private airstrip or an airport land use plan or, where such a plan has not been adopted, within two miles of a public airport or public use airport, would the project expose people residing or working in the project area to excessive noise levels?

**No New Impact**. The Project Site is not located near an existing airport or private airstrip and is not within an area covered by an existing airport land use plan. No new impact would occur.

### **Cumulative Impacts**

**No New Impact**. As stated above, operation of the Proposed Project would not cause a significant increase in ambient noise levels. Additionally, the exposure of sensitive receptors to excessive noise levels from traffic noise sources associated with buildout of the WRSP was accessed in the WRSP EIR and mitigation was incorporated where necessary. Therefore, the Proposed Project would not result in cumulatively considerable impacts. This impact is considered less than significant.

## 3.14.4 MITIGATION MEASURES

The Proposed Project would not result in any new potentially significant impact resulting from noise not already analyzed in the WRSP EIR. Therefore, no new mitigation measures would be necessary.

# 3.15 POPULATION AND HOUSING

## 3.15.1 Environmental Checklist

	POPULATION AND HOUSING	New Significant Impact	Substantially More Severe Significant Impact	Less- Than- Significant Impact with Additional Mitigation	No New Impact
Wo	ould the project:				
<ul> <li>a) Induce substantial unplanned population growth in an area, either directly (for example, by proposing new homes and businesses) or indirectly (for example, through extension of roads or other infrastructure)?</li> </ul>					
<ul> <li>b) Displace substantial numbers of existing people or housing, necessitating the construction of replacement housing elsewhere?</li> </ul>					

## 3.15.2 **Setting**

### **Regulatory Setting**

#### City of Roseville General Plan

The Land Use and Housing Elements of the City's General Plan provides detailed information related to the City's housing needs and standards, as well as population growth management. Applicable goals and policies include, but are not limited to:

- Goal LU-8.1 Proactively manage and plan for growth.
- Goal LU-8.3 Growth shall mitigate its impacts through consistency with the General Plan goals and policies and shall provide a positive benefit to the community.
- Policy LU-8.5 The City shall use the specific plan process to ensure a comprehensive, logical growth process for new development areas (e.g., annexations) or any areas where significant land use changes are considered.

### **Environmental Setting**

#### Population

As of July 1, 2021, the population of the City was estimated at 151,901 people (US Census, 2021). The Public Services element of the WRSP (2004) estimated that the WRSP would generate an estimated population of 25,964 persons.

## 3.15.3 **DISCUSSION OF IMPACTS**

## Question A

Would the project: Induce substantial unplanned population growth in an area, either directly (for example, by proposing new homes and businesses) or indirectly (for example, through extension of roads or other infrastructure)?

**No New Impact**. The Proposed Project does not involve the development of any homes or businesses that could lead to population growth. Additionally, the development of the Proposed Project is anticipated and planned for within the WRSP. The Proposed Project would not directly induce population growth and would have a less-than-significant impact on population growth. There would be no new impacts compared to the WRSP EIR.

## Question B

Would the Project: Displace substantial numbers of existing people or housing, necessitating the construction of replacement housing elsewhere?

**No New Impact**. The Proposed Project would not displace existing housing or people that would necessitate the construction of replacement housing. There would be no new impacts when compared to the WRSP EIR.

## **Cumulative Impacts**

**No New Impact**. The Proposed Project is planned for within the WRSP and is not expected to significantly increase unplanned growth; therefore, the Proposed Project would not contribute to cumulative impacts associated with growth. No new impact would occur.

## 3.15.4 MITIGATION MEASURES

The Proposed Project would not result in any new potentially significant impact related to population and housing not already analyzed in the WRSP EIR. Therefore, no new mitigation measures would be necessary.

# 3.16 PUBLIC SERVICES

## 3.16.1 Environmental Checklist

PUBLIC SERVICES	New Significant Impact	Substantially More Severe Significant Impact	Less-Than- Significant Impact with Additional Mitigation	No New Impact
Would the project:				
Result in substantial adverse physical impacts associated with the provision of new or physically altered governmental facilities, need for new or physically altered governmental facilities, the construction of which could cause significant environmental impacts, in order to maintain acceptable service ratios, response times, or other performance objectives for any of the public services:				
a) Fire Protection?				
b) Police Protection?				
c) Schools?				
d) Parks?				
e) Other public facilities?				

## 3.16.2 **Setting**

### Fire Protection/Emergency Medical Service

Fire protection and emergency medical services within the City are provided by the Roseville Fire Department (RFD). The RFD serves the WRSP area. The City operates eight fire stations and one training facility (City, 2022b). The Project Site is located in District 9, with the closest Fire Station being Station 9, located approximately 0.7 miles east of the Project Site at 2451 Hayden Parkway in Roseville. At the time the WRSP EIR was prepared, Station 9 was proposed to accommodate growth associated with the WRSP; Station 9 has since been built and is operational. The WRSP EIR included mitigation measures to maintain the City's response time standard for emergencies (refer to Section 4.10 Public Services of the WRSP EIR, MM 4.10-4 and MM 4.10-5).

### Law Enforcement

The Roseville Police Department (RPD) serves the WRSP area. The RPD provides all operations and patrols out of its central station located at 1051 Junction Blvd. in Roseville, located approximately

5 miles southeast of the Project Site. The WRSP EIR included mitigation measures to maintain adequate police staffing in response to buildout of the WRSP (refer to Section 4.10 Public Services of the WRSP EIR, MM 4.10-1 and MM 4.10-2).

## Schools

The Project Site is within the boundaries of the Roseville City School District (RCSD) and Roseville Joint Union High School District (RJUHSD). The RCSD services the City's primary schools and includes 16 elementary schools, 4 middle schools, 1 virtual academy, and 1 preschool. The RJUHSD services secondary schools within the City and includes eight high schools and one adult school. The closest school is Orchard Ranch Elementary School located approximately one quarter mile from the Project Site.

## Parks

As described in **Section 3.17.2**, the City's park and recreation facilities are operated by the City of Roseville Parks, Recreation & Libraries Department. The Department is responsible for the development and maintenance of the City's various recreational facilities, including community centers/libraries, parks, public golf courses, public swimming pools, and open space areas (City, 2020a). The closest community parks to the Project Site is Astill Family Park, located approximately 350 feet west of the Project Site and Sierra Crossing Park, located approximately 1,260 feet west of the Project Site.

## 3.16.3 **DISCUSSION OF IMPACTS**

## **Question A – Fire Protection**

Would the project: Result in substantial adverse physical impacts associated with the provision of new or physically altered governmental facilities, need for new or physically altered governmental facilities, the construction of which could cause significant environmental impacts, in order to maintain acceptable service ratios, response times, or other performance objectives for any of the public services: fire protection?

**No New Impact**. The Project Site is located in the RFD service area; Vacaville Fire Station 9 is located approximately 0.7 miles east of the Project Site. As described in **Section 3.21** below, the Proposed Project is not located in a very high fire hazard severity zone and does not involve unique slopes or other factors that would exacerbate wildfire risks. While the Proposed Project could be expected to marginally increase demand for fire protection and emergency services compared to existing conditions, the Proposed Project would not create the need for new or expanded fire protection facilities because the Proposed Project is anticipated for within the WRSP. The WRSP EIR included mitigation measures to maintain the City's response time standard for fire services with addition of the Proposed Project (refer to Section 4.10 Public Services of the WRSP EIR, MM 4.10-4 and MM 4.10-5).

Additionally, all building design and construction would be required to comply with the California Fire Code, which includes construction techniques that minimize fire risk. The RFD would conduct a plan check prior to approval of the building permit, which would ensure that appropriate steps are taken to

minimize the risk of fire, by requiring that recommendations of the RFD are implemented, reducing the potential for a fire on the Project Site. No new impacts would occur when compared to the WRSP EIR.

## **Question B – Police Protection**

Would the project: Result in substantial adverse physical impacts associated with the provision of new or physically altered governmental facilities, need for new or physically altered governmental facilities, the construction of which could cause significant environmental impacts, in order to maintain acceptable service ratios, response times, or other performance objectives for any of the public services: police protection?

**No New Impacts**. Law enforcement services within the City are provided by the RPD. The Project Site is within the RPD service area. While the Proposed Project could be expected to marginally increase demand for police protection services compared to existing conditions, the Proposed Project would not create the need for new or expanded police protection facilities because the Proposed Project is anticipated for within the WRSP. The WRSP EIR included mitigation measures to maintain adequate police staffing in response to buildout of the WRSP, which includes the Proposed Project (refer to Section 4.10 Public Services of the WRSP EIR, MM 4.10-1 and MM 4.10-2). No new impacts would occur when compared to the WRSP EIR.

## **Question C – Schools**

Would the project: Result in substantial adverse physical impacts associated with the provision of new or physically altered governmental facilities, need for new or physically altered governmental facilities, the construction of which could cause significant environmental impacts, in order to maintain acceptable service ratios, response times, or other performance objectives for any of the public services: schools?

**No New Impact**. The Proposed Project does not include elements, such as the development of housing, that could potentially increase the population size and put a higher demand on school services. The Proposed Project would not result in a substantial adverse impact to schools. No new impact would occur.

## Questions D – Parks

Would the project: Result in substantial adverse physical impacts associated with the provision of new or physically altered governmental facilities, need for new or physically altered governmental facilities, the construction of which could cause significant environmental impacts, in order to maintain acceptable service ratios, response times, or other performance objectives for any of the public services: parks?

**No New Impact**. As described in **Section 3.17.3** below, the Proposed Project involves the construction of a regional sports complex, to include 10 sports fields, a universally accessible playground, parking lots, restrooms, and picnic areas. The Proposed Project would not increase the use of existing neighborhood and regional parks or other recreational facilities, as attendees would largely be visiting the Project Site specifically for the purpose of attending a scheduled game. Therefore, the Proposed Project would not adversely affect City parks. No new impact would occur when compared to the WRSP EIR.

## Question E – Public Facilities

Would the project: Result in substantial adverse physical impacts associated with the provision of new or physically altered governmental facilities, need for new or physically altered governmental facilities, the construction of which could cause significant environmental impacts, in order to maintain acceptable service ratios, response times, or other performance objectives for any of the public services: other public facilities?

**No New Impact**. As described in **Section 3.17.3**, impacts to existing recreations facilities would be less than significant, with no new impacts occurring compared to the WRSP EIR. The Proposed Project would draw attendees to the Project Site for the main purpose of attending a scheduled game. This use is not anticipated to affect other public facilities. No new impact would occur when compared to the WRSP EIR.

## **Cumulative Impacts**

**No New Impact**. As described above, the Proposed Project could potentially increase the demand for fire and police services. However, the Proposed Project would create a negligible demand on these services and is expected and planned for in the WRSP. Therefore, cumulative impacts would be less than significant.

## 3.16.4 MITIGATION MEASURES

The Proposed Project would not result in any new potentially significant impact to public services not already analyzed in the WRSP EIR. Therefore, no new mitigation measures would be necessary.

# 3.17 RECREATION

## 3.17.1 ENVIRONMENTAL CHECKLIST

RECREATION	New Significant Impact	Substantially More Severe Significant Impact	Less-Than- Significant Impact with Additional Mitigation	No New Impact
a) Would the project increase the use of existing neighborhood and regional parks or other recreational facilities such that substantial physical deterioration of the facility would occur or be accelerated?				
b) Does the project include recreational facilities or require the construction or expansion of recreational facilities which might have an adverse physical effect on the environment?				

## 3.17.2 **Setting**

The City's park and recreation facilities are operated by the City of Roseville Parks, Recreation & Libraries Department. The Department is responsible for the development and maintenance of the City's various recreational facilities, including community centers/libraries, parks, public golf courses, public swimming pools, and open space areas (City, 2020a). The closest community parks to the Project Site is Astill Family Park, located approximately 350 feet west of the Project Site and Sierra Crossing Park, located approximately 1,260 feet west of the Project Site.

## 3.17.3 DISCUSSION OF IMPACTS

## Question A

Would the project increase the use of existing neighborhood and regional parks or other recreational facilities such that substantial physical deterioration of the facility would occur or be accelerated?

**No New Impact**. The Proposed Project involves the construction of a regional sports complex, to include 10 sports fields, a universally accessible playground, parking lots, restrooms, and picnic areas. The Proposed Project would primarily function to serve pre-rented local and regional sports tournaments and would not serve free-play for the general public. The Proposed Project would not increase the use of existing neighborhood and regional parks or other recreational facilities, as attendees would largely be vising the site specifically for the purpose of attending a scheduled game. The Proposed Project would not adversely affect the capacity or physical conditions of local parks and recreation facilities. Impacts to existing neighborhood and regional parks and other recreations facilities would be less than significant. No new impact would occur when compared to the WRSP EIR.

## **Question B**

Does the project include recreational facilities or require the construction or expansion of recreational facilities which might have an adverse physical effect on the environment?

**Less-Than-Significant Impact with Additional Mitigation**. The Proposed Project would provide a new recreational facility to the public through the creation of a regional sports complex, playground, and picnic facilities. The construction of this facility has been analyzed throughout this Subsequent Initial Study and potential impacts to the environment have been reduced to less-than-significant levels through appropriate mitigation measures detailed throughout this Subsequent IS.

## **Cumulative Impacts**

**Less-Than-Significant Impact with Additional Mitigation**. The Proposed Project includes construction of a recreational facility. Potential environmental impacts related to the Proposed Project have been mitigated to a less-than-significant level through mitigation measures detailed within this Subsequent IS. Cumulative impacts would be less than significant after mitigation.

## 3.17.4 MITIGATION MEASURES

Implementation of all new mitigation measures listed throughout this Subsequent Initial Study.

# 3.18 TRANSPORTATION

Information in this section is summarized from a Transportation Impact Study prepared by Fehr & Peers for the Proposed Project (Attachment H).

# 3.18.1 Environmental Checklist

TRANSPORTATION	New Significant Impact	Substantially More Severe Significant Impact	Less-Than- Significant Impact with Additional Mitigation	No New Impact
Would the project:				
<ul> <li>a) Conflict with a program, plan, ordinance or policy addressing the circulation system, including transit, roadway, bicycle and pedestrian facilities?</li> </ul>				
b) Conflict or be inconsistent with CEQA Guidelines § 15064.3, subdivision (b)?				
c) Substantially increase hazards due to a geometric design feature (e.g., sharp curves or dangerous intersections) or incompatible uses (e.g., farm equipment)?				
d) Result in inadequate emergency access?				

# 3.18.2 **Setting**

### **Roadway System**

The Project Site is located within the WRSP area, which is actively being developed. As a result, the current roadway network is partially built but not fully connected. The following key roadways would serve the Project Site.

- Westbrook Blvd. is a north-south arterial that currently begins a short distance north of Blue Oaks Blvd. and extends for a distance of 2.2 miles to its existing southern terminus south of Pleasant Grove Blvd. The constructed portion of the roadway has two lanes in each direction, separated by a landscaped median. The posted speed limit is 40 mph. Westbrook Blvd. is planned for widening to six lanes and will ultimately extend from Baseline Road on the south to Sunset Blvd. West on the north (within unincorporated Placer County).
- Blue Oaks Blvd. is an east-west major arterial that connects the cities of Roseville and Rocklin. It begins a short distance west of Westbrook Blvd. in west Roseville and extends 6.5 miles, terminating at Sunset Blvd. in Rocklin. West of Fiddyment Road, it has one lane in each direction

separated by a striped median. Posted speed limits on this segment range from 45 to 50 mph. East of Fiddyment Road, it is a six-lane median-divided arterial with a posted speed limit of 45 mph. The State Route (SR) 65/Blue Oaks Blvd. interchange is situated about 5 miles east of the Project Site. From this interchange, SR-65 extends north towards the City of Lincoln and south towards I-80. Near the Project Site, Blue Oaks Blvd. is planned for widening to six lanes.

- Pleasant Grove Blvd. is an east-west minor arterial that connects the cities of Roseville and Rocklin. It begins a short distance west of Westbrook Blvd. in west Roseville and extends east into Rocklin, where it transitions into Park Avenue at the city limits east of Highland Park Drive. Near the Project Site, it is a four-lane median-divided arterial with a posted speed limit of 45 mph.
- Phillip Road is a two-lane roadway that begins at Westpark Drive and extends west into unincorporated Placer County. Phillip Road extends east-west between the Project Site and Westpark Drive and north-south between the Project Site and Westbrook Blvd. The north-south segment of Phillip Road parallels Westbrook Blvd. and measures approximately 14 feet wide. The east-west segment of Phillip Road measures approximately 20 feet wide and primarily serves the Pleasant Grove WWTP and the REP. Near the Project Site, Phillip Road has unpaved shoulders and lacks sidewalks. Phillip Road is discontinuous where it approaches the Blue Oaks Blvd./Westbrook Blvd. intersection.

## Bikeways, Pedestrian Facilities, Public Transportation System

Bicycle facilities are typically categorized in the following classifications:

- Class I Multi-Use Off-Street Paths (also known as shared-use paths) are paved trails that are separated from roadways and allow for shared use by both cyclists and pedestrians.
- Class II On-Street Bike Lanes are designated for use by bicycles by striping, pavement legends, and signs.
- Class III On-Street Bike Routes are designated by signage for shared bicycle use with vehicles but do not necessarily include any additional pavement width for bicyclists.
- Class IV Separated Bikeways (also known as protected bikeways or cycle tracks) are separated bikeways improve upon buffered bike lanes by providing vertical separation between bike lanes and the adjacent travel lanes. Vertical separation can be provided with concrete curb and gutter, bollards, or on-street parking.

Class II bike lanes are present on Westbrook Blvd. (including along the Westbrook Blvd. Project Site frontage), Blue Oaks Blvd., and Pleasant Grove Blvd. A Class I shared-use path connects the Brookstone neighborhood west of the Project Site with neighborhoods to the south, Nichols Park, and Chilton Middle School.

At present, given that the Project Site area is partially built out, the existing pedestrian network is intermittent. Generally, sidewalks are present along roadway frontages on which development has occurred, including the westerly Westbrook Blvd. frontage from Octave Drive north to approximately 1,000 feet south of Blue Oaks Blvd. as well as on internal roadways within the Brookstone neighborhood.

Currently, sidewalks are not present along the Project Site Westbrook Blvd. frontage, with the exception of the easterly side of both the northerly and southerly Westbrook Blvd./Brookstone Drive intersections. Additionally, sidewalks are not present on either side of Phillip Road between Westbrook Blvd. and Westpark Drive or on the southerly side of Blue Oaks Blvd. between Westbrook Blvd. and Hayden Parkway.

Blue Oaks Blvd. between Westbrook Blvd. and Fiddyment Road is a planned six-lane arterial. As of April 2022, the southerly half section has been constructed from Fiddyment Road westerly to beyond Hayden Parkway. From there, only the northerly half section has been constructed. This explains the lack of continuous sidewalks on both sides of the street (i.e., as they would be "throw-away" if built on the south side of the street west of Westpark Drive, for instance). Marked crosswalks are present on the north, south, and west legs of both the northerly and southerly Westbrook Blvd./Brookstone Drive all-way stop-controlled intersections.

Roseville Transit, operated by the City, provides fixed route bus, dial-a-ride, and paratransit services throughout the City. Fixed-route bus service is not currently provided within the vicinity of the Project Site. The nearest bus stop is located on Pleasant Grove Blvd. at Market Street (Route M), which is approximately 1.5 miles southeast of the Project Site. Roadways within the Project Site area have been designed with bus turnouts to accommodate future fixed-route bus service. Farside bus turnouts are currently present on both northbound and southbound Westbrook Blvd. at Brookstone Drive South.

Roseville Transit dial-a-ride service provides point-to-point service to locations within Roseville City limits, including the Project Site. The service is available to the general public. A single-ride fare for the general public is \$3.75. Passengers may also purchase 10-ride passes or discount fares for eligible passengers. Rides can be reserved between 1 and 14 days in advance of the ride.

## Parking Demand and Supply

The Traffic Impact Analysis (Attachment H) indicates that the Proposed Project would have a peak parking demand of about 800 parking spaces. Since over 950 on-site parking spaces would be provided, the supply of parking appears adequate to meet the projected demand during weekend soccer tournaments.

## **Project Assumptions**

Project programming and operations would be as follows:

- During weekdays, the Proposed Project would be used for practices that run from 3:00 p.m. to 10:00 p.m. According to the City, it is anticipated that the complex would operate with up to five 1.5-hour practice timeslots beginning at 3:00 p.m., 4:30 p.m., 6:00 p.m., 7:30 p.m., and 9:00 p.m. Additionally, the City anticipates that each practice timeslot would accommodate up to two teams per field, which would result in up to 20 teams utilizing the Complex during each practice timeslot. A total of 100 teams could practice at the facility in a single weekday.
- During weekends, the Complex would be used for tournaments and league play. The tournaments would include both regional/national draws and local draws. Games would run

from 8:00 a.m. to 8:00 p.m. The City anticipates that parking fees would be collected from teams as part of the tournament registration process and not on-site during tournaments. This is important for two reasons. First, the lack of on-site parking payment would reduce the likelihood that people would park off-site to avoid parking costs. Second, the lack of on-site parking payment transactions would eliminate delays incurred to entering vehicles typically associated with payment transactions via cash, credit card, etc.

Vehicular access to and from the Project Site would be provided via Westbrook Blvd. For the North Lot, the Westbrook Blvd./Brookstone Drive North intersection would provide ingress and egress and Phillip Road would provide egress only. For the South Lot, the Westbrook Blvd./Brookstone Drive South intersection would provide ingress and egress. The North and South Lots would not be connected via an internal roadway or drive aisle.

The Proposed Project would include the following modifications to both the northerly and southerly Westbrook Blvd./Brookstone Drive intersections:

- Construction of a new east leg. The westbound approach would include two lanes a shared through-left lane and a right-turn lane.
- Construction of a northbound right-turn pocket with a storage length of approximately 220 feet.

The Proposed Project does not propose to modify the existing all-way stop sign-control or marked crosswalks at either the northerly or southerly Westbrook Blvd./Brookstone Drive intersection. The Proposed Project would construct new sidewalks along the Westbrook Blvd. Project Site frontage, as well as a new north-south pedestrian path through the center of the Project Site. The Proposed Project would include bus parking within the on-site parking lots. The Project Site would occupy a portion of the existing Phillip Road alignment. With the implementation of the Proposed Project, the east-west segment of Phillip Road would have a new westerly terminus at the Project's northerly parking lot (i.e., this segment of Phillip Road would extend between Westpark Drive and the Project Site). The north-south segment of Phillip Road would not provide access to the Project Site.

## Traffic Impact Study – Methods

Fehr & Peers conducted Saturday traffic counts and field observations at two representative local soccer tournaments. Detailed information on representative tournaments is found in Section 4 of **Attachment H**. The Traffic Impact Study assumed full use of the Complex to avoid underestimating the trip generation potential of the Proposed Project.

Existing weekday PM peak period traffic volume data indicates that the peak hour of adjacent street traffic is 4:30 p.m. to 5:30 p.m. The weekday PM peak hour project trip generation represents departure activity for the first practice timeslot at 3:00 p.m. and arrival activity for the practice timeslot at 4:30 p.m.

#### Estimated Project Trip Generation and Distribution

**Table 3-15** displays the Saturday daily and AM peak hour trip generation of each type of sports tournament, as well as the weekday daily and PM peak hour trip generation during a typical weekday with practices held at the complex.

ANALYSIS SCENARIO	OCCUPIED		PEAK HOUR <sup>1</sup>		
ANALTSIS SCENARIO	FIELDS	DAILY	IN	Ουτ	TOTAL
Weekday²	10	4,800	480	480	960
Saturday (Tournament) <sup>3</sup>	10	8,000	537	537	1,074

#### TABLE 3-15. VEHICLE TRIP GENERATION

Note:

<sup>1</sup> Peak hours defined as 4:30 p.m. to 5:30 p.m. for weekdays and 10:15 a.m. to 11:15 a.m. for Saturday tournaments.

<sup>2</sup> Weekday estimates derived based on the following parameters:

Weekday practices would utilize all 10 fields during each of three practice timeslots at 3:00 p.m., 4:30 p.m., 6:00 p.m., 7:30 p.m., and 9:00 p.m.

Each field would accommodate two teams per field during each practice timeslot.

Each team would have an average of 16 players and 2 coaches present at practice, for a total of 18 personnel per team.

Two-thirds of the players would be picked-up/dropped-off and one-third of the players would be drive/park.

Average vehicle occupancy would be 1.2 for players and 1.1 for coaches.

<sup>3</sup> Estimates derived from observations recorded at the Rick Hitch Tournament at Maidu Regional Park on Saturday, August 15, 2015.

Figure 4 of **Attachment H** displays the expected distribution of trips for a local/semi-regional soccer tournament. Figure 5 of **Attachment H** shows the expected distribution of weekday soccer practices. Based on the Project Description, it is anticipated that the majority of attendees would come from local residential areas (i.e., from within the South Placer area or portions of unincorporated Sacramento County).

### Vehicle Miles Traveled Analysis

The Project Site would be situated within the WRSP area on parcels WB-50E, WB-60E, and WB-60B, which have Park, Park (Sports Complex), and Light Industrial land use designations, respectively. VMT associated with these planned uses were included in the VMT impact analysis presented in the *Final Transportation Impact Study for the Roseville Housing Element Update*.

Total daily weekday VMT that would be generated by the Project Site was estimated for two scenarios. The first scenario assumes that the Project Site would develop with the planned uses identified in the WRSP. The second scenario assumes that the Project Site would develop as proposed by the Proposed Project. Because this analysis focuses on VMT that would be generated by the Project Site on a typical weekday, this analysis considers vehicle travel activity associated with evening practices that would occur on a typical weekday at the Complex.

Daily vehicle trips were estimated using trip generation rates presented in the *ITE Trip Generation Manual, 11<sup>th</sup> Edition* (for the planned Light Industrial uses), the City Travel Demand model (for the

planned Park uses), and based on the anticipated users of the Complex (which would be comprised of six fields based on the planned Park Sports Complex uses or 10 fields based on the Proposed Project). Total daily weekday VMT was then estimated by multiplying the total daily vehicle trips by the average trip length for each component.

Average trip lengths for the planned Light Industrial uses were estimated using data presented in the *Roseville Industrial Park Project Administrative Draft EIR.* This document estimated average trip lengths for the planned industrial park uses that would be present at the Roseville Industrial Park project site, which is located approximately 1 mile northwest of the Project Site. Therefore, these average trip lengths are comparable to those that would be expected of vehicle trips generated by the currently planned Light Industrial uses at the Project Site.

Average trip lengths for users of the Complex uses were estimated based on the geographic distribution of residents aged 5 to 17 years old within the Roseville and north Sacramento County areas according to block group-level data presented in the American Community Survey 2020 5-Year Estimates. This method was selected because this demographic would represent the primary users and vehicle trip generators associated with the Complex uses.

Information provided by the City indicates that while the Complex would primarily serve local teams, it would also be utilized by the Placer United Soccer Club, which draws from greater Placer County and northern Sacramento County areas. According to the City, the Placer United Soccer Club would utilize up to three fields for weekday evening practices. Accordingly, for the currently planned six-field sports complex, it is assumed that three fields would be utilized by the Placer United Soccer Club and three fields would be utilized by local teams. Moreover, for the proposed 10-field sports complex, it is assumed that three fields would be utilized by the Placer United Soccer Club and seven fields would be utilized by local teams. Moreover, for the proposed 10-field sports complex, it is assumed that three fields would be utilized by the Placer United Soccer Club and seven fields would be utilized by local teams. Average trip lengths for trips associated with the Placer United Soccer Club practices were derived based on the geographic distribution of residents aged 5 to 17 years old in Roseville, Rocklin, Lincoln, Loomis, Granite Bay, Antelope, Foothill Farms, Citrus Heights, Orangevale, Fair Oaks, Carmichael, North Highlands, Rio Linda, and Elverta and their respective travel distances to/from the Project Site. Average trip lengths for trips associated with local teams were derived based on the geographic distribution of residents aged 5 to 17 years old in Roseville only and their respective travel distances to/from the Project Site.

### Significance Criteria

This section describes the significance criteria used to evaluate impacts from the Proposed Project to the roadway system (via its VMT contribution) as well as to the bicycle, pedestrian, and transit systems. These thresholds are based on Appendix G of the CEQA *Guidelines* and various plans published by the City.

Impacts to the transportation system would be significant if the Proposed Project would:

- Roadway System
  - Exceed the applicable VMT threshold.
- Bicycle Facilities

- Conflict with adopted policies, plans, or programs regarding bicycle facilities.
- Pedestrian Facilities
  - Conflict with adopted policies, plans, or programs regarding pedestrian facilities.
- Transit Service and Facilities
  - Conflict with adopted policies, plans, or programs regarding transit facilities or service.
- Hazards
  - Substantially increase hazards due to geometric design features (e.g., sharp curves or dangerous intersections) or incompatible uses, or inadequate emergency access.

### **Regulatory Setting**

#### State

#### California Department of Transportation

Caltrans is responsible for planning, designing, constructing, operating, and maintaining the State Highway System (SHS). Federal highway standards are implemented in California by Caltrans. Any improvements or modifications to the SHS would need to be approved by Caltrans. The following Caltrans planning documents emphasize the State's focus on transportation infrastructure that supports mobility choice through multimodal options, smart growth, and efficient development.

- Smart Mobility 2010: A Call to Action for the New Decade (Caltrans, 2010a).
- Complete Streets Implementation Action Plan (Caltrans, 2010b).
- California Transportation Plan 2040 (Caltrans, 2016).
- Strategic Management Plan 2015-2020—2019 Update (Caltrans, 2019a).

Caltrans' Local Development – Intergovernmental Review Program (LD-IGR) provides guidance on the evaluation of traffic impacts to State highway facilities. The *Vehicle Miles Traveled-Focused Transportation Impact Study Guide* (Caltrans, 2020a) provides guidance on the evaluation of traffic impacts to State highway facilities. This study guide provides guidance to Caltrans districts, lead agencies, tribal governments, developers, and consultants based on changes to the agency's review process for transportation analysis of land use projects and plans under the updated CEQA *Guidelines*. The guide outlines how Caltrans reviews land use projects with a focus on supporting State land use goals, State planning priorities, and GHG emission reduction goals. It also identifies the possible transportation impacts on the SHS and potential non-capacity increasing mitigation measures for land use projects. The guide also emphasizes that VMT analysis is the primary review focus of Caltrans and references the Office of Planning and Research's (OPR) Technical Advisory as a basis for its guidance, referencing screening thresholds that would identify projects presumed to have a less-than-significant transportation impact. Notably, it recommends use of the thresholds in the Technical Advisory for land use projects. Caltrans supports streamlining for projects that meet these screening thresholds because they help achieve VMT reduction and mode shift goals.

The Interim Local Development Intergovernmental Review Safety Review Practitioners Guidance (Caltrans, 2020b) provides updated guidance to Caltrans districts, lead agencies, developers, and

consultants conducting safety review for proposed land use projects and plans that would affect the SHS. The interim guidance recommends that safety analyses include a review of three primary elements related to transportation safety—design standard compliance, collision history, and collision risk (consistent with the Federal Highway Administration's Systemic Approach to Safety). The interim guidance does not establish specific analysis methods or significance thresholds for determining safety impacts under CEQA. Additionally, Caltrans notes that local agencies may use the interim guidance at their own discretion as a guide for review of local facilities. Finally, the interim guidance states that Caltrans District traffic safety staff will use available data to determine if the proposed project may influence or contribute to significant impacts to the SHS.

#### Senate Bill 743

SB 743, passed in 2013, required the California Governor's OPR to develop new guidelines that address transportation metrics under CEQA. Enacted as part of SB 743 (2013), PRC § 21099, subdivision (b)(1), directed the OPR to prepare, develop, and transmit to the Secretary of the Natural Resources Agency for certification and adoption proposed CEQA *Guidelines* addressing "criteria for determining the significance of transportation impacts of projects within transit priority areas. Those criteria shall promote the reduction of greenhouse gas emissions, the development of multimodal transportation networks, and a diversity of land uses. In developing the criteria, [OPR] shall recommend potential metrics to measure transportation impacts that may include, but are not limited to, vehicle miles traveled, vehicle miles traveled per capita, automobile trip generation rates, or automobile trips generated."

Subdivision (b)(2) of PRC § 21099 further provides that "[u]pon certification of the guidelines by the Secretary of the Natural Resources Agency pursuant to this section, automobile delay, as described solely by level of service or similar measures of vehicular capacity or traffic congestion shall not be considered a significant impact on the environment pursuant to [CEQA], except in locations specifically identified in the guidelines, if any."

OPR published its proposal for the comprehensive updates to the CEQA *Guidelines* in November 2017 which included proposed updates related to analyzing transportation impacts pursuant to SB 743. The updated CEQA *Guidelines* were adopted on December 28, 2018; and according to the new CEQA *Guidelines* § 15064.3, VMT replaced congestion as the metric for determining transportation impacts. The *Guidelines* state that "lead agencies may elect to be governed by these provisions of this section immediately. Beginning July 1, 2020, the provisions of this section shall apply statewide."

To provide guidance to agencies implementing the new CEQA requirements, OPR published the *Technical Advisory on Evaluating Transportation Impacts in CEQA* (Technical Advisory) in December 2018. The Technical Advisory describes considerations agencies may use in selecting VMT metrics, calculation methodologies, and significance thresholds. The Technical Advisory does not mandate the use of specific metrics, methodologies or significance thresholds, because agencies have discretion to select those that are appropriate for the local land use and transportation context.

### Local

#### City of Roseville 2035 General Plan

The following policies from the *City of Roseville 2035 General Plan* (2020) are applicable to the Proposed Project.

- Policy CIRC1.4: Maintain a system of truck routes to provide for the safe and efficient movement of goods and to avoid impacting residential neighborhoods.
- Policy CIRC3.1: Promote transit service that is convenient, cost-effective, and responsive to the challenges and opportunities of serving Roseville and surrounding communities, and explore opportunities for transit innovation and service improvements.
- Policy CIRC3.5: Consider access to health care, community services and employment, and the needs of persons who may be transit-dependent when making decisions regarding transit service.
- **Policy CIRC3.7:** Pursue transit routes that optimize ridership.
- Policy CIRC4.1: The City will review and condition projects as appropriate, to reduce travel demand per capita and per employee by promoting increased density near transit, improving the quality of non-vehicular transportation options, providing incentives for non-vehicular travel, encouraging the mixing of complementary land uses in proximity to one another, and using other feasible methods.
- **Policy CIRC4.3:** Specific Plan Amendments and land use development projects not included in a Specific Plan shall be evaluated for consistency with the City's VMT Impact Standards.
- Policy CIRC4.4: If the evaluation required by CIRC4.3 finds a Specific Plan Amendment or land use development project not included in an adopted Specific Plan is inconsistent with thresholds established within the City's VMT Impact Standards, on-site land use, transportation, and urban design-related VMT-reducing features should be prioritized to demonstrate consistency. If feasible on-site features cannot achieve the VMT threshold, Specific Plan Amendments and land use development projects outside Specific Plan Areas may demonstrate equivalent consistency through off-site actions or fair-share fee contributions, or if consistency cannot be achieved, shall implement all feasible measures.
- Policy CIRC5.1: Develop a comprehensive and safe system of recreational and commuter bicycle routes and trails that provides connections between the City's major destinations (including employment) and housing areas and between its existing and planned bikeways.
- Policy CIRC6.1: Establish and maintain a safe and continuous pedestrian network that provides connections between residential areas and commercial retail and services, employment, public services, parks, and public transit.
- Policy CIRC6.3: Enhance pedestrian-friendly street environments and design public spaces and destinations in a way that encourages walking.
- Policy CIRC6.4: Sidewalks shall be required in all new Specific Plan Areas, with new roadway construction, and with roadway expansion.

 Policy CIRC6.5: In reviewing proposed development projects and implementing public projects, the City will incorporate standards designed to protect the security of pedestrians and minimize the potential for collisions involving pedestrians.

It should be noted that **Policy CIRC2.1** of the City's General Plan requires that the City maintain a Level of Service (LOS) C standard at a minimum of 70% of all signalized intersections and roadway segments in the City during the AM and PM peak hours. However, as described in CEQA *Guidelines* § 15064.3, LOS is no longer an impact under CEQA and is not required to be evaluated under the Proposed Project.

#### West Roseville Specific Plan

Figure 7-1 of the WRSP illustrates the planned roadway system within the WRSP area. At buildout, the WRSP identifies the following major roadway facilities within the vicinity of the Project Site.

- Blue Oaks Blvd. is planned for a six-lane arterial.
- Westbrook Blvd. (previously referred to as West Side Drive) is planned for a six-lane arterial.
- Pleasant Grove Blvd. is planned for a four-lane arterial.
- New traffic signals are planned for the intersections of Blue Oaks Blvd./Westbrook Blvd., Blue Oaks Blvd./Westpark Drive, Westbrook Blvd./Brookstone Drive North, and Westbrook Blvd./Brookstone Drive South.

The WRSP requires the provision of sidewalks on all WRSP area roadways. Planned bikeways include Class II bike lanes on all arterial and collector roadways (including Westbrook Blvd., Pleasant Grove Blvd., and Blue Oaks Blvd.) and a network of off-street Class I shared-use paths.

### Traffic Impact Fee Programs

The City currently participates in four traffic mitigation fee programs to fund capital projects in the City and in south Placer County. Within the City, traffic impact fees are used to fund improvements contained in the Capital Improvement Program (CIP). The funding for those improvements is nexus-based and is designed to fund improvements. The fee structure considers both the number and length of trips generated by new land developments. As such, it is considered a type of VMT-based fee program. The traffic mitigation fees are collected by the participating agencies at building permit issuance. The payment of City impact fees in lieu of improvements has typically been determined to be acceptable mitigation for transportation impacts caused by a project.

### City of Roseville Bicycle Master Plan

The *City of Roseville Bicycle Master Plan* (2008) includes the following policies that are relevant to the project:

- Support facilities that encourage bicycling should, to the extent feasible, be made a standard component of all new public and private projects.
- Provide short-term bike parking (bike racks) conveniently located at businesses entrances and safe, secure long-term covered bike parking (lockers, cages, rooms) at employment sites.
- Where construction operations occur near Class II or III bikeways, the developer/contractor will be responsible for maintaining clear and clean paths of travel.

 Street maintenance overlay projects and other construction projects within the public right-ofway and along designated bikeways shall be reviewed for conformance with the Bicycle Master Plan. Where existing facilities are not in conformance with the Bicycle Master Plan and current City standards, the facilities may be brought up to standards where determined feasible by the Public Works Director/City Engineer.

Figure 5 of the Bicycle Master Plan illustrates future proposed bicycle facilities throughout the City. Within the Project Site vicinity, the Bicycle Master Plan identifies new Class II bike lanes and a new Class I shared-use path on Westpark Drive. Additionally, the Bicycle Master Plan identifies a new Class I shared-use path along Kaseberg Creek (generally traversing east-west along the northerly side of Blue Oaks Blvd.).

#### City of Roseville Pedestrian Master Plan

The *City of Roseville Pedestrian Master Plan* (2011) was adopted by the City Council to establish policies, projects, and programs that improve the pedestrian system in the City and increase walking for transportation, recreation, and health. The Pedestrian Master Plan includes goals, policies, and implementation measures for pedestrian improvements and programs; a recommended pedestrian network; and a CIP that establishes a 20-year framework for improvements to the pedestrian environment. The Pedestrian Master Plan includes the following policies that are relevant to the Proposed Project:

- Provide continuous and direct pedestrian connections between residential areas, schools, shopping areas, public services, employment centers, parks, and public transit stops.
- Include sidewalks in the planning and design of all new, reconstructed or widened streets.
   Sidewalks should be installed on both sides of the street, unless circumstances call for an exception.
- Sidewalks and street crossings should provide access for all people, regardless of physical abilities, consistent with the Americans with Disabilities Act (ADA) and ADA Transition Plan.

Figure 8 of the Pedestrian Master Plan illustrates ranked sidewalk gap closure projects throughout the City. The Pedestrian Master Plan does not identify ranked sidewalk gap closure projects within the vicinity of the Project Site.

### City of Roseville Final Short-Range Transit Plan 2018–2025

The *City of Roseville Final Short-Range Transit Plan (SRTP) 2018-2025* (LSC, 2018) provides a detailed business plan to guide transit improvements in the City. The plan reviews demographics and transit needs, evaluates effectiveness and efficiency of existing services, analyzes a wide range of system options, and provides operational, capital and institutional plans, including an implementation plan. The City's plan was prepared jointly with the development of parallel SRTPs for Placer County Transit, Auburn Transit, and the Western Placer Consolidated Transit Service Agency. The plan acknowledges there are many large development projects in West Roseville that could increase transit demand in the area by 2025. To this end, Figure 25 of the SRTP shows three concept bus routes that would operate on Blue Oaks Blvd., Pleasant Grove Blvd., or Vista Grande Blvd. west of Fiddyment Road.

The SRTP recommends a detailed transit master planning process for West Roseville. As noted on page 170 of the SRTP, "While general land uses and policies have been defined for these areas (including the need for transit services and the provision of funding strategies for transit), specific routes, stops and schedules will depend on more detailed planning to be developed over the next several years. Once this detail is available, transit master planning for these areas should be conducted. An additional route into the area along the Blue Oaks Blvd. corridor will ultimately be warranted."

#### City of Roseville Design and Construction Standards

Section 4 of the 2021 Amendments to City of Roseville Design and Construction Standards provides guidance for how to analyze VMT impacts of proposed land developments within the City. The following guidance and recommendations are contained in that document (TS16 through TS22):

- A project may be screened from additional VMT analysis if it meets any of nine distinct screening criteria.
- A quantitative study of VMT analysis is generally required if the project does not meet any of the conditions for screening. For non-residential projects, analysis should be based on VMT per service population, where service population consists of the total number of residents and employees. The service population methodology includes home-based production VMT and VMT from all other sources, including trips attracted from homes outside of the area into the area for work, shopping, or other purposes and trips with neither end at the home (such as from work to shopping). VMT is based on the full length of each trip, including distance outside of the City. VMT estimates are to be produced using the City of Roseville travel demand model.
- An alternative metric (e.g., VMT/employee) may be applied if it relies on the data and analysis of the current citywide VMT analysis and is reviewed and approved by the City.
- Factors to convert Roseville travel forecasting model inputs (i.e., square footage) to employment (as used in development of the General Plan) are presented in Table VMT-1 of the General Plan.
- The analysis conducted for VMT studies shall be documented in a report for review by the City, with supporting tables and figures. It shall be the intent of the VMT study to evaluate the reasonable worst-case impacts for the proposed development allowed by zoning unless a specific use/user is identified by the applicant.
- A project would have a significant impact if it exceeded a threshold of which is 15% below existing Citywide development VMT (baseline VMT per service population for non-residential projects).
- If a proposed project can be shown to result in a net overall decrease in total City VMT when compared to baseline VMT, the project would lead to a less-than-significant transportation impact.
- If screening is not used, explanation should be provided on how VMT was calculated. This should include a description of metrics, models and tools, inputs for the analysis, and thresholds used.
- If it is concluded that the project would exceed the significance threshold, a list of feasible mitigation measures which would either reduce impacts to below the threshold, or reduce

impacts to the extent feasible shall be provided, beginning with on-site measures. The VMT-reducing effects of each measure shall be quantified to the extent feasible.

## 3.18.3 DISCUSSION OF IMPACTS

## **Question A**

Would the project: Conflict with a program, plan, ordinance or policy addressing the circulation system, including transit, roadway, bicycle and pedestrian facilities?

### No New Impact.

**Transit Facilities**: As described previously, fixed-route bus service is not currently provided within the vicinity of the Project Site. Roseville Transit Dial-a-Ride service provides on-demand transit service to the Project Site. Farside bus turnouts are currently present on both northbound and southbound Westbrook Blvd. at Brookstone Drive South to accommodate future bus service. Moreover, the Proposed Project would include the provision of bus parking within the on-site parking lots to accommodate buses and shuttle associated with tournaments and other events. The Proposed Project would not cause a physical disruption to existing transit service or facilities. The Proposed Project would not interfere with the implementation of planned transit service or facilities identified in the City's General Plan, the WRSP, or the City's SRTP. No new Impacts would occur related to transit.

**Roadway Facilities**: Impacts to the roadway system would be significant if VMT thresholds were exceeded. As described in Question B below, the Proposed Project would result in a net decrease of 11,275 total daily weekday VMT when compared to the VMT that would be generated by the Project Site if it were developed with its planned land uses. Therefore, impacts to VMT would be less than significant and no new impact would occur compared to the WRSP EIR.

**Bicycle Facilities**: As shown on Figure 3 of **Attachment H**, a continuous set of on-street and/or off-street bicycle facilities are present to connect the Project Site with surrounding neighborhoods. The Proposed Project would not modify these existing bicycle facilities or implement new bicycle facilities. A bicyclist could ride on Class II bike lanes continuously from the Project Site along Westbrook Blvd. to Blue Oaks Blvd., Pleasant Grove Blvd., and beyond. Similarly, bicyclists could ride on the existing Class I shared-use path along Curry Creek to access the Project Site from various nearby residential communities such as Westpark. While the Project Site does not have continuous access to the City's Class I off-street path system, City policies related to biking do not mandate this be present to achieve consistency with policies because continuous Class II bike lanes are provided to accommodate bicycle travel. The Proposed Project would not cause a physical disruption to existing bicycle facilities. Moreover, the Proposed Project would not interfere with the implementation of planned bicycle facilities identified in the City's General Plan, West Roseville Specific Plan, or Bicycle Master Plan. No new impacts would occur related to bicycle facilities.

**Pedestrian Facilities**: The Proposed Project would not cause a physical disruption to existing pedestrian facilities. Moreover, the Proposed Project would not interfere with the implementation of planned pedestrian facilities identified in the City's General Plan, WRSP, or Pedestrian Master Plan. As shown on Figure 3 of **Attachment H**, continuous pedestrian facilities are currently lacking on Westbrook Blvd. near

the Project Site. In addition to constructing new pedestrian pathways internal to the Project Site, the Proposed Project would include the construction of new sidewalks on the easterly side of Westbrook Blvd. along the Project Site frontage. The Transportation Impact Study (**Attachment H**) noted that sidewalk gaps would remain that would discourage people from walking to and from the Project Site, which would be inconsistent with City General Plan Policies CIRC 6.1, CIRC 6.3, and CIRC 6.5, which call for establishing and maintaining a safe and continuous pedestrian network that encourages walking. However, sidewalk improvements connecting remaining sidewalk gaps on the easterly side of Westbrook Blvd. between Blue Oaks Blvd. and Payson Avenue would be constructed as a condition of development of the adjacent parcels, as required by City Design and Improvement Standards, and the Roseville Municipal Code Section 13.08.020 (Streets and Sidewalks). No new impacts would occur related to pedestrian facilities.

Construction of the Proposed Project would result in temporary lane closures. Lane closures, if not properly regulated, could potentially conflict with a program, plan, ordinance, or policy addressing the circulation system. This would be a potentially significant impact. However, compliance with City *Construction and Design Standards* would require the preparation and approval of a Traffic Management Plan prior to the start of construction activities. The Traffic Management Plan would describe the locations and duration of anticipated lane closures and would ensure that adequate emergency access is provided to all land uses adjacent to construction activities. Therefore, based on the above, the Proposed Project would not conflict with an applicable plan, ordinance, or policy addressing the circulation system, including transit, roadway, bicycle, and pedestrian facilities, and no new impacts would occur.

## **Question B**

Would the project: Conflict or be inconsistent with CEQA Guidelines § 15064.3, subdivision (b)?

**No New Impact**. Section 15064.3 was recently added to the CEQA *Guidelines* and describes specific considerations for evaluating a project's transportation impacts. Section 15064.3(b) establishes VMT as the most appropriate measure of transportation impacts, shifting away from the use of LOS analysis that evaluates a project's impacts on traffic conditions at nearby roadways and intersections.

Page 4.3-29 of the *City of Roseville General Plan Update Final EIR* (2020) contains the following statements regarding VMT analysis: "Quantitative analysis would not be required if it can be demonstrated that a project is consistent with the General Plan and would generate VMT which is equivalent to or less than what was assumed in this General Plan EIR."

Following the preparation of the General Plan Update and the accompanying *City of Roseville General Plan Update Final EIR*, the City's travel demand model and VMT metrics were updated as part of the City's Housing Element Update and accompanying *Final Transportation Impact Study for the Roseville Housing Element Update*. This effort was more than just a study of modifications in zoning for the Housing Element Update, which was adopted by the City Council on August 18, 2021. Accordingly, the VMT impact analysis presented in the *Final Transportation Impact Study for the Roseville Housing Element Update* represents the most comprehensive and up-to-date VMT metrics for the City. Page TI 16-22 of the January 2021 Amendments to the City of Roseville Design and Constructions Standards contains the following statements regarding VMT analysis:

"A project may be screened from additional VMT analysis if it meets one or more of the following criteria. These criteria are based on the Governor's [OPR] Technical Advisory on Evaluating Transportation Impacts in CEQA."

1. Within Scope of Prior CEQA Analysis. The VMT generated by the Proposed Project is within the scope of a prior CEQA analysis, and is therefore covered by a prior analysis, Prior analysis includes analysis performed for the General Plan.

VMT for the Proposed Project was calculated and compared to the VMT of the original planned uses of the Project parcels under the WRSP. Refer to **Section 3.18.2** above for the methodology used to calculate VMT. As shown in **Table 3-16**, the Proposed Project, if implemented, would result in a net decrease of 11,275 total daily weekday VMT when compared to the VMT that would be generated by the site if it were developed with its planned land uses under the WRSP EIR. Therefore, the Proposed Project would generate less VMT than what was proposed in the WRSP EIR and would be consistent with CEQA *Guidelines* § 15064.3 (b). No new impact would occur compared to the WRSP EIR.

LAND USE	QUANTITY	DAILY VEHICLE TRIPS	DAILY VMT <sup>1</sup>
Planned Land Uses <sup>2</sup>			
Park – Parcel WB-50E	3.1 acres	8	54
Park (Sports Complex) – Parcel WB- 60A	6 fields <sup>3</sup>	2,870	22,344 <sup>4</sup>
Industrial – Parcel WB-60B	30 acres (561.924 ksf) <sup>5</sup>	2,304 <sup>6</sup>	24,192 <sup>7</sup>
	Total	5,182	46,590
Proposed Roseville Sports Complex Pr	oject		•
Roseville Soccer Complex	10 fields	4,800	35,314 <sup>4</sup>
	Total	4,800	35,314
Difference (Project Minus Planned)			
	Total	-382	-11,275

#### TABLE 3-16. WEEKDAY VEHICLE MILES TRAVELED COMPARISON

Notes:

<sup>1</sup> Refer to technical appendix of Attachment H for detailed calculations.

<sup>2</sup> Planned land uses represent those identified in the West Roseville Specific Plan.

<sup>3</sup> Planned 25.2-acre sports complex would accommodate an estimated 6 fields.

<sup>4</sup> Average trip lengths for trips derived based on the geographic distribution of residents aged 5 to 17 years old in Roseville, Rocklin, Lincoln, Loomis, Granite Bay, Antelope, Foothill Farms, Citrus Heights, Orangevale, Fair Oaks, Carmichael, North Highlands, Rio Linda, and Elverta based on US Census 2020 ACS data and their respective travel distances to/from the project site. In both scenarios, three fields would be utilized by the Placer United Soccer Club, which would draw from all of these communities. The remaining fields would be utilized by local teams and would draw from Roseville only.

<sup>5</sup> Floor area ratio (FAR) of 0.43 derived from the proposed industrial park project analyzed in the Roseville Industrial Park EIR.

<sup>6</sup> Trip generation based on trip rates from *Trip Generation Manual*, 11<sup>th</sup> Edition (ITE 2021).

<sup>7</sup> Average trip length of 10.5 miles derived from the proposed industrial park project analyzed in the Roseville Industrial Park EIR. Source: **Attachment H** 

### Question C

Would the project: Substantially increase hazards due to a geometric design feature (e.g., sharp curves or dangerous intersections) or incompatible uses (e.g., farm equipment)?

**No New Impact**. The Proposed Project would modify the Westbrook Blvd./Brookstone Drive North and Westbrook Blvd./Brookstone Drive South intersections. The proposed intersection modifications would adhere to applicable City roadway design standards. The Proposed Project would not include any modifications to the existing circulation system in the vicinity of the Project Site that would result in a traffic safety hazard. Therefore, the Proposed Project would not substantially increase hazards due to a geometric design feature or incompatible uses. No new impact would occur.

### **Question D**

Would the project: Result in inadequate emergency access?

**No New Impact**. Roseville's existing roadway and transportation network provides accessibility for fire, police, and other emergency service providers. Additionally, traffic signals in the City include emergency vehicle pre-emption equipment that would allow emergency responders to turn the signal green, allowing for efficient access to the scene. The Proposed Project would not create roadway and transportation facilities that impede access for emergency response vehicles.

Construction of the Proposed Project could result in temporary lane closures. Lane closures, if not properly regulated, could potentially result in inadequate emergency access. This would be a potentially significant impact. However, compliance with the City of Roseville *Construction and Design Standards* would require the preparation and approval of a Traffic Management Plan prior to the start of construction activities. The Traffic Management Plan would describe the locations and duration of anticipated lane closures and would ensure that adequate emergency access is provided to all land uses adjacent to construction activities. No new impact would occur.

### **Cumulative Impacts**

**No New Impact**. As described above, the Proposed Project would not have a significant impact on VMT. The Proposed Project, as well as other potential construction projects in the vicinity, would be required to implement a Traffic Management Plan, which would ensure that no transportation impacts would

occur related to adequate emergency access. Therefore, the Proposed Project would not contribute to cumulative impacts and no new impact would occur.

## 3.18.4 **MITIGATION MEASURES**

The Proposed Project would not result in any new potentially significant impact to transportation not already analyzed in the WRSP EIR. Therefore, no new mitigation measures would be necessary.

# 3.19 Tribal Cultural Resources

### 3.19.1 Environmental Checklist

TRIBAL CULTURAL RESOURCES	New Significant Impact	Substantially More Severe Significant Impact	Less-Than- Significant Impact with Additional Mitigation	No New Impact
Would the project:				
a) Would the project cause a substantial adverse change in the significance of a tribal cultural resource, defined in Public Resources Code § 21074 as either a site, feature, place, cultural landscape that is geographically defined in terms of the size and scope of the landscape, sacred place, or object with cultural value to a California Native American tribe, and that is:				
i. Listed or eligible for listing in the California Register of Historical Resources, or in a local register of historical resources as defined in Public Resources Code section 5020.1(k), or				
<ul> <li>A resource determined by the lead agency, in its discretion and supported by substantial evidence, to be significant pursuant to criteria set forth in subdivision (c) of Public Resources Code § 5024.1. In applying the criteria set forth in subdivision (c) of Public Resource Code § 5024.1, the lead agency shall consider the significance of the resource to a California Native American tribe.</li> </ul>				

## 3.19.2 **Setting**

California Native American prehistoric, historic, archaeological, cultural, and sacred places are essential elements in tribal cultural traditions, heritages, and identities. Because CEQA calls for a sufficient degree of analysis, tribal knowledge about the land and tribal cultural resources at issue are included in environmental assessments for projects that may have a significant impact on tribal cultural resources (TCR). TCRs can only be identified by members of the Native American community, thus requiring consultation under CEQA.

## **Regulatory Context**

AB 52, signed into law in 2014, established a new category of resources in CEQA called "tribal cultural resources" that considers the tribal cultural values in addition to the scientific and archaeological values when determining impacts and mitigation. Pursuant to PRC, Division 13, § 21074, TCRs can be either:

- 1. Sites, features, places, cultural landscapes, sacred places, and objects with cultural value to a California Native American tribe that are either:
  - a. Included or determined to be eligible for inclusion in the CRHR; or
  - b. Included in a local register of historical resources as defined in subdivision (k) of Section 5020.1.
- A resource determined by the lead agency, in its discretion and supported by substantial evidence, to be significant pursuant to the eligibility criteria for the CRHR (PRC § 5024.1(c)). In applying these criteria, the lead agency must consider the significance of the resource to a California Native American Tribe.

Native American tribes traditionally and culturally affiliated with a geographic area may have expertise concerning their TCRs. In light of this, AB 52 requires that, within 14 days of a decision to undertake a project or determination that a project application is complete, a lead agency shall provide written notification to California Native American tribes that have previously requested placement on the agency's notice list. Notice to tribes shall include a brief project description, location, lead agency contact information, and the statement that the tribe has 30 days to request consultation. The lead agency shall begin the consultation process within 30 days of receiving a request for consultation from a tribe.

## Consultation

A request was sent to the NAHC on March 22, 2022 asking for a search of the Sacred Lands File and for a list of contacts who might have information regarding cultural resources within the Proposed Project area. The NAHC responded on April 8, 2022. The City completed AB 52 consultation, sending notification letters on February 3, 2022 to the following tribes: UAIC, Ione Band of Miwok Indians, Tsi Akim Maidu, Shingle Springs Band of Miwok Indians, and Wilton Rancheria. Responses were received from UAIC and Wilton Rancheria, initiating consultation. However, Wilton Rancheria did not respond to subsequent communication and a letter was sent on April 19, 2022 closing consultation with the Wilton Rancheria.

UAIC responded on February 18, 2022 stating that they had no knowledge of TCRs near the Project Site and asking that both recommendations and unanticipated discovery mitigation measures be added to the Subsequent IS. UAIC is a federally recognized Tribe comprised of both Miwok and Maidu (Nisenan) Tribal members who are traditionally and culturally affiliated with the area surrounding the Proposed Project. The Tribe has a deep spiritual, cultural, and physical ties to their ancestral land and are contemporary stewards of their culture and landscapes. The Tribal community represents a continuity and endurance of their ancestors by maintaining their connection to their history and culture. It is the Tribe's goal to ensure the preservation and continuance of their cultural heritage for current and future generations. UAIC stated that they conducted a records search for the identification of TCRs for the Proposed Project which included a review of pertinent literature and historic maps, and a records search using UAIC's Tribal Historic Information System (THRIS). UAIC's THRIS database is composed of UAIC's areas of oral history, ethnographic history, and places of cultural and religious significance, including UAIC Sacred Lands that are submitted to the NAHC. The THRIS resources shown in this region also include previously recorded indigenous resources identified through the California Historic Resources Information System Center as well as historic resources and survey data. UAIC provided recommended mitigation measures regarding post-review discovery procedures, which have been included as **Mitigation Measure TCR-1** below.

## 3.19.3 DISCUSSION OF IMPACTS

## Question A

Would the project: Would the project cause a substantial adverse change in the significance of a tribal cultural resource, defined in Public Resources Code § 21074 as either a site, feature, place, cultural landscape that is geographically defined in terms of the size and scope of the landscape, sacred place, or object with cultural value to a California Native American tribe, and that is: Listed or eligible for listing in the California Register of Historical Resources, or in a local register of historical resources as defined in PRC § 5020.1(k)?

**Less-Than-Significant Impact with Additional Mitigation**. As discussed above in **Section 3.6**, no TCRs were identified during cultural resources investigations or during consultation with Native American tribes. However, there is the possibility that unanticipated discoveries of subsurface archaeological deposits or human remains may occur. This is a potentially significant impact. MM 4.8-1 and MM 4.8-2 of the WRSP EIR, which provide for the protection of unanticipated finds made during ground disturbing activities, would reduce impacts to TCRs to a less-than-significant level. During consultation performed in 2022, UAIC provided new recommended mitigation measures to ensure proper post-review discovery procedures. These measures are included as **Mitigation Measure TCR-1** below. With implementation of new **Mitigation Measure TCR-1**, impacts would be less than significant.

## **Question B**

Would the project: Would the project cause a substantial adverse change in the significance of a tribal cultural resource, defined in Public Resources Code § 21074 as either a site, feature, place, cultural landscape that is geographically defined in terms of the size and scope of the landscape, sacred place, or object with cultural value to a California Native American tribe, and that is: A resource determined by the lead agency, in its discretion and supported by substantial evidence, to be significant pursuant to criteria set forth in subdivision (c) of Public Resources Code § 5024.1. In applying the criteria set forth in subdivision (c) of Public Resource Code § 5024.1, the lead agency shall consider the significance of the resource to a California Native American tribe.

**Less-Than-Significant Impact with Additional Mitigation**. As discussed in **Section 3.6**, no TCRs were identified during cultural resources investigations. However, there is the possibility that unanticipated discoveries of subsurface archaeological deposits or human remains may occur. This is a potentially significant impact. MM 4.8-1 and MM 4.8-2 of the WRSP EIR, which provide for the protection of

unanticipated finds made during ground disturbing activities, would reduce impacts to TCRs to a less-than-significant level. During consultation performed in 2022, UAIC provided a new recommended mitigation measures to ensure proper post-review discovery procedures. These measures are included as **Mitigation Measure TCR-1** below. With implementation of new **Mitigation Measure TCR-1**, impacts would be less than significant.

## **Cumulative Impacts**

**Less-Than-Significant Impact with Additional Mitigation**. Development of the Proposed Project may impact TCRs, adding to cumulative impacts from other projects in the region. TCRs that could be affected by the Proposed Project as well as others in the region are subject to protections under PRC §§ 5024.1, 21083.2, and 21084.1, and CEQA *Guidelines* § 15064.5. Given the non-renewable nature of TCRs, any impact to TCRs is potentially cumulatively considerable. If resources are uncovered during construction, application of the consultation process under WRSP EIR MM 4.8-1 and MM 4.8-2, and new **Mitigation Measure TCR-1** would reduce impacts to TCRs to a less-than-significant level. Application of similar measures to TCRs located within the region would similarly reduce the Proposed Project's incremental contribution to cumulative impacts to TCRs to a less-than-significant level.

# 3.19.4 MITIGATION MEASURES

## TCR-1 Post-Review Discovery Procedures

If subsurface deposits believed to be cultural or human in origin, or TCRs, are discovered during construction, all work shall halt within a 100-foot radius of the discovery, and the Construction Manager shall immediately notify the City's Development Services Director by phone. The Construction Manager shall also immediately contact a qualified professional archaeologist, meeting the Secretary of the Interior's Professional Qualification Standards for archaeology and subject to approval by the City, to evaluate the significance of the find and develop appropriate management recommendations. All management recommendations shall be provided to the City in writing for the City's review and approval. If recommended by the qualified professional and approved by the City, this may include modification of the no-work radius.

The professional archaeologist must make a determination, based on professional judgement and supported by substantial evidence, within one business day of being notified, as to whether or not the find represents a cultural resource or has the potential to be a TCR. The subsequent actions will be determined by the type of discovery, as described below. These include: 1) a work pause that, upon further investigation, is not actually a discovery and the work pause was simply needed in order to allow for closer examination of soil (a "false alarm"); 2) a work pause and subsequent action for discoveries that are clearly not related to TCRs, such as can and bottle dumps, artifacts of European origin, and remnants of built environment features; and 3) a work pause and subsequent action for discoveries that are likely related to TCRs, such as midden soil, bedrock mortars, groundstone, or other similar expressions.

Whenever there is question as to whether or not the discovery represents a TCR, culturally affiliated tribes shall be consulted in making the determination. Whenever a tribal monitor is present, the monitor shall be consulted.

The following processes shall apply, depending on the nature of the find, subject to the review and approval of the City:

- Response to False Alarms: If the professional archaeologist determines that the find is negative for any cultural indicators, then work may resume immediately upon notice to proceed from the City's representative. No further notifications or tribal consultation is necessary because the discovery is not a TCR of any kind. The professional archaeologist shall provide written documentation of this finding to the City.
- **Response to Non-Tribal Discoveries:** If a tribal monitor is not present at the time of discovery and a professional archaeologist determines that the find represents a non-TCR from any time period or cultural affiliation, the City shall be notified immediately, to consult on a finding of eligibility and implementation of appropriate treatment measures, if the find is determined to be a Historical Resource under CEQA, as defined in CEQA Guidelines § 15064.5(a). The professional archaeologist shall provide a photograph of the find and a written description to the City. The City will notify the tribe(s) who, in writing, requested notice of unanticipated discovery of non-TCRs. Notice shall include the photograph and description of the find, and a tribal representative shall have the opportunity to determine whether or not the find represents a TCR. If a response is not received within 24 hours of notification (none of which time period may fall on weekends or City holidays), the City will deem this portion of the measure completed in good faith as long as the notification was made and documented. If requested by a tribe(s), the City may extend this timeframe, which shall be documented in writing (electronic communication may be used to satisfy this measure). If a notified tribe responds within 24 hours to indicate that the find represents a TCR, then the Response to Tribal Discoveries portion of this measure applies. If the tribe does not respond or concurs that the discovery is non-tribal, work shall not resume within the no-work radius until the City, through consultation as appropriate, determines that the site either: 1) is not a Historical Resource under CEQA, as defined in CEQA Guidelines § 15064.5(a); or 2) that the treatment measures have been completed to its satisfaction.
- Response to Tribal Discoveries: If the find represents a tribal or potentially TCR that does not include human remains, the tribe(s) and City shall be notified. The City will consult with the tribe(s) on a finding of eligibility and implement appropriate treatment measures, if the find is determined to be either a Historical Resource under CEQA, as defined in CEQA *Guidelines* § 15064.5(a), or a TCR, as defined in PRC § 21074. Preservation in place is the preferred treatment, if feasible. Work shall not resume within the no-work radius until the City, through consultation as appropriate, determines that the site either: 1) is not a Historical Resource under CEQA, as defined in PRC § 21074; or 3) that the treatment measures have been completed to its satisfaction.
- Response to Human Remains: If the find includes human remains, or remains that are potentially human, the construction supervisor or on-site archaeologist shall ensure reasonable protection measures are taken to protect the discovery from disturbance (AB 2641) and shall notify the City and Placer County Coroner (per § 7050.5 of the Health and Safety Code). The

provisions of § 7050.5 of the California Health and Safety Code, § 5097.98 of the California PRC, and AB 2641 shall be implemented. If the Coroner determines the remains are Native American and not the result of a crime scene, the Coroner will notify the NAHC, which then will designate a Native American Most Likely Descendant (MLD) for the project (PRC § 5097.98). The designated MLD will have 48 hours from the time access to the property is granted to make recommendations concerning treatment of the remains. PRC § 5097.94 provides structure for mediation through the NAHC if necessary. If the landowner does not agree with the recommendations of the MLD, the NAHC can mediate (PRC § 5097.94).

If no agreement is reached, the landowner must rebury the remains in a respectful manner where they will not be further disturbed (PRC § 5097.98). This will also include either recording the site with the NAHC or the appropriate Information Center; using an open space or conservation zoning designation or easement; or recording a reinternment document with the county in which the property is located (AB 2641). Work shall not resume within the no-work radius until the City, through consultation as appropriate, determines that the treatment measures have been completed to its satisfaction.

# 3.20 UTILITIES/SERVICE SYSTEMS

## 3.20.1 ENVIRONMENTAL CHECKLIST

	UTILITIES/SERVICE SYSTEMS	New Significant Impact	Substantially More Severe Significant Impact	Less-Than- Significant Impact with Additional Mitigation	No New Impact
Wo	ould the project:				
a)	Require or result in the relocation or construction of new or expanded water, wastewater treatment or storm water drainage, electric power, natural gas, or telecommunications facilities, the construction or relocation of which could cause significant environmental effects?				
b)	Have sufficient water supplies available to serve the project and reasonably foreseeable future development during normal, dry and multiple dry years?				
c)	Result in a determination by the wastewater treatment provider, which serves or may serve the project that it has adequate capacity to serve the project's projected demand in addition to the provider's existing commitments?				
d)	Generate solid waste in excess of state or local standards, or in excess of the capacity of local infrastructure, or otherwise impair the attainment of solid waste reduction goals?				
e)	Comply with federal, state, and local management and reduction statutes and regulations related to solid waste?				$\boxtimes$

## 3.20.2 **Setting**

### **Regulatory Setting**

### California Integrated Waste Management Act

AB 939, the California Integrated Waste Management Act, mandates management of non-hazardous solid waste throughout California. The purpose of AB 939 is to reduce, recycle, and reuse solid waste generated in the State to the maximum extent feasible; improve regulation of existing solid waste landfills; ensure that new solid waste landfills are environmentally sound; streamline permitting

procedures for solid waste management facilities; and specify the responsibilities of local governments to develop and implement integrated waste management programs.

#### California Green Building Standards Code

CALGreen requires that at least 50% of the weight of non-hazardous job site debris generated by new construction be recycled, reused, or otherwise diverted from landfill disposal. CALGreen requires submission of plans and verifiable post-project documentation to demonstrate compliance.

#### City of Roseville Ordinance 4822

This Ordinance is known as the "Urban Stormwater Quality Management and Discharge Control Ordinance" and was designed to reduce pollutants in stormwater discharge and prohibits non-stormwater discharges into the stormwater system.

#### **Environmental Setting**

#### Electric Power, Natural Gas, and Telecommunications Facilities

The Roseville Electric Utility provides electrical services to the City, including the Project Site (Roseville Electric Utility, 2019). Overhead power lines are present on the Project Site. The Roseville Electric Utility produces a portion of the energy needed to meet the electrical demands of the City through the REP. The Roseville Electric Utility also receives power from the federal government, the Northern California Power Agency, and the open electricity market (Roseville Area Chamber of Commerce, n.d.). At the time the WRSP EIR was drafted, it was proposed that the electrical demands of the WRSP area would be met by either the Roseville Electric Utility or PG&E. The REP was proposed at the time and was not considered as an electricity source for the Roseville Electric Utility in the WRSP EIR.

PG&E provides natural gas in the vicinity of the Project Site. Based on mapping of PG&E natural gas lines, there is an existing PG&E natural gas line running along the eastern boundary of the Project Site that connects to the Pleasant Grove WWTP and the REP (PG&E, 2022). A PG&E easement is located along the eastern border of the Project Site. The WRSP EIR identified PG&E as the anticipated natural gas provider for the WRSP area.

Various private telecommunications providers provide telecommunication services to the City and the WRSP area.

#### Water Supply

According to the City of Roseville's 2021 water quality report, potable water in the City is provided via surface water sources such as Folsom Lake, and via groundwater (City, 2021). A portion of the potable water supply is provided by the Placer County Water Agency. Additionally, the City maintains a recycled water program that provides recycled water to areas like parks and golf courses for water uses such as landscaping irrigation (City, 2022c). As discussed in **Section 2.3.3**, existing municipal water lines exist in the vicinity of the Project Site along Westbrook Blvd. in a north-south direction (24 inch), along Durango Way (6 inch), and Brookstone Drive at two locations north (6 inch) and south (8 inch) of Durango Way in

an east-west direction. The WRSP EIR considered both surface and groundwater supplies to service the WRSP area.

#### Wastewater Collection and Treatment

Wastewater treatment in the City is largely provided by the Pleasant Grove WWTP and the Dry Creek Wastewater Treatment Plant. According to Table 4.11-12 of the WRSP EIR, the WRSP is expected to produce 2,828,665 gallons per day of wastewater for treatment at the Pleasant Grove WWTP The Pleasant Grove WWTP is located adjacent to the Project Site, west of Phillip Road and south of Blue Oaks Blvd. In 2019, the Pleasant Grove WWTP received approval to expand its capacity, following which it will have a 10.8 million gallon per day capacity (City, 2022d).

#### Solid Waste Collection and Disposal

Solid waste services to the Project Site would be provided the City. Collected solid waste would be delivered to the Western Placer Waste Management Authority facility located on Fiddyment Road. The Western Placer Waste Management Authority owns a Material Recovery Facility (MRF) which receives, separates, processes, and markets recyclable materials removed from the waste stream. Residual waste is transferred to the Western Placer Waste Management Authority's Western Regional Sanitary Landfill located on the same site.

### Drainage

A Drainage and Utility Plan is included as Sheet L5.1 of **Attachment B**. Stormwater runoff volumes were modeled within Section 4.12 of the WRSP EIR. A stormwater drainage system is maintained by the City, and there is a gutter with storm drains present along Westbrook Blvd. adjacent to the Project Site.

# 3.20.3 DISCUSSION OF IMPACTS

# Question A

Would the project: Require or result in the relocation or construction of new or expanded water, wastewater treatment or storm water drainage, electric power, natural gas, or telecommunications facilities, the construction or relocation of which could cause significant environmental effects?

#### No New Impact.

#### Water Supply

As discussed above, the Proposed Project would tie into the existing municipal utilities. The Proposed Project is within the scope of the size of the Regional Sports Park originally anticipated by the WRSP EIR and would not require water in addition to what was evaluated in the WRSP EIR. Movement of the Proposed Project from the location identified in the WRSP EIR to the Project Site would not require additional expansion, relocation, or new construction of water supply facilities as municipal connections are already available adjacent to the Project Site. The WRSP EIR evaluated the expansion and new construction of water delivery systems and available water needed to ensure the WRSP area was adequately supplied with water. The WRSP EIR determined that impacts resulting from expansion and new construction of water delivery systems were less than significant and that no mitigation would be required. No relocation of facilities was anticipated. The Proposed Project would not require the expansion, relocation, or new construction of water supply facilities beyond those already anticipated in the WRSP EIR. Therefore, no new impact would occur.

#### Wastewater Treatment

The Proposed Project would include public restrooms, which would require wastewater treatment. The size of the Proposed Project is within the scope of the Regional Sports Park originally analyzed in the WRSP; therefore, the number of restrooms necessary to support the Proposed Project would not exceed what would have been necessary for the project anticipated in the WRSP EIR, and sewer connections are available without expanding, constructing, or relocating infrastructure. The Pleasant Grove WWTP, which is adjacent to the Project Site, would service the Proposed Project, consistent with the analysis in the WRSP EIR. As discussed above, a WWTP expansion was approved in 2019 and would further expand the capacity of the Pleasant Grove WWTP. The WRSP EIR determined that impacts resulting from expansion and new construction of wastewater treatment systems could pose a significant environmental impact. No relocation of facilities was anticipated. Mitigation was included in the WRSP EIR (MM 4.11-5) to reduce these impacts to a less-than-significant level. The Proposed Project would not require the expansion, relocation, or new construction of wastewater facilities beyond those already anticipated in the WRSP EIR. Therefore, there would be no new impact.

#### Stormwater Drainage

A Drainage and Utility Plan is included as Sheet L5.1 of **Attachment B**. The Proposed Project is within the size of the Regional Sports Park originally anticipated in the WRSP EIR and would not result in an increase in stormwater runoff when compared to the Regional Sports Park originally identified in the WRSP. Movement of the Complex to the Project Site would also not impact the analysis presented in the WRSP EIR as the storm drain system is interconnected and drains to the same system. The WRSP EIR determined that impacts resulting from expansion and new construction of storm drainage systems could pose a significant environmental impact. No relocation of facilities was anticipated. Mitigation was included in the WRSP EIR (MM 4.12-2 Pay fair-share of Roseville regional stormwater retention facility improvements) to reduce these impacts to a less-than-significant level. The Proposed Project would not require the expansion, relocation, or new construction of stormwater drainage facilities beyond those already anticipated in the WRSP EIR. Therefore, there would be no new impact.

#### Electric, Natural Gas, and Telecommunications

As discussed above, the Project Site would be serviced by the Roseville Electric Utility. This is consistent with the anticipated electrical source identified in the WRSP EIR. The WRSP EIR determined that existing electrical facilities were sufficient to support growth identified under the WRSP area and that no mitigation as it relates to electrical facilities was required. The size of the Proposed Project and electrical demand have not significantly changed since the WRSP EIR. Additionally, the Proposed Project would return energy to the grid through the installation of solar panels, which was not specifically considered in the WRSP EIR. Additionally, since the WRSP EIR, the REP has been constructed and is operational. This source of electricity was proposed at the time of the WRSP EIR and was not considered as an energy supply source at the time. Therefore, electrical facilities would not need to be expanded to support the

Proposed Project beyond those identified in the WRSP EIR. Existing overhead electrical lines span the Project Site. The East/West trending overhead lines would be relocated underground. The North/South trending overhead lines would remain as is.

The Proposed Project would not require use of natural gas and would not require relocation of existing facilities. Therefore, the Proposed Project would not result in new, expanded, or relocation of natural gas facilities. Similarly, the Proposed Project does not require installation or relocation of telecommunications facilities. No new impacts would occur compared to the WRSP EIR.

# **Question B**

Would the project: Have sufficient water supplies available to serve the project and reasonably foreseeable future development during normal, dry and multiple dry years?

**No New Impact**. Construction of the Proposed Project would require the use of water supplies for activities such as washing aggregates, dust suppression, and washing surfaces. However, these uses would be limited during the construction phase and quantities and, since the Proposed Project has not increased in size from what was proposed in the WRSP EIR, would not exceed water demands previously considered. Water supply services for operation of the Proposed Project would be required for restrooms, water fountains, and misting devices. Since the WRSP EIR, it has been determined that artificial turf will be used for the fields, further reducing water demand. Recycled water would be utilized for landscaping. The annual water demand for the Proposed Project is anticipated to be approximately 48,360,457 gallons per year.

The WRSP EIR determined that existing water supply would be sufficient in wet years, but that reduced groundwater pumping would be necessary during multiple dry years to avoid a significant impact to groundwater levels. Mitigation was included in the WRSP EIR (MM 4.11-2) to prevent significant impacts related to water supply in multiple dry years. The changes to the Proposed Project since the WRSP EIR would not result in an increased water supply demand compared to the Regional Sports Park originally evaluated in the WRSP EIR. Additionally, since the analysis presented in the WRSP EIR, the City has expanded recycled water infrastructure and delivery to reduce demands on potable water supplies compared to WRSP EIR recycled water amounts (City, 2022d). Correspondence with the City's Environmental Utilities – Engineering department has confirmed that adequate water supplies exist to serve the Proposed Project demands (Hanson, 2022). No new impacts would occur compared to the WRSP EIR.

# Question C

Would the project: Result in a determination by the wastewater treatment provider, which serves or may serve the project that it has adequate capacity to serve the project's projected demand in addition to the provider's existing commitments?

**No New Impact**. Wastewater services for the Proposed Project would be provided by the City and would be required to serve the four proposed restrooms. Wastewater would be processed at the Pleasant Grove WWTP, which is located directly to the east of the Project Site. The annual wastewater demand

for the Proposed Project is anticipated to be no more than the estimated water demand for the Proposed Project: 48,360,457 gallons per year. The changes to the Proposed Project since the WRSP EIR would not result in an increased wastewater treatment demand. Additionally, since the analysis presented in the FEIR, the capacity of the Pleasant Grove WWTP has been expanded. Correspondence with the City's Environmental Utilities – Engineering department has confirmed that existing wastewater facilities have capacity to serve the Proposed Project (Hanson, 2022). No new impacts would occur compared to the WRSP EIR.

# Question D

Would the project: Generate solid waste in excess of state or local standards, or in excess of the capacity of local infrastructure, or otherwise impair the attainment of solid waste reduction goals?

**No New Impact**. As discussed within the WRSP EIR, impacts to solid waste services would be significant and unavoidable. Construction demand for solid waste during build out of the WRSP area was determined to require expansion of the MRF and landfill capacity. However, at the time the WRSP EIR was drafted, it was unknown if these expansions would occur, and the impact was deemed significant and unavoidable, even with the inclusion of mitigation (MM 4.11-7, MM 4.11-8, MM 4.11-10, and MM 4.11-11). Currently, the Western Placer Waste Action Plan Draft EIR is under review and would increase capacity and recycling/diversion, amongst other actions (WPWMA, 2021). The Proposed Project is within the size of the Regional Sports Park originally analyzed within the WRSP EIR and would not produce construction or operational waste in excess of levels projected in the WRSP EIR. No new impacts would occur when compared to the WRSP EIR.

# Question E

Would the project: Comply with federal, state, and local management and reduction statutes and regulations related to solid waste?

**No New Impact**. The Proposed Project would comply with applicable federal, State, and local solid waste statutes and regulations. Specifically, the Proposed Project would be required to comply with the laws and regulations designed to divert waste from landfills, including, but not limited to, AB 939 and CALGreen. As the Proposed Project would comply with applicable regulations, no new impact would occur when compared to the WRSP EIR.

## **Cumulative Impacts**

**No New Impact**. Utilities would not need to be constructed, expanded, or relocated beyond those impacts already identified in the WRSP EIR. Utilities available to the Project Site are sufficient to serve the Proposed Project and would not exceed the demand previously evaluated in the WRSP EIR. The WRSP EIR provided mitigation for impacts to utilities and the Proposed Project would not increase impacts identified in the WRSP EIR. Therefore, there would be no new cumulative impacts.

## 3.20.4 MITIGATION MEASURES

The Proposed Project would not result in any new potentially significant impact related to utilities/service systems not already analyzed in the WRSP EIR. Therefore, no new mitigation measures would be necessary.

# 3.21 Wildfire

#### 3.21.1 ENVIRONMENTAL CHECKLIST

	WILDFIRE	New Significant Impact	Substantially More Severe Significant Impact	Less-Than- Significant Impact with Additional Mitigation	No New Impact
If located in or near state responsibility areas or lands classified as very high fire hazard severity zones, would the project:					
a)	Substantially impair an adopted emergency response plan or emergency evacuation plan?				$\boxtimes$
b)	Due to slope, prevailing winds, and other factors, exacerbate wildfire risks, and thereby expose project occupants to pollutant concentrations from a wildfire or the uncontrolled spread of a wildfire?				X
c)	Require the installation or maintenance of associated infrastructure (such as roads, fuel breaks, emergency water sources, power lines or other utilities) that may exacerbate fire risk or that may result in temporary or ongoing impacts to the environment?				
d)	Expose people or structures to significant risks, including downslope or downstream flooding or landslides, as a result of runoff, post-fire slope instability, or drainage changes?				×

# 3.21.2 **Setting**

#### **Regulatory Context**

#### State Responsibility Areas

State Responsibility Areas (SRA) are lands in California where the California Department of Forestry and Fire Protection (CAL FIRE) has legal and financial responsibility for wildfire protection and where CAL FIRE administers fire hazard classifications and building standard regulations. Local Responsibility Areas (LRA) include land in cities, cultivated agricultural lands, unincorporated non-flammable areas, and lands that do not meet the criteria for SRA of Federal Responsible Areas (State of California, 2022a). California

PRC§§ 4201 through 4204 and California Government Code 51175-89 direct CAL FIRE to map fire hazard zones within state SRAs and LRAs, respectively, based on relevant factors such as fuels, terrain, and weather. These zones, referred to as fire hazard severity zones (FHSZ), are based on the physical conditions that give a likelihood that an area will burn over a 30 to 50-year period without considering modifications such as fuel reduction efforts. The zones also relate to the requirements for building codes designed to reduce the ignition potential to buildings in the wildland-urban interface zones.

#### Multi Hazard Mitigation Plan

The Disaster Mitigation Act is federal legislation that encourage proactive pre-disaster planning. Accordingly, the City has developed and maintained a Multi Hazard Mitigation Plan in an effort to reduce future loss of life and property resulting from disasters. Wildfire was one of several potential hazards identified in the Multi Hazard Mitigation Plan. Wildfire risk is assessed in the Plan, as well as fire prevention programs and standards (City, 2016).

### **Environmental Setting**

At the time the WRSP EIR was written, wildfire analysis was not an impact under CEQA; therefore, wildfire impacts related to the WRSP were not analyzed. According to the City's Multi Hazard Mitigation Plan (City, 2016), the City does not include any designated wildland-urban interface areas. A significant portion of the area around the City is developed. State maps show that the City has a moderate fire threat. While the City rarely has critical fire weather conditions, a combination of dry grasslands, the topography in northeast Roseville, and hot temperatures with limited rainfall could result in a risk of wildfire on occasion. The most likely wildfire hazards in the City include grassland fires on undeveloped properties in the WRSP Area or west or north of Roseville, fires in northeast Roseville where significant slopes are adjacent to ravines and residential development, and fires in open space and preserve areas within the developed sections of Roseville. The Project Site is located within a relatively flat and currently undeveloped area within City limits. The Project Site is surrounded by residential development to the immediate west and the Pleasant Grove WWTP to the immediate east.

The Proposed Project is not located in a SRA, but is rather located in a LRA (State of California, 2022b). The Project Site is not located within a designated FHSZ. The closest land designated as a moderate/high FHSZ, is in the rural area east of Rocklin approximately 10 miles east of the Project Site.

# 3.21.3 DISCUSSION OF IMPACTS

## **Question A**

If located in or near state responsibility areas or lands classified as very high fire hazard severity zones, would the project: Substantially impair an adopted emergency response plan or emergency evacuation plan?

**No New Impact**. The Proposed Project is not located in a SRA or a very high FHSZ. Construction of the Proposed Project would occur within the Project Site boundaries and would not result in lane closures and thus would not affect emergency access or evacuation. Therefore, the Proposed Project would not

interfere with an adopted emergency response plan or emergency evacuation plan in place through the State, County, or City. No new impact would occur.

# Question **B**

If located in or near state responsibility areas or lands classified as very high fire hazard severity zones, would the project: Due to slope, prevailing winds, and other factors, exacerbate wildfire risks, and thereby expose project occupants to pollutant concentrations from a wildfire or the uncontrolled spread of a wildfire?

**No New Impact**. As mentioned above, the Proposed Project is not located in an SRA or a very high FHSZ. The Proposed Project does not involve unique slopes or other factors that would exacerbate wildfire risks. Therefore, wildfire risk would not be exacerbated and the potential to expose project occupants to pollutant concentrations from a wildfire or the uncontrolled spread of wildfire is less than significant. No new impact would occur.

# Question C

If located in or near state responsibility areas or lands classified as very high fire hazard severity zones, would the project: Require the installation or maintenance of associated infrastructure (such as roads, fuel breaks, emergency water sources, power lines or other utilities) that may exacerbate fire risk or that may result in temporary or ongoing impacts to the environment?

**No New Impact**. As mentioned above, the Proposed Project is not located in an SRA or a very high FHSZ. The Proposed Project would be constructed and located within the Project Site boundary. Overhead and underground utility lines exist in the vicinity of the Project Site. It is not anticipated that new electrical distribution lines, whether overhead or underground, would be necessary to serve the Proposed Project. Impacts would be less than significant. No new impact would occur.

# Question D

If located in or near state responsibility areas or lands classified as very high fire hazard severity zones, would the project: Expose people or structures to significant risks, including downslope or downstream flooding or landslides, as a result of runoff, post-fire slope instability, or drainage changes?

**No New Impact**. As mentioned above, the Proposed Project is not located in an SRA or a very high FHSZ. As described in **Section 3.8**, the Proposed Project is not located on an unstable geologic unit or soil and does not have a high risk of landslides or liquefaction. The Project Site is relatively flat and grading associated with the Proposed Project would not alter drainage patterns. Therefore, the Proposed Project would not expose people or structures to significant risks, including downslope or downstream flooding or landslides, as a result of runoff, post-fire slope instability, or drainage changes. No new impact would occur.

#### Cumulative Impacts

**No New Impact**. Operation of the Proposed Project and cumulative projects could result in a cumulative impact if these projects exacerbated wildfire risk. The Project Site and surrounding area is within City limits and not within a FHSZ. Furthermore, the City does not include any designated wildland-urban interface areas, which reduces the potential for uncontrolled wildfire. Therefore, the Proposed Project would not contribute to cumulative impacts related to wildfire and no new impact would occur compared to the WRSP EIR.

### 3.21.4 MITIGATION MEASURES

The Proposed Project would not result in any new potentially significant impact regarding wildfire not already analyzed in the WRSP EIR. Therefore, no new mitigation measures would be necessary.

# 3.22 MANDATORY FINDING OF SIGNIFICANCE

	MANDATORY FINDINGS OF SIGNIFICANCE	New Significant Impact	Substantially More Severe Significant Impact	Less-Than- Significant Impact with Additional Mitigation	No Impact
a)	Does the project have the potential to substantially degrade the quality of the environment, substantially reduce the habitat of a fish or wildlife species, cause a fish or wildlife population to drop below self- sustaining levels, threaten to eliminate a plant or animal community, substantially reduce the number or restrict the range of a rare or endangered plant or animal or eliminate important examples of the major periods of California history or prehistory?				
b)	Does the project have impacts that are individually limited, but cumulatively considerable? ("Cumulatively considerable" means that the incremental effects of a project are considerable when viewed in connection with the effects of past projects, the effects of other current projects, and the effects of probable future projects.)				
c)	Does the project have environmental effects which will cause substantial adverse effects on human beings, either directly or indirectly?				

## Question A

Does the project have the potential to substantially degrade the quality of the environment, substantially reduce the habitat of a fish or wildlife species, cause a fish or wildlife population to drop below self-sustaining levels, threaten to eliminate a plant or animal community, substantially reduce the number or restrict the range of a rare or endangered plant or animal or eliminate important examples of the major periods of California history or prehistory?

Less than Significant Impact with Additional Mitigation. As discussed in the previous sections, the Proposed Project could potentially have new significant environmental effects with respect to Air Quality, Biological Resources, Hazards and Hazardous Materials, Recreation, Transportation, and Tribal Cultural Resources. However, the impacts of the Proposed Project would be reduced to a less-than-significant level with the implementation of the mitigation measures identified in this IS.

## **Question B**

Does the project have impacts that are individually limited, but cumulatively considerable? ("Cumulatively considerable" means that the incremental effects of a project are considerable when viewed in connection with the effects of past projects, the effects of other current projects, and the effects of probable future projects.)

**Less than Significant Impact with Additional Mitigation**. Cumulative impacts for each resource area have been considered within the analysis of each resource area. When appropriate, mitigation measures have been provided to reduce all potential impacts to a less-than-significant level.

## **Question C**

Does the project have environmental effects which will cause substantial adverse effects on human beings, either directly or indirectly?

**Less than Significant Impact with Additional Mitigation**. The potential direct environmental effects of the Proposed Project have been considered within the discussion of each environmental resource area in the previous sections. When appropriate, mitigation measures have been provided to reduce all potential impacts to a less-than-significant level.

# 4 LIST OF PREPARERS

# **CITY OF ROSEVILLE – LEAD AGENCY**

Tara Gee, Park Planning & Development Superintendent Terri Shirhall, Environmental Coordinator

# **MONTROSE ENVIRONMENTAL SOLUTIONS – CONSULTANT**

- Project Manager: Kelly Boyle Technical Staff: Kathleen Sholty Kelli Raymond Jedidiah Dowell Jennifer Stucker Marcus Barrango
  - Charlane Gross, RPA

# SAXELBY ACOUSTICS - NOISE CONSULTANT

Luke Saxelby, Principal Consultant

# FEHR & PEERS – TRAFFIC ENGINEER

John Gard, P.E., ESP, Principal Greg Behrens, AICP - Associate, Sierra Region Office Leader

# **MUSCO SPORTS LIGHTING – LIGHT ENGINEER**

Bob Crookham, Sales Representative

# **5 REFERENCES**

- Bagera, Robert, 2022. Phone correspondence with the City and Robert Baqera of Roseville Police Department on June 20, 2022.
- California Air Resources Board (CARB), 2007. *Expanded List of Early Action Measures to Reduce Greenhouse Gas Emissions in California Recommended for Board Consideration*. Available online at: <u>http://www.arb.ca.gov/cc/ccea/meetings/ea\_final\_report.pdf</u>. Accessed June 2022.
- CARB, 2016. *Ambient Air Quality Standards.* Available online at: <u>https://ww3.arb.ca.gov/research/aaqs/aaqs2.pdf</u>. Accessed June 2021.
- CARB, 2017. Climate Change Scoping Plan Update, 2017. Available online at: <u>https://ww3.arb.ca.gov/cc/scopingplan/scoping\_plan\_2017.pdf</u>. Accessed June 2022.
- California Department of Forestry and Fire Protection (CAL FIRE), 2022. Fire and Resource Assessment Program Viewer. Available online at: <u>https://egis.fire.ca.gov/FHSZ/</u>. Accessed April 13, 2022.
- California Department of Transportation (Caltrans), 2010a. Smart Mobility 2010: A Call to Action for the New Decade. Available: <u>https://dot.ca.gov/programs/transportation-planning/office-of-smart-mobility-climate-change/smart-mobility-active-transportation/smart-mobility-framework</u>. Accessed June 2022.
- Caltrans, 2010b. Complete Streets Implementation Action Plan. Implementation of Deputy Directive 64-R1: Complete Streets – Integrating the Transportation System. Available: <u>https://www.cailg.org/sites/main/files/file-attachments/completestreets\_ip03-10-10.pdf?1443564712</u>. Accessed June 2022.

Caltrans, 2013a. California Department of Transportation, Technical Noise Supplement to the Traffic Noise Analysis Protocol, p. 2-20. Available online at: chromeextension://efaidnbmnnibpcajpcglclefindmkaj/viewer.html?pdfurl=https%3A%2F%2Fdot.ca.gov %2F-%2Fmedia%2Fdot-media%2Fprograms%2Fenvironmentalanalysis%2Fdocuments%2Fenv%2Ftens-sep2013a11y.pdf&clen=10864324&chunk=true&pdffilename=tens-sep2013-a11y.pdf. Accessed April 14, 2022.

- Caltrans, 2013b. California Department of Transportation, Transportation and Construction Vibration Guidance Manual, p.37. Available online at: https://www.cityofdavis.org/home/showdocument?id=4521. Accessed October 2020.
- Caltrans, 2016. California's Transportation Plan 2040. Sacramento, CA. Available: <u>https://dot.ca.gov/-/media/dot-media/programs/transportation-planning/documents/f0004899\_ctp2040\_a11y.pdf</u>. Accessed June 2022.
- Caltrans, 2019a. Strategic Management Plan 2015-2020 2019 Update. Available: <u>https://dot.ca.gov/-/media/dot-media/programs/risk-strategic-management/documents/2019-csm-plan-update-a11y.pdf</u>.

- Caltrans, 2019b. California State Scenic Highway System Map. Available online at: <u>https://caltrans.maps.arcgis.com/apps/webappviewer/index.html?id=465dfd3d807c46cc8e805711</u> <u>6f1aacaa</u>. Accessed May 4, 2022.
- Caltrans, 2020a. VMT-Focused Transportation Impact Study Guide. Adopted May 20, 2020.
- Caltrans, 2020b. Interim Land Development and Intergovernmental Review Safety Review Practitioners Guidance.
- California Department of Water Resources (CDWR), 2019. Groundwater Basin Boundary Assessment Tool. Available online at: <u>https://gis.water.ca.gov/app/bbat/</u>. Accessed May 3, 2022.
- City of Roseville (City), 2016. 2016 Multi-Hazard Mitigation Plan. September 2016. Prepared by Tetra Tech. Available online at: <u>https://www.roseville.ca.us/government/departments/fire\_department/emergency\_preparedness/</u> multi\_hazard\_mitigation\_plan. Accessed June 2022.
- City, 2018. City of Roseville GIS Data Portal. Stormwater Watershed. Available online at: <u>https://data-roseville.opendata.arcgis.com/datasets/d5e2bfb91bf942b18f0c041e8239b7d4\_29/explore?locatio\_n=38.781143%2C-121.365143%2C15.25</u>. Accessed May 27, 2022.
- City, 2020a. City of Roseville General Plan 2035. August 2020. Chapter 6 Parks and recreation. Available online at: <u>https://www.roseville.ca.us/government/departments/development\_services/planning/general\_plan\_development\_guidelines.</u> Accessed May 2, 2022.
- City, 2020b. City of Roseville Design and Construction Standards. Effective January 2020. Available online at:

https://www.roseville.ca.us/government/departments/development\_services/engineering\_land\_de velopment/construction\_management\_inspection/design\_construction\_standards. Accessed May 4, 2022.

- City, 2021. Environmental Utilities 2021 Water Quality Report. Available online at: <u>https://cdn5-hosted.civiclive.com/UserFiles/Servers/Server\_7964838/File/Government/Departments/Environmental%20Utilities/At%20your%20service/Water%20supply/Water%20quality%20reports/EU\_Water rQualityReport\_2022.pdf. Accessed June 2022.</u>
- City, 2022b. Fire Station Locations. Available online at: <u>https://www.roseville.ca.us/government/departments/fire\_department/fire\_station\_locations</u>. Accessed May 26, 2022.
- City, 2022c. Recycled Water Program Overview. Available online at: <u>https://www.roseville.ca.us/government/departments/environmental\_utilities/at\_your\_service/recy</u> <u>cled\_water/program\_overview</u>. Accessed June 2022.
- City, 2022d. Pleasant Grove Wastewater Expansion. Available online at: <u>https://www.roseville.ca.us/government/departments/environmental\_utilities/utility\_infrastructure\_and\_projects/capital\_improvements\_\_rehabilitation\_projects/pleasant\_grove\_wastewater\_expansion. Accessed June 2022.</u>
- Department of Conservation (DOC), 2002. Department of Conservation, California Geological Survey, Note 36: California Geomorphic Provinces. Available online at:

https://www.conservation.ca.gov/cgs/Documents/Publications/CGS-Notes/CGS-Note-36.pdf. Accessed April 12, 2022.

- DOC, 2015a. Department of Conservation, Geologic Map of California. Available Online at: <u>https://maps.conservation.ca.gov/cgs/gmc/</u>. Accessed April 12, 2022.
- DOC, 2015b. Department of Conservation, Landslide Inventory. Available online at: <u>https://maps.conservation.ca.gov/cgs/lsi/</u>. Accessed April 12, 2022.
- DOC, 2015c. Department of Conservation, Fault Activity Map of California. Available online at: <u>https://maps.conservation.ca.gov/cgs/fam/</u>. Accessed April 13, 2022.
- DOC, 2017. Department of Conservation, State of California Williamson Act Contract Land Map. Available online at: chrome-

extension://efaidnbmnnnibpcajpcglclefindmkaj/viewer.html?pdfurl=https%3A%2F%2Fplanning.lac ity.org%2Feir%2FHollywoodCenter%2FDeir%2FELDP%2F(E)%2520Initial%2520Study%2FInitial %2520Study%2FAttachment%2520B%2520References%2FCalifornia%2520Department%2520o f%2520Conservation%2520Williamson%2520Map%25202016.pdf&clen=12747518&chunk=true. Accessed April 13, 2022.

- DOC, 2018. Department of Conservation, California Important Farmland Finder. Available online at: <u>https://maps.conservation.ca.gov/DLRP/CIFF/</u>. Accessed April 7, 2022.
- DOC, 2019. State Mining and Geology Board Guidelines. Guidelines for Classification and Designation of Mineral Lands. Available online at: <u>https://www.conservation.ca.gov/smgb/Guidelines</u>. Accessed May 3, 2022.
- DOC, 2021a. Department of Conservation, Alquist Priolo Fault Zones Map. Available online at: <u>https://maps.conservation.ca.gov/cgs/EQZApp/app/</u>. Accessed April 13, 2022.
- DOC, 2021b. Solano County Tsunami Inundation. Available online at: <u>https://www.conservation.ca.gov/cgs/tsunami/maps/solano</u>. Accessed May 3, 2022.
- Department of Toxic Substances Control (DTSC), 2022. Department of Toxic Substance Control, EnviroStor, Hazardous Site Map. Available online at: <u>https://www.envirostor.dtsc.ca.gov/public/map/?myaddress=2500+Westbrook+Blvd</u>. Accessed April 13, 2022.
- Fairfax County Park Authority, 2019. Athletic Field Lighting Systems. Performance Outline Specifications. Available online at: <u>https://www.fairfaxcounty.gov/parks/sites/parks/files/assets/documents/plandev/athletic\_field\_light</u> ing\_pos.pdf. Accessed June 6, 2022.
- Federal Emergency Management Agency (FEMA, 2021). FEMA Flood Map Service Center. Available online at: <u>https://msc.fema.gov/portal/search?AddressQuery=vacaville#searchresultsanchor</u>. Accessed May 3, 2022.
- GeoTracker, 2022. State Water Resources Control Board GeoTracker. Available online at: <u>https://geotracker.waterboards.ca.gov/</u>. Accessed June 2022.
- Hanson, 2022. Email correspondence between Terri Shirhall (City of Roseville Environmental Coordinator) and George Hanson (City of Roseville Principal Engineer). May 17, 2022.

- Hoover, Mildred Brooke, Hero Eugene Rensch, Ethel Grace Rensch, and William N. Abeloe, 2002. Historic Spots in California, Fifth Edition. Revised by Douglas E. Kyle. Stanford University Press, Stanford.
- Institution of Lighting Professionals (ILP), 2011. Guidance Notes for the Reduction of Obtrusive Light. Available online at: <u>https://www.york.gov.uk/downloads/file/1808/guidance-notes-for-the-reduction-of-obtrusive-light</u>. Accessed June 6, 2022.
- Intergovernmental Panel on Climate Change (IPCC), 2014. IPCC Fifth Assessment Report, 2013. Synthesis Report Summary for Policymakers. Available online at: <u>https://www.ipcc.ch/site/assets/uploads/2018/02/AR5\_SYR\_FINAL\_SPM.pdf</u>. Accessed June 2022.
- Levy, Richard, 1978. Eastern Miwok. In *Handbook of North American Indians*, Volume 8, pp. 398-413. W.C. Sturtevant, general editor. Smithsonian Institute, Washington, D.C.
- Natural Resources Conservation Service (NRCS), 2022. Custom Soil Resource Report. Accessed May 2022.
- PAR Environmental Services, 2001. Cultural Resources investigation of the Westpark/Fiddyment Ranch and Liveoak Enterprises/Signature Property Development Project, Placer County, California. Report prepared for Signature Properties.
- PG&E, 2022. Explore our natural gas transmission pipeline map. Available online at: <u>https://www.pge.com/en\_US/safety/how-the-system-works/natural-gas-system-overview/gas-transmission-pipeline/gas-transmission-pipelines.page</u>. Accessed June 2022.
- PCAPCD, 2021. Placer County Air Pollution Control District Policy Review of Land Use Projects Under CEQA. August 2021. Available online at: <u>https://www.placerair.org/DocumentCenter/View/55349/Final-CEQA-Review-Policy-</u> Amendment 8-12-2021?bidld=. Accessed June 2022.
- Roseville Area Chamber of Commerce, n.d. Utilities. Available online at: <u>https://rosevillechamber.com/living-here/relocation-info/utilities/</u>. Accessed June 2022.
- Roseville Electric Utility, 2019. Generating a Path to the Future 2019 Annual Report. Available online at: <u>https://cdn5-</u> <u>hosted.civiclive.com/UserFiles/Servers/Server\_7964838/File/Government/Departments/Roseville</u> %20Electric%20Utility/Annual%20Report/Electric AnnualReport 2019 WEB.pdf. Accessed June
- 2022. State of California, 2022a. Board of Forestry and Fire Protection. Available online at: <u>https://bof.fire.ca.gov/projects-and-programs/state-responsibility-area-viewer/</u>. Accessed March 2,
- 2022. State of California, 2022b. Office of the State Fire Marshall. Fire Hazard Severity Zones Maps. Available online at: <u>https://osfm.fire.ca.gov/divisions/community-wildfire-preparedness-and-</u> <u>mitigation/wildland-hazards-building-codes/fire-hazard-severity-zones-maps/</u>. Accessed March 2, 2022.
- U.S. Census Bureau (UC Census), 2021. QuickFacts: Roseville, California. Available online at: https://www.census.gov/quickfacts/fact/table/US/PST045221. Accessed May 26, 2022.

- U.S. Geological Survey (USGS), 2018. U.S. Geological Survey, Long-Term National Seismic Hazard Map. Available online at: <u>https://www.usgs.gov/media/images/2018-long-term-national-seismic-hazard-map</u>. Accessed October 12, 2020.
- USGS, 2020. Mineral Resources Data System. Available online at: <u>https://mrdata.usgs.gov/general/map-us.html</u>. Accessed May 3, 2022.
- U.S. Environmental Protection Agency (USEPA), 2007. Proposed Early Actions to Mitigation Climate change in California. April 20, 2007. Produced by the California Environmental Protection Agency and the Air Resources Board.
- West Placer Waste Management Authority (WPWMA), 2021. Waste Action Plan Draft Environmental Impact Report. Available online at: <u>https://renewableplacer.com/eir/</u>. Accessed June 2022.
- Wilson, Norman L., and Arlean H. Towne, 1978. Nisenan. In *Handbook of North American Indians* Volume 8, pp. 387-397. W.C. Sturtevant, general editor. Smithsonian Institute, Washington, D.C.